## MSHCP Amendment: Recreation Focus Group Development Areas and the Reserve System

# Kimberley Goodwin February 13, 2025





desert conservation









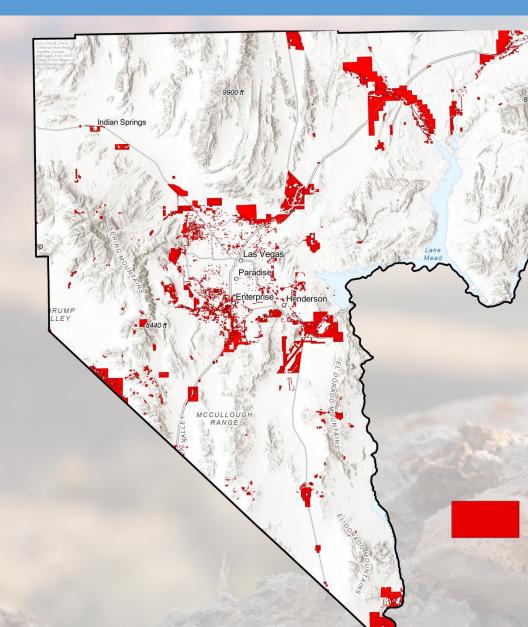






# **Land Available for Development**





Current Lands Potentially Available for Development: 237,000 acres

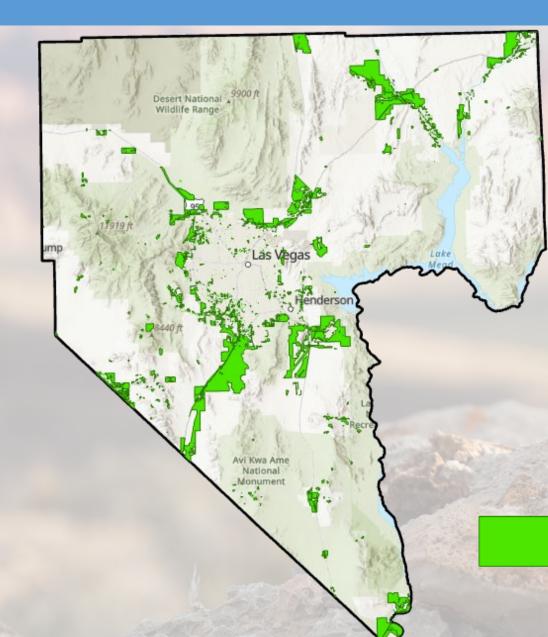
Consists of:

- Undeveloped private property
- Undeveloped BLM land within existing disposal boundaries

Land Potentially Available for Development

### **Potential Development Areas**





MSHCP Amendment Impact Area: 274,523 acres

#### Consists of:

- Undeveloped private property
- Undeveloped BLM land within modified disposal boundaries
- Southern Nevada Supplemental Airport surrounding lands

MSHCP Amendment Impact Area

# **UNAVOIDABLE TAKE**

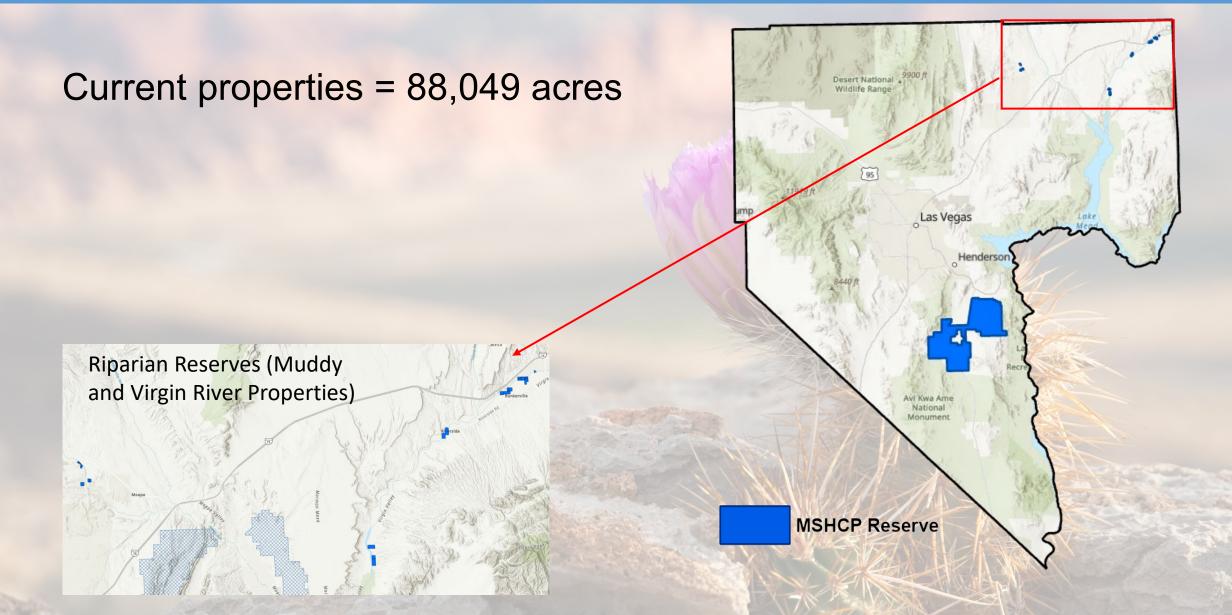


#### **Measures to Mitigate Unavoidable Take**

- Must be based on biological needs of Covered Species
- Designed to offset impacts of take resulting from Covered Activities
- Examples of HCP mitigation measures:
  - Restoration of degraded habitats
  - Land preservation (purchase, conservation easements)
  - Habitat enhancement (increase specific function of habitat)
  - Creation of new habitat or new populations
  - Threat reduction (non-native species management, fire management)
  - Translocation of impacted individuals
  - Repatriation of species to formerly occupied habitat

# **RESERVE SYSTEM**



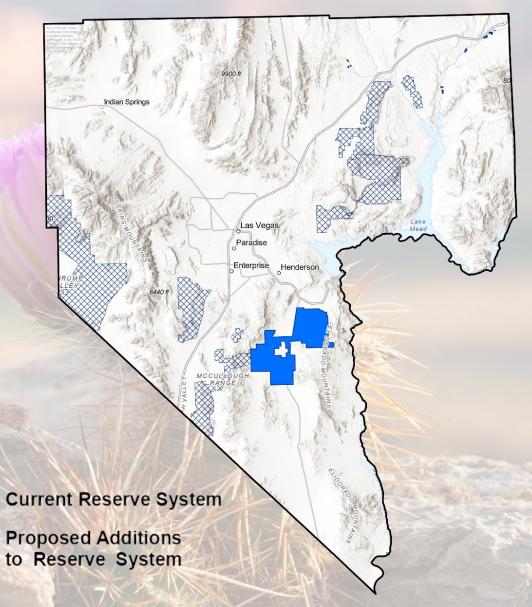


# **PROPOSED RESERVE SYSTEM**





#### Proposed Additions = 358,964 acres



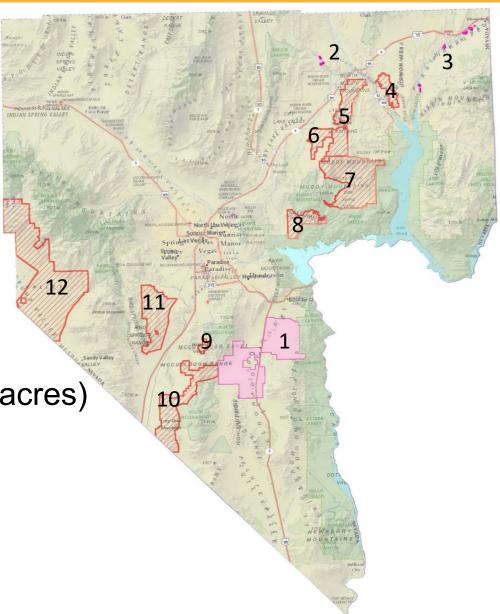
# **PROPOSED RESERVE SYSTEM**





- 1. BCCE (87,628 acres)
- 2. Muddy River Reserve Unit (116 acres)
- 3. Virgin River Reserve Unit (665 acres)
- 4. Mesa Milkvetch (8,417 acres)
- 5. Muddy Mountains (33,430 acres)
- 6. California Wash (10,120)
- 7. Bitter Springs (61,813 acres)
- 8. Gale Hills (16,355 acres)
- 9. Jean Lake (2,645 acres)
- 10. Desert Tortoise Protective Corridor (45,881 acres)
- 11. Bird Springs Valley (39,327 acres)
- 12. Stump Springs (140,976 acres)

Total Reserve System = 447,013 acres



## **RESERVE SYSTEM ESTABLISHMENT**



Broad management direction is described in proposed federal legislation *Alternative: negotiate with BLM to incorporate management direction within the state-wide RMP* 

- SMAs shall be managed in a manner that conserves, protects, and enhances the purposes for which the SMA is established, and to ensure protection of species covered by the MSHCP.
- Uses:
  - Use of motorized vehicles is only permitted on designated routes
  - No new permanent or temporary roads may be constructed
- Withdrawal:
  - All forms of entry, appropriation, and disposal under public lands laws
  - Location, entry, and patent under mining laws
  - Operation of mineral leasing, mineral materials, and geothermal leasing laws

### **RESERVE SYSTEM MANAGEMENT**



- Fencing highways, freeways, and primary county roads;
- Removing, restoring, or rehabilitating closed roads;
- Cleaning illegal dump sites;
- Removing or controlling invasive or exotic plant infestations;
- Improving habitat connectivity by increasing the size of existing culverts, increasing the number of culverts, or constructing alternative means of crossings;
- Additional law enforcement patrols;
- Restoration of habitat and corridors;
- Creating artificial nests or burrow sites;
- Developing water resources for wildlife;

### **RESERVE SYSTEM MANAGEMENT**



- Fencing designated areas to protect plant Covered Species; and
- Increasing education outreach (e.g. handouts, kiosks, signs, community events).
- Weed Management Plan
- Fire Management Plan

#### **RESERVE SYSTEM ESTABLISHMENT**





Programmatic Cooperative Agreement between County and BLM with FWS oversight:

- Describe specific management and funding responsibilities within the SMAs
- Ensures durability of mitigation actions carried out on cooperatively managed lands





Multiple NEPA Analysis Required to Initiate and Implement the Plan:

- MSHCP EIS
- Resource Management Plan Update
- Cooperative Agreements and Management Plans for 9 Special Management Areas
- Travel and Transportation Planning for 9 Special Management Areas