

MOAPA VALLEY TRAILS STUDY

FINAL REPORT - APPENDICES DECEMBER, 2009





TABLE OF CONTENTS

Appendix A - Background Documents	5
Appendix B - Stakeholder Interviews	
Appendix C - Trail Alignment Evaluation Summary	
Appendix D - User Needs Survey	49
Appendix E - Management and Maintenance Strategies	59
Appendix F - Permitting	
Appendix G - Environmental and Cultural Resources Assessment	



Background Documents

Moapa Valley Strategic Planning Committee, Trails Sub-Committee Trail Survey, Spring 2005

- The Trails sub-committee has actively worked to put together a trail network since 2001. They have held public meetings and administered a survey to determine trail alignments within Moapa Valley. In addition to the Trail Survey recapped below, a special meeting for equestrian users was held on April 11, 2004 to discover where equestrians were riding and where they would like to see trails. The following routes and destinations were listed in the meeting minutes:
 - Moapa Valley Rider property, south of Overton, to the new trail head site at Overton Wash.
- Tokyo Falls Wash area, behind old Skaggs farm off Cottonwood
- From the cement plant road, north
- Bryner Road west, up wash to the Buffington Pockets (part of the Logandale Trail system) and Grey Ridge areas. Buffington Pockets marks the southern portion of the Logandale Trail system and is about 17 miles southwest of Overton. Grey Ridge rises above Magnasite in south Overton.
- West on Old Huntsman Trail, then south along mesa back to Power Line Rd.

A trail survey was conducted in spring 2005 to assess support for trails planning efforts by the Trails sub-committee. 134 total surveys were returned to the committee. Trail alignments, trail types and access points were addressed in the survey with five response choices for each question, along with a comment section. The choices were: Strongly Agree, Agree, No Opinion, Disagree, and Strongly Disagree.

The "Agree" and "Strongly Agree" responses resulted in the highest support for the questioned posed. Those response results are summarized in the **Table 1**.

Table 1. Moapa Valley Strategic Planning Committee Trail Survey, Spring 2005

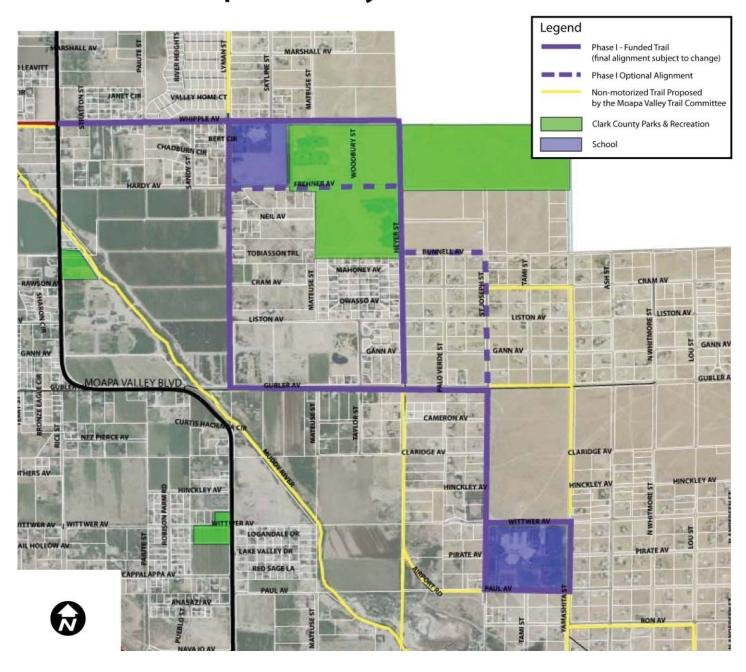
Trail alignments/areas	Agree and Strongly Agree combined %		
Non-motorized trail along the Muddy river (extending to Lake Mead)	73%		
Perimeter trail around the valley	69%		
Trail along the railroad track	55%		
Multi-use recreation area, north of Bowman reservoir	65%		
Trail types			
Horse riders need separate/designated equestrian trails rather than use a multi-purpose trail	54%		
Access	Agree and Strongly Agree combined %		
Access to BLM on the east and west sides of the valley, where existing trails are located and to historical access areas/ destinations.	88%		
Future developments should be required to tie into the Valley's non-motorized trail system	66%		
Two OHV (ATV) cross-valley access points, one in Overton and one in Logandale, to access services and reach the outer north and south bound trails	74%		
Trails within residential areas (1 acre or less zoning) should be limited to non-motorized use (except for designated, motorized access streets)	68%		

Moapa Valley Community Profile and Vision Plan, 2004-5

This strategic plan was developed to guide future development in the Moapa Valley. The goals and strategies, particularly the ones pertaining to trail development, are relevant to the Moapa Valley trail study project.

- Moapa Valley will only encourage new small-scale developments that are interspersed with plenty of open land and recreational areas, transitioning to open farmland and blending into the surrounding rural environment.
- Moapa Valley will capitalize on the economic assets of the area's natural beauty and historic resources, including trails.
- Moapa Valley will explore commercial development that incorporates trails and historical sites along the Muddy River Flood Control channel.
- Moapa Valley will develop a greenway plan identifying priority trails, connections, opportunities and constraints.

Moapa Valley Trail - Phase I



Moapa Valley Master Plan of Parks and Recreation, 20 Year Plan, May 2007

This plan was created to evaluate the current and long –term park and recreational needs of the community. Data from a formal telephone survey, and informal community surveys was collected to assist with plan preparation. Relevant trail policies, goals and objectives from this plan are outlined below:

Goals and Objectives

- To identify and recommend recreational facilities and programs that will meet the needs of the valley's residents' leisure time and activities
- To tie together the existing communities of Logandale and Overton, and new residential development with well planned and well located park sites, recreation amenities and a trail system
- To integrate planning for parks with planning for open space, conservation, multi-purpose trails and flood control

The Parks and Recreation Master Plan sets a standard of 2.25 acres of non-programmable park land (open space, trails, and picnic areas) per 1,000 residents. This standard translates into 8.0 miles of trails based on the 2005 population figures.

Development impacts

According to the Park and Recreation Master Plan, twelve proposed developments (20 acres or more) have submitted applications to Clark County. **See Figure 1** Of these twelve applications, six have been approved or under construction, and would add 545 residential units to Moapa Valley. The other six, totaling 2,239 residential units, are in various stages of the approval process, with four of the applications having the status of "unclear." See the "Approved and Proposed New Development" Map on the following page for locations of proposed or approved developments as of June 2006.

Opportunities

The plan indicates a major development project around the existing Grant M. Bowler Park in Logandale. This new development would require 12.4 acres of programmable park and 4.6 acres of non-programmable park land. The plan states "A new park of that size could be located away from Moapa Valley Boulevard and adjacent to the Muddy River for eventual connection to the trails system."

Additionally, the plan indicates that a Muddy River trail system "would enable residents to access park and recreation facilities without having to rely upon

Moapa Valley Boulevard".

Potential, future parks sites identified are:

- The University of Nevada Cooperative Extension lands
- The Moapa Valley High School Ag Farm
- Three parcels at Moapa Valley Boulevard and Ramos Ranch Rd.

Community objectives identified by the Moapa Valley Strategic Planning Committee, Trails sub-committee are to:

- Link schools together
- Link schools and parks
- Connect Overton and Logandale
- Connect Moapa to Logandale

Moapa Valley Master Plan Advisory Subcommittee indicated that the goal for the Moapa Valley Trail Plan should be to:

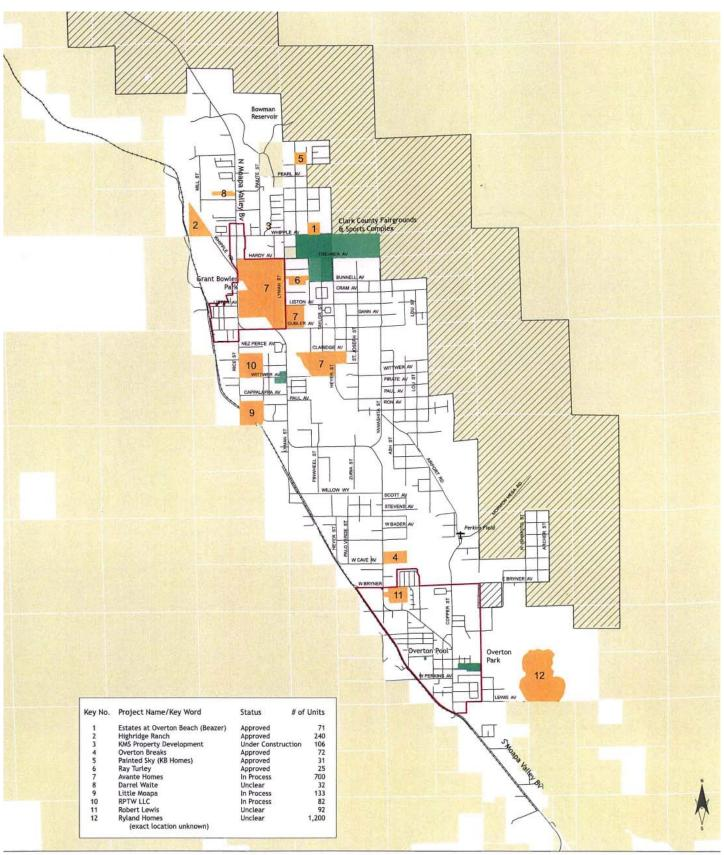
- Establish an alternative commute route between the Bowman Reservoir and the Overton Arm of Lake Mead
- A multi-use (but non-equestrian trail) and a separate equestrian trail is wanted to offer all residents a safe, bi-directional, 12-mile trail between the two locations mentioned above.
- A trail along the Muddy River is indicated as a possible alignment to accomplish the connection above. An opportunity to incorporate the trail into a Clark County Regional Flood Control project to improve drainage along a portion of the Muddy is an opportunity.
- Cross town (east/west) connections to public land is desired.
- A trail around the perimeter of the Bowman Reservoir is also desired. Bowman is seen as a highly-valued community asset.

The off-street trail linking Bowler Elementary School and Moapa Valley High School has already been funded through SNPLMA. This trail also has an OHV component and a trail head at the terminus of Whipple Avenue.

Survey

The telephone survey conducted indicated that 42.7% of respondents would use hiking and walking trails more often if Moapa Valley improved walking/hiking facilities or had access to facilities. This was the highest response category of the fifteen options listed.

Figure 1



April 15 200

Northeast Clark County Land Use Plan, September 6, 2006

The Northeast Clark County Land Use Plan was adopted by the Clark County Board of County Commissioners on September 6, 2006 to guide the long-term development of the communities in Northeast Clark County. This document has specific goals and policies for trails in Moapa Valley.

Policy 28.1

Encourage the integration of funding and goals to build multi-purpose projects that fully use land set aside for public purpose; specific funds from flood control, transportation, recreation, and other agencies should be focused on multiple objective projects.

Policy 28.4

Encourage development to provide access to existing and planned trail facilities.

Policy 28.5

Discourage vacating streets that abut or connect with trail/open space.

Policy 29.5

Promote the use of alternative modes of transportation to the automobile including: walking, and bicycling through appropriate site and building design to improve air quality.

Policy 32.4

In the Logandale and Overton Town Centers, require mixed-use projects to have enhanced pedestrian realms along State Route 169 (Moapa Valley Boulevard).

Policy 32.6

In order to preserve open space, new developments along the Muddy River Flood Control Channel shall incorporate trails that meet the standards in the Department of Air Quality and Environmental Management Development Standards for Off Street Trails.

Policy 32.7

Encourage the development of a designated horse trail system.

<u>Clark County Comprehensive Plan, Volume 1, Trails</u> Element

Trail Standards

RC 2-1.0 Trail will be developed based on the following standards and guidelines:

 Regional trails typically connect different areas together and are best located in natural settings away from conflicting automotive traffic.

- Community and Neighborhood trails generally link to Regional trails and local points of interest.
- Trails should be located on public lands, in public rights-of-way, or within dedicated easements.
- Trails located on private land shall be built by the developer. Routine cleaning and maintenance is the responsibility of the developer, land owner or HOA. Clark County would typically be granted a public access easement for performing heavy maintenance and to assume liability for public users of the trail
- Trail operation, maintenance and security are provided by Clark County Department of Parks and Community Services.
- Flood control maintenance roads used as trails will be maintained through a cost sharing partnership between Clark County Regional Flood Control District (CCRFCDD) and Clark County.

Policies

General

RC 2-01.1 Off-street trails should be located along natural washes, flood control facilities, highways, beltways, and public utility corridors. Also see policy CV 2-4.0

RC 2-01.2 Off-street trails should be separated, to the greatest extent possible, from streets and motor vehicle travel.

RC 2-01.3 On-Street Facilities are typically to be located within street rights-of-way, where additional dedication may be required.

RC 2-01.4 Construct off-street trails on land owned or dedicated to the County and on Federal lands, where possible.

Planning

RC 2-02.1 Work with local residents during project planning to provide public information/input.

RC 2-02.3 Develop Community Trail Plans for rural towns and areas within Clark County.

Implementation

RC 2-03.2 The Regional Transportation Commission of Southern Nevada is responsible for implementing the long-term development/improvement of alternative transportation facilities included in the Bicycle/Pedestrian Element of the Regional

Transportation Plan

RC 2-03.3 Clark County Development Services is responsible for implementing typical on-street pedestrian facilities (sidewalks/detached sidewalks) through project review and conditioning.

RC 2-03.4 Clark County Department of Comprehensive Planning, is responsible for implementing the off-street trail plans identified in this Comprehensive Plan Element.

Connectivity

RC 2-04.0 Provide inter connectivity to trails in other municipalities and federal lands where appropriate.

Security

RC 2-05.1 Design trails to optimize security features.

Equestrian

RC 2-07.1 Locate equestrian trails primarily in Rural Neighborhood Preservation areas.

RC 2-07.2 Develop appropriate linkages between equestrian trails in RNP Areas.

RC 2-07.3 Develop linkages between equestrian trails and appropriate federal lands where trails have been designated for equestrian use and the equestrian trails are located within reasonable travel distance from federal lands.

RC 2-07.4 Encourage development of equestrian trails on streets built to rural standards and discourage development of equestrian trails on section or half-section line streets. County trails which would connect to trails in adjacent jurisdictions that are substantially complete or identified as priority trails, should be completed as practicable.

RC 2-07.6 When necessary, install stabilizing materials within equestrian trails to provide dust control and stabilize the surfaces adjacent to improved roadways.

Off Highway Vehicles (OHV)

RC 2-08.1: Do not construct OHV trails in air quality non-attainment areas (except within the Nellis Dunes Recreation Area.)

RC 2-08.2: Encourage OHV use on roads and trails located on federal lands outside the Las Vegas Valley.

RC 208.3: Work with communities to plan and construct OHV trails where appropriate.

Trailheads

RC 209.1: Locate trailheads within or adjacent to parks or other recreation facilities to allow shared use of these facilities, commercial developments, transportation nodes, or residential areas, and adjacent to federal lands.

RC 209.2: Where possible, install major trailheads every three to five miles along local trail systems.

Operations and Maintenance

RC 210.1: Work with the Board of County Commissioners, the RTC and other sources to obtain funding for the operation and maintenance of trails and trail systems in Clark County.

RC 210.2: Develop an Adopt-a-Trail segment program for Clark County trails.

Trail Development

RC 211.1: The Off Street Development Standards supplement the American Association of State Highway and Transportation Officials (AASHTO) standards, Americans with Disabilities Act (ADA), Clean Air Act (CAA) and other national standards applicable to trail development in Clark County.

<u>Clark County Title 30, Unified Development Code,</u> 30.52.035 Trail Requirements

Trail dedication per adopted trail plans may be required in conjunction with any land use application or tentative map. Any modification to trail width requirements will only be granted if an alternative design or site is acceptable and approved by the Department of Air Quality and Environmental Management. (Ord. 3524 § 3, 2007)

<u>Clark County Development Standards for Off-Street Trails, October 18, 2005</u>

Multi-Use Non-Equestrian (walking, bicycling, jogging, running, wheelchairs, skate boards, in line skates, skates)

- Regional paved bi-directional
- 10 feet minimum (12 feet preferred asphalt or concrete)
- 12 feet min. if flood control access roads are utilized
- Where flood control access roads are utilized Regional Flood Control District standards must also be met

Community/Neighborhood

- 10 feet minimum (12 feet preferred asphalt or concrete)
- 12 feet min. if flood control access roads are utilized

- Some applications may permit adjacent pedestrian and equestrian trails
- Where flood control access roads are utilized Regional Flood Control District standards must also be met

Equestrian

- Regional, Community or Neighborhood

 Improved/semi-improved bi-directional equestrian trails
- 5 feet min. (single tread) trail made of acceptable aggregate or gravel or suitable soil
- Where flood control roads are utilized Regional Flood Control District standards must also be met

OHV

- OHV use should be encouraged on existing designated roads and trails typically located on public lands that are administered by federal agencies
- OHV trails are primarily located in rural areas, but connections may pass near rural towns with appropriate separation from development and pedestrian and equestrian trails.

Minimum Road Design Standards for Non-Urban Roadways, January 2001

The Non-Urban Roadway Standards provide a regulatory framework for road improvements in the non-urban areas of Clark County that are to be dedicated for public use and acceptance for maintenance by the County. These standards apply to roads developed in Moapa Valley. With regards to trail development in the public right-of-way, the Non-Urban Roadway Standards offers two details: A typical bikeway (5 feet) and pedestrian walkway (4 feet) adjacent to the roadway (see **Figure 2**); An optional shoulder treatment that allows a 8 foot equestrian trail on one side of the road, with a 4 foot bike path and a 4 foot walkway on the other side. (see **Figure 3**).

<u>Clark County Transportation Element, December 3, 2008</u>

The Transportation Element provides descriptive maps and text identifying major roadways, rights-of-ways and locations and widths, along with overall the transportation goals and policies for the county. Within the Element, maps of the planned streets in the county are color-coded to portray general street categories and the range of right-of-way widths. The map showing planned streets in Moapa Valley is shown in **Figure 4**.

Figure 2

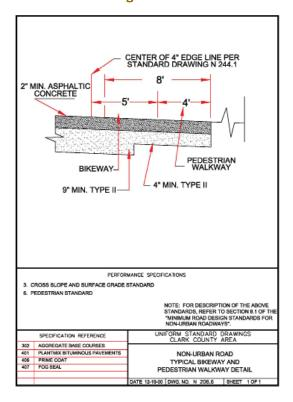
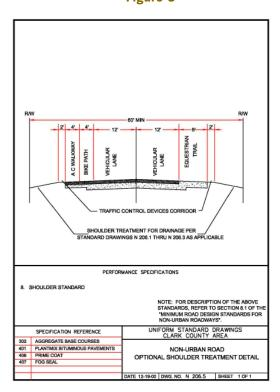



Figure 3



Transportation Element Logandale/Overton Map 9

Clark County, Nevada



—— Local Streets (R-O-W Varies)

Map Created On: February 23, 2009

This information is for display purposes only. No liability is assumed as to the accuracy of the data delineated hereon.





<u>Clark County Multiple Species Habitat Conservation</u> Plan, September 2000

Most of Moapa Valley falls within the Clark County Multi-Species Habitat Conservation Program's Unmanaged Area. The MSHCP divides areas in Clark County into four primary conservation management categories:

- Unmanaged Areas (UMAs)
- Multiple Use Managed Areas (MUMAs)
- Less Intensively Managed Areas (LIMAs)
- Intensively Managed Areas (IMAs)

The BLM land immediately surrounding Moapa Valley on the north, south and east are Multiple Use Managed Areas. While a section of the southern portion of Overton abuts an Intensively Managed Area.

Southern Nevada Regional Transportation Plan 2009-2030, Bicycle and Pedestrian Element (BPE), October 2008

The Southern Nevada Regional Transportation Commission is the Metropolitan Planning Organization for all of Clark County, Nevada. The purpose of the BPE of the Regional Transportation Plan is succinctly defined in their Vision statement as follows: The RTC has developed street standards for all street classes to help pedestrians and cyclists access transit. The RTC continues to work with local jurisdictions to create access points in existing sub division walls that allow pedestrians and cyclists to reach transit and other regional destinations more directly and easily. In addition, the RTC is focusing on design elements to improve safety and access. Some of these design areas are:

- lateral separation and adequate sidewalk widths
- Improve intersection and corner crossings to reduce vehicle conflicts
- Commence a study on how to improve access across or through driveways and medians
- Encourage walking and biking while improving safety, access and accommodation
- Addressing wide travel lanes as they relate to pedestrian and cycling safety and perception of safety.

The RTC monitors and approves the spending of Question 10 funds. Question-10 Transportation Funding Initiative was a 2002 ballot measure and provided \$62 million for maintenance of Shared Use Facilities in Clark County.

The Clark County Regional Flood Control District, Muddy River and Tributaries Master Plan 2005 Update, Volume I & II

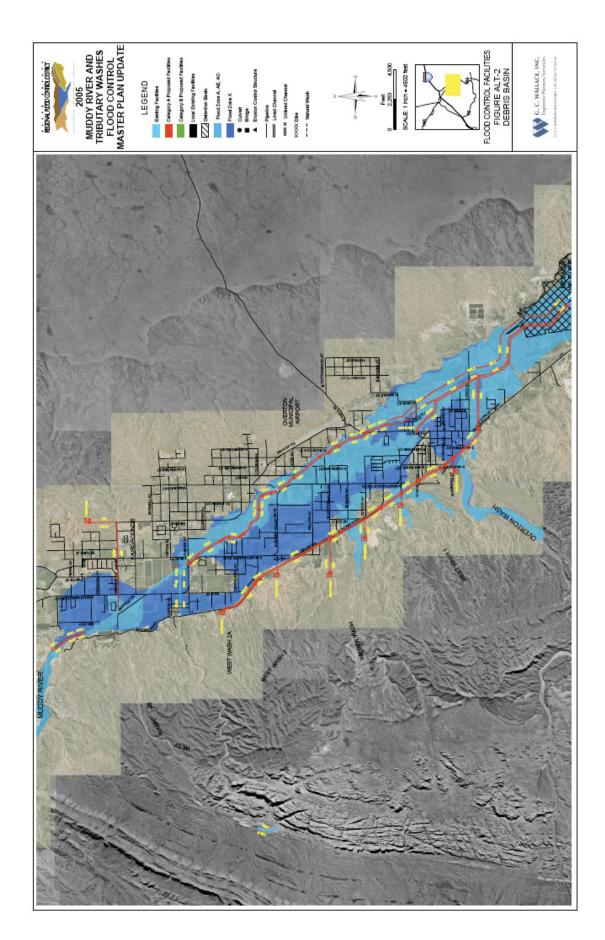
Clark County Regional Flood Control District is the responsible entity for creating and implementing the countywide flood control master plan. Clark County Public Works is charged with the enforcement of the plan.

Volume I of the Master Plan update states:


The Southern Nevada Regional Policy Plan developed by the Southern Nevada Regional Planning Coalition promotes the use of flood control facilities as corridors for trail systems. and other recreational amenities. With the exception of the Muddy River Riverine Enhancement project, recommended storm flow conveyance facilities in the Moapa Valley consist of either underground or concretelined facilities. These types of facilities do not lend themselves well to dual-use (i.e., flood control and public recreational use) facilities. However, use of the Muddy River Riverine Enhancement facility as a trail or recreational amenity is possible. Additionally, it may be possible to design detention basin sites to serve as trail heads. Coordination with Clark county Parks and Community Services will be required (p 1-4).

Clark County Regional Flood Control District has produced guidelines for drainage studies and standards for drainage facilities in its Hydrologic Criteria and Drainage Design Manual. In general, upstream or downstream natural drainage pathways cannot be adversely modified by a project. Further, all proposed projects will be reviewed for compliance with the Clark County Regional Flood Control District Master Plan.

Planned facilities for Moapa Valley are shown in **Figure 5** titled "2005 Muddy River and Tributary Washes Flood Control Master Plan Update."



2005 Muddy River and Tributary Washes Flood Control Master Plan Update



Stakeholder meetings - Wednesday, 03-11-09

Bureau of Land Management

Attendees:

Mark Chatterton, Assistant Field Manager, BLM Las Vegas Field Office

Carrie Roning, MSHCP Coordinator, BLM Las Vegas Field Office

Kim Liebhauser, Assistant Field Manager, Lands, BLM Las Vegas Field Office

Jeremy Call, EDAW

Dave Carlson, Clark County

Alan O'Neill, Outside Las Vegas Foundation

Mike Rose, Alta Planning + Design

Sherie Moore, Alta Planning + Design

Kari Bergh, RPA

This meeting was a combined effort between EDAW who is the consultant for the Moapa Open Space Plan project and Alta Planning + Design for the Moapa Trail Study project. Some of the following notes from the BLM meeting pertain more to the Open Space project.

What is the process for a modification or amendment to the current land use plan?

BLM Land Use Process

The Recreation Area Management Plan (RAMP) that included the Moapa Valley area was completed in 1998, with the process taking 10 years. RMPs are intended to last from 10-20 years. RAMPs set the framework for long-term management of public lands and define what activities are appropriate on those lands.

A change in disposal area boundaries would constitute a major modification. To date no major modifications have been initiated. Some minor modifications have been completed for power line corridors. To request the RMP to be updated, a letter describing the issue and why it justifies a change to the plan should be sent to Mary Jo Rugwell, BLM Las Vegas District Manager.

What are some changes that would warrant a major modification?

- Visual Resource Management Issues (VRM)
- Altering disposal boundaries

The BLM deal with many stakeholders, such as: the development community, natural resource users, environmental advocates, and the local community. The BLM representatives stated that often times, the local community finds it hard to understand that they are not the only stakeholders.

If a land use plan amendment is initiated, to gather information, the BLM will have to conduct their own public process independent of a process initiated by a Clark County or their consultants.

The BLM suggested that the Resource Advisory Committee (RAC) may be a good resource for consultants to find additional stakeholders.

What is the BLM's role on committees?

The BLM will receive direction that results from these consultant efforts. The BLM is not in a position to give direction. The current BLM land use plan is the director. BLM is concerned that their presence on committees and at meetings gives the perception that they endorse a certain effort and/or plan when in reality they may not. BLM would be willing to participate from an informational standpoint but will not provide advice or direction.

Bob Ross is the new Las Vegas BLM field supervisor (first day 03-17-09). A letter should be drafted and sent to Mr. Ross requesting a BLM employee to be involved without sanctioning the process. The BLM will act only as a 'subject matter expert'.

Acronym Guide:

CTA: Conservation Transfer Agreement

BCCA: Boulder City Conservation Agreement

HSBR: Historic Sage Brush Rebellion Group

What is the local community's perception of the goal of the open space plan?

- Feel a sense of helplessness that the BLM will not ignore the community's desires
- They want to plan for the future privatization of the disposal area
- They would like to maintain their quality of life

How will the BLM receive documents/plans generated from consultant's efforts?

The BLM will receive Clark County's consultant outcomes as advisory documents. They will see it as an informational tool, not as an amending document to the current BLM land use plan.

The LR-2000 is a master title report that documents the location of easements and right of ways. Consultants may call the BLM office for help finding and using this document.

Greg Helseth is the renewable energy coordinator (515-5173) and can be of help with any questions regarding potential solar farms like the one proposed on Mormon Mesa. Currently there are seventy applications in for solar farms in the district.

What are the BLM's concerns with trailheads connecting 'in-town' trails with BLM land?

 Identification of trailhead in an area adjacent to BLM land that does not have recognized trails located.

A new transportation handbook is due to be released this year. A Revised Statue(RS)-2477 rights-of-way "white" map is held by Kathy Hale in Clark County Public Works. Lou Brownfield (GIS Specialist) is also a good contact for current trail alignments.

Rivers, Trails and Conservation Assistance (RTCA)
Program, Community Assistance Arm of the National
Park Service

Attendees:
Deb Reardon, RTCA
Jeremy Call, EDAW
Mike Rose, Alta Planning +Design
Sherie Moore, Alta Planning +Design
Kari Bergh, RPA

The Valley of Fire State Park is currently updating their master plan. State Parks applied for RTCA assistance with the master planning project. Ms. Reardon is helping coordinate the stakeholders for the planning effort. Jennifer Scanland is a State Parks planner and the lead on the master plan update. Deb will forward Jennifer's stakeholder list for the project.

The Valley of Fire visitor center sells the "Valley of Fire Map & Trail Guide." This guide shows existing trails within the park. Some of the trails listed are unauthorized. ATV use in Valley of Fire is not allowed unless authorized by the Director (currently it is not).

In a separate project, Deb is working on a GIS documentation project identifying all OHV trails on BLM lands in Nye and Clark County. The purpose of this project is to create a brochure to direct OHV riders to trails. She will send Alta the Logandale trail plan GIS shape file. Ms. Reardon has a digital copy of the BLM Study and PowerPoint.

The best contact for the Logandale trail plan is Marilyn Peterson at the BLM. Doug Coomer of Baltimore, Maryland did a study for the BLM and

created "stories" about several trails and destination. Deb has Mr. Coomer's contact information and will forward.

Deb feels that Moapa Valley residents may be overwhelmed with all of the planning efforts taking place within and around their community. A dialog has been taking place to consolidate efforts. The next potential joint meeting is a public meeting scheduled for April 16, 2009.

Ms. Reardon will share a stakeholder list with EDAW and Alta to ensure that no important stakeholders fall through the cracks.

Christina Adams, President of the Logandale Trails, is a good resource. Sherie Moore will send her contact information to Jeremy Call.

Clark County – Parks Planning
Attendees:
Kathleen Blakely, Senior Management Analyst CC
Parks Planning
Mike Rose, Alta Planning + Design
Kari Bergh, RPA

Ms. Blakely would like to be carbon copied on meeting notifications and minutes.

Maintenance of Trails

Parks and Public Works will handle maintenance along roads within rights of way. Nothing is in writing though regarding maintenance responsibility. Parks and Recreation will take responsibility for maintenance of trailheads.

Ms. Blakely thinks that the Fairgrounds make sense for a potential trailhead location. She suggested that the Moapa Valley Recreation Plan addresses the Valley needs. The Moapa Valley community is very family oriented.

The nearest designated ATV Park are the Nellis Dunes. Ms. Blakely would like to see trails specifically designated for ATV use.

Equestrian trail heads are a compatible use with parks.

Bureau of Reclamation (BOR) and National Park Service (NPS)

Attendees:

Bill Martin, Outdoor Recreation Planner, BOR David Curtis, Realty Specialist, BOR Jason L. Kirby, Realty Specialist, BOR Jim Holland, Management Assistant, NPS

MOAPA VALLEY TRAIL STUDY

Jeremy Call, EDAW
Dave Carlson, Clark County Comprehensive Planning
Alan O'Neill, Outside Las Vegas Foundation
Mike Rose, Alta Planning + Design
Sherie Moore, Alta Planning + Design
Kari Bergh, RPA

BOR

What is the process to get an easement through Bureau of Reclamation land?

A Memorandum of Understanding (M.O.U.) must be entered into with the BOR. Bill was not sure if an M.O.U. can be negotiated between the BOR and Clark County, the last one was negotiated with the BLM.

There are a lot of Anasazi cultural sites within the BOR lands adjacent to Logandale.

If a consultant would like to do archeological studies on federal lands they must get a permit.

Bill can get BOR archeologist contact information for Alta.

Clark County Regional Flood Control District and Matt LaCroix (Clark County's Northeast Liaison) have been talking with the BOR about a long term lease for BOR's land on the west side of Moapa Valley, which includes Overton Wash. The purpose for this lease would be to construct a flood control debris basin and flood control channel. If there was an interest to construct trails and/or trail heads in conjunction with the flood control project, that would have to be specified in the lease request. If recreation includes OHV use, a formal process will need to be initiated. This process is covered in the Code of Federal Regulations (CFR). This would be very similar to a R&PP lease.

No formal request has been filed by the County with BOR for this land. Right now, the BOR is waiting to hear back from Matt Lacroix. Mr. Lacroix indicated he need to meet with Clark County Commissioner Tom Collins and 'others' and then get back to BOR.

NPS

The NPS will be presenting an inventory of existing trails in the Moapa Valley to BLM in the next couple months. It will have to be released the BLM to the consultants. This inventory will designate trails by use and things that are nearby, cultural sites etc. This inventory covers approximately 9000 miles.

The Overton Wildlife Management Area (OWMA) has a long-term lease with the NPS. OWMA lands are managed by Nevada Department of Wildlife (NDOW). Water fowl hunting occurs seasonally at OWMA. Keith Browse is the contact at OWMA. The dropping water levels in Lake Mead are causing the Overton Wildlife Management area to lose water and therefore habitat. Clark County Water Reclamation District is currently pursing a discharge permit for the ponds above the OWMA. The Mgmt. Area is considering a partnership with the waste water discharge with the thought that the waste water could maintain the habitat.

Jim Holland from NPS stated that he thought that the NPS may be agreeable to a non-motorized trail along the Muddy River connecting to the Lake Mead Recreation Area. However, ATVs are not allowed in the Lake Mead Recreation area.

SNWA will be installing a water pipeline through Moapa Valley. This may be a good trail partnership/opportunity. The trail corridor could possibly be located on top of the pipe alignment. Possible contacts at the SNWA are: Zane Marshall, Leanne Miller, Kay Brothers, or Janet Marco.

Stakeholder meeting - Wednesday, 03-12-09

Clark County Regional Flood Control District (CCRFCD) Attendees: Kevin Eubanks, CCRFCD Tim Sutko, CCRFCD Dave Carlson, Clark County Comprehensive Planning Drew Stoll, EDAW Sherie Moore, Alta Planning + Design Kari Bergh, RPA

Currently the flood control master plan from Gubler to Overton Wash shows detention and debris basins planned along the east side of the railroad tracks. These basins are not slated for construction for 20 to 30 years. These future basin areas may be opportunities for trailheads. However, if trailheads are constructed before the detention basin, landscaping may be altered to accommodate these basins.

An open flood control channel is planned along the railroad tracks to connecting the debris basins, directing flow into the Overton Wash and on to the Muddy River. A typical open flood control channel in this area will be 12 feet wide and 4 feet deep and will have 12 feet wide roads on either side. The roads are typically constructed of compacted Type II gravel.

Trails can be included along flood maintenance roads. CCRFCD encourages a rail along the channel itself for fall protection. Slopes that are 3:1 or shallower may not require hand rails. Utilities can be run along the corridor as long as they do not impede emergency or maintenance access. Mr. Eubanks stated that the proposed 100 year flood 'bench' along the Muddy River and tributary washes may be a very appropriate place to locate trails.

All Muddy River crossings must be approved through the CCRFCD. Mr. Eubanks stated that crossings are a touchy topic but the CCRFCD will try to work with the County on this. CCRFCD is concerned with pedestrian and equestrian crossings in the case of a 100 yr flood event. One option that may be worth considering is a floating ped bridge that can break loose on one side and will swing out of the way of the waters and not end up downstream or contribute to a blockage. Some existing bridges that may be good examples can be found within the Las Vegas Wash.

CCRFCD is the funding source for flood control facilities. Clark County Public Works oversees the design and construction of flood control facilities. However, CCRFCD will not pay for maintenance of recreation facilities (trails included). They will pay to remove post-flood debris from detention basins.

The facility on Whipple Rd. (Fairgrounds detention basin) is on the 10 year construction plan. This is within the Open Space Scope area.

Flood design requirements for public safety mainly emphasize flat areas (bottoms of basins). Currently there are no design requirements for channel facilities. The CCRFCD does not want people in the channels.

All CCRFCD mapping is available on GISMO. The Muddy River and Tributary Washes document is available on the CCRFCD website.

Areas within the Open Space Study

Dave Carlson stated that the community would like to preserve natural drainages ways for recreation and trail systems.

Clark County will obtain a R-O-W grant from the BLM for a proposed drainage corridor on BLM land. If this easement is not within a disposal boundary an EIS or applicable environmental process will need to be followed. Use of natural drainage corridors would not have to be run through an approval process with the CCRFCD. Kevin Eubanks suggested that the County would encourage the BLM to preserve natural drainage corridors on behalf of the Open Space planning effort, as it reduces the need for flood control facilities.

If there is an active use the R&PP process can be used to preserve these channels.

There is no erosion set back established in these areas to protect space on either side of washes.

Clark County has a flood plain ordinance and follows the CCRFCD flood design guidelines.

Communities in pre-developed areas must provide FEMA with flood hazard mapping. This process may be a way to preserve natural corridors within disposal and other areas.

Good Contacts:

Jerry Hester – SNWA – Chief engineer on the LV Wash Erosion Control Project Al Jankoviak- Flood Control for the City of Henderson

Muddy Valley Irrigation Company - 3/18/09 Todd Robison, Board of Directors Chair 379-4130 (cell) 402-1421 (wk)

Access to the reservoir was limited (via a gate) in response to the mandate of the Dam Inspector to minimize traffic on the top of the dam. The dam inspector (Todd was not sure if it was a State or Federal inspector) wanted motorized traffic reduced due to the impact on the structure of the dam. By not complying, the MV Irrigation Company would not be able to get liability insurance. The MV Irrigation Company does not have a problem with nonmotorized traffic on the dam. The reservoir and dam are located on Muddy Valley Irrigation Co. property. Access to the reservoir from the north side would be via BLM land

The MV Irrigation Company has no concerns about water quality or erosion issues that might arise from locating an ATV play area at "Jumpbacks" (as the locals call it) north to north east of the reservoir.

The MV Irrigation Company owns the underlying easement on the Muddy River from Wells Siding to Overton Wildlife Management Area. The easement is 157 feet wide, with the center point at the center of the Muddy River channel. They also own 120 acres of land that begins at the mouth of the Narrows on the Moapa Valley side. 80 acres is owned outright, with 40 acres under a very long term lease agreement with the BLM.

With regards to the maintenance easements along the ditch network, the easements are for maintenance only, with no provisions for recreational use. If trails are desired along irrigation ditches, negotiations with

MOAPA VALLEY TRAIL STUDY

the individual property owners, in addition to the MV Irrigation Co. would be required. Trails within the easement would be subject to access by maintenance equipment.

Clark County Public Works Jeannie Wondra, PW R-O-W agent, Community Development 455-4635

Dedication of r-o-w on road alignments is required when property's initiated a land use application with Community Development. For condemnation/acquisition prior to development contact Pam Wyatt, R-O-W manager in Public Works - 455-6098. Jeannie suggested that contact with Joe Glick, in PW Design, be made, as Joe is designing, managing a trail project for the County to determine what trail types can be located in the r-o-w.

Joe Glick, Associate Engineer, PW Design 455-6339 The county uses RTC standard drawings for trail construction within the r-o-w. However, situations may require alternate designs; for example, equestrian trails are not in the RTC standard drawing set. PW Design works closely with the PW Maintenance Supervisor, Cameron Harper on any proposed trail design within R-O-W, as PW maintains trails in R-O-W. However they only maintain trails, not trail amenities like benches. Parks and Rec is responsible to maintain amenities. Careful coordination with Parks and Rec and PW Maintenance is needed to determine which department will provide maintenance of trail elements.

John Cantanese, PW Design/Construction 455-6616

Phase I of the Muddy River Enhancement Project consists of improvements between Lewis Street to Ramos Ranch Rd. Phase I includes three parts:

- Part A Improvements between Ingram and Cooper.
- Part B Cooper crossing bridge
- Part C Improvements between Cooper and Ramos Ranch Rd.

Part A&B will be done as the same time.

R-O-W has been acquired along the Muddy River between Lewis and Cooper streets. Acquisition between Cooper and Ramos Ranch road is almost complete.

Cooper Bridge

The design of the bridge replacing the low water crossing at Cooper is almost complete. G.C Wallace is the engineering firm contracted to do that design. The maintenance road for the improved flood control channel will cross at-grade on Cooper.

River Design

The current channel will be deepened, with a 100-year water flow "benches" on both sides of the channel. The bank between the "bench" and the maintenance road will be rip-rapped with integrated gabion baskets. It is envisioned that the gabion baskets will be backfilled and native plants materials will eventually cover the rip-rap.


Nevada Department of Transportation (NDOT) Kent Sears

What are the crossing requirements along Moapa Valley Blvd. (Hwy. 169)?
If funding is available, a grade separated crossing of

Moapa Valley Blvd. would be preferred. If funding is not available for this option, the more safety precautions that can be implemented the better. NDOT requires MUTCD standards to be followed.

What are the requirements for any trail segments along Moapa Valley Blvd.?

If trails are implemented within the NDOT r.o.w., an encroachment permit will be required. Outside of an encroachment permit, NDOT does not have set standards for a trail within its r.o.w. NDOT will coordinate with Clark County on the responsibility of maintenance of a trail segment within an NDOT r.o.w. If minimal maintenance is required, signage etc., then NDOT usually doesn't have a problem maintaining the trail. When the required maintenance includes trail surfacing etc., NDOT will require Clark County to assume responsibility for maintenance.



A-01 Loop around Bowman Reservoir

Key Issues

- Culturally and historically significant
- Two owners: BLM and Muddy Valley Irrigation Co.
- Non-motorized access only
- Isolation

Character

- Undulating topography on north side
- Reservoir holds irrigation water

Connection: Jump Backs OHV area, Open space, neighborhoods to the south.

Crossings: None



Bowman Reservoir, looking southeast

A-02 Bowman Road between Moapa Valley (MV) Blvd. and Bowman Reservoir

Key issues

- Historic access to Bowman Reservoir
- Speed at MV Blvd. is 55 mph.

Character

- Road slopes up from MV Blvd. to Reservoir
- 60' R-O-W, 25 mph speed limit
- Pavement in poor condition

Connection: Bowman Reservoir and MV Blvd.

Crossings: 6 residential driveways and MV Blvd.



Bowman Road, looking west

A-03 MV Blvd. between Bowman Road and A & W Farm Rd.; A & W Farm Rd. from MV Blvd. to Muddy River

Key Issues

- Crossing of major irrigation ditch
- Moderate to steep slope at interface between valley floor and Wells Siding

Character

- 100' NDOT R-O-W on MV Blvd & 55 mph
- 50' R-O-W on A & W Farm Rd.
- Undeveloped land with dedicated R-O-W
- Some agricultural land in production

Connections: Bowman Reservoir, Wells Siding, Muddy River

Crossings: Future unnamed street, major irrigation ditch



A & W Farm Rd. alignment, looking west

A-04 MV Blvd. from A & W Farm Rd. to Wells Ave; Wells Ave. to Mills St.; Mills St. to Waite Ave; Waite Ave. to Muddy River

Key Issues

- Portions of the paved R-O-W are not dedicated on Mills St. and Wells Ave.
- Key neighborhood connection to river
- Irrigation ditch on east side of Mills St.

Character

- Agricultural fields in production
- Large residential lots
- 30' to 60' R-O-W and 25 mph Connection: Muddy River, MV Blvd.

Crossings: Waite Ave., 17 residential driveways, with

potentially more at build out



Wells Ave. at MV Blvd., looking west

A-05 Muddy River from Wells Siding to Whipple Ave.

Key issues

- Three property owners on the west side of river, nine on the east side of river
- Route used by equestrians

Character

- Muddy River heavily rip-rapped from Waite to the Trophy Elk alignment
- Portion of alignment parallels railroad Connection: Wells Siding, Whipple Ave.

Crossings: None



Rip-rap on west side of Muddy River

A-06 Sandy St. between Jensen Ave. and Bowman Reservoir

Key Issues

- BLM land, no R-O-W dedicated
- Sandy soil

Character

- Low density residential neighborhood
- Scenic views

Connections: Bowman Reservoir, residential

neighborhood Crossings: None



Sandy St. through BLM land, looking north towards the reservoir

A-07 Jensen Ave. from Lyman St. to Heyer St.

Key Issues

- Connection to future development
- Scenic views

Character

- Low density residential
- Unpaved road
- 40' to 80' R-O-W, 25 mph speed limit

Connection: Future development to the east, BLM land

Crossings: Skyline St., Mateuse St., Taylor St., residential driveways



Jensen Ave. at Lyman St., looking east

A-08 Lyman St. from Gubler Ave. to Jensen Ave.; Frehner Ave. between Lyman St. and Heyer St.; Heyer St. from Frehner Ave. to Whipple Ave.

Key issues

- Level topography
- Ends at BLM land at the north
- Largely undeveloped, with a large low density subdivision planned on the west

Character

• 100' R-O-W and 25 mph speed limit

Connection: Bowman Reservoir, Bowler Elementary School, BLM land

Crossings: Marshall Ave., Waite Ave., Heights Dr.



Lyman St. at Jensen Ave., looking south

A-09 Whipple Ave. from MV Blvd. to Pioneer Rd.

Key Issues

- Major transportation corridor planned
- River crossing required
- 120-acre development planned west of river Character
- Transitions from commercial, residential to agricultural land
- 60' R-O-W; undedicated west of river

Connections: Moapa Valley Blvd., Wally's, Muddy

River, UPRR tracks. Logandale Trails

Crossings: Mahalo Circle, Muddy River, two commercial and three residential driveways



Whipple Ave. at UPRR, looking east

A-10 Whipple Ave. from Heyer St., east to BLM land

Key Issues

- Connection to future development
- OHV and Equestrian route

Character

- Fairgrounds and Elementary School on south
- Residential on north
- BLM land, no dedicated R-O-W

Connection: Bowler Elementary, Fairgrounds, BLM land, Huntsman Wagonwheel Trail, Mormon Mesa Crossings: Skyline St., Mateuse St., Woodbury St., Heyer St.



Intersection of Whipple Ave. and Heyer St., looking east

A-11 Pioneer Rd./UPRR R-O-W from Wells Siding to Gubler Ave.

Key issues

- Small segment of alignment encroaches on private property
- 120-acre development planned
- Route used by Equestrians
- Flood control facility pinch point at Gann

Character

- Ranch and agricultural land in production
- Historic access to Wells Siding
- 100' R-O-W

Connection: Wells Siding, Logandale Trails, Muddy River

Crossings: Whipple Ave., Two UPRR crossings at Liston Ave.



Access road in UPRR R-O-W, looking south

A-12 Muddy River from MV Blvd. to Gubler Ave.

Key Issues

- Three property owners, including one county owned parcel
- 300-acre development planned

Character

- Riparian
- Ranch
- Swimming pool and park

Connections: MV Blvd., Bowler Park, Gubler Ave.

Crossings: None



Access road between Bowler Park and the Muddy River, looking south

A-13 Rice St., Gubler Ave., Doty St., Gann Ave.; MV Blvd. between Gann Ave. and Rawson Ave.

Key Issues

- Segments of road on Rice St. not dedicated
- Irrigation ditches on east side of Rice St.
- Poor sidewalk conditions along MV Blvd.

Character

- Logandale town core, small blocks
- R-O-W varies (38' to 76'), 25 mph speed limit

Connection: Old Logandale School, Post Office, Bowler Park, Muddy River, Wittwer Ave.

Crossings: Brothers Ave., Nez Pierce Ave., Bronze Eagle Circle, Terry St., Gubler Ave., Gann Ave., MV Blvd., several residential driveways



Rice St. at Gubler Ave., looking south

A-14 Yamashita St. between Paul Ave. and Whipple Ave.

Key issues

- Full R-O-W not dedicated on segments
- Sandy soil
- Access route to High School

Character

- Paved and unpaved segments
- 100' R-O-W and no posted speed limit

Connection: Moapa Valley High School (MVHS), BLM, Fairgrounds

Crossings: Pirate Ave., Wittwer Ave., Hinckley Ave., Claridge Ave., Gubler Ave., Gann Ave., Liston Ave., Cram Ave. and Bunnell Ave., some residential driveways



Yamashita St. at Gubler Ave., looking north

A-15 Gubler Ave. from St. Joseph St. to Anderson St.

Key Issues

- Largely undeveloped
- Some of R-O-W is not fully dedicated
- Steep topography on east end of alignment

Character

- Unpaved road
- Scenic views
- 100' R-O-W and no posted speed limit

Connections: Muddy River, MVHS

Crossings: Two residential driveways, church entrance



Gubler Ave. at Whitmore St., looking east

SECTION B

B-01 Muddy River from Gubler Ave. to Wittwer Ave.

Key Issues

- Flood control facility R-O-W
- MV Blvd. would restrict alignment on west side near Gubler Ave.
- At grade crossing should be considered Character
- Largely undeveloped, with development planned
- Riparian area

Connection: Gubler Ave., Wittwer Ave., Moapa Valley High School (MVHS)

Crossings: None



South side of Gubler Bridge, looking north

B-02 Wittwer Ave. from Rice St. to Muddy River

Key issues

- Punch through at irrigation ditch crossing to connect R-O-W
- Planned park
- 1/2 R-O-W dedication between MV Blvd. and Muddy River; and between Paiute St. and Rice St.

Character

- 30' to 80' R-O-W and no posted speed limit
- Paved and unpaved roads

Connection: UPRR, Planned park, Muddy River, MVHS Crossings: Rice St., MV Blvd., Muddy River



Development in R-O-W on Wittwer Ave., looking east.

Park planned on east and south of this portion of

Wittwer Ave.

B-03 Wittwer Ave. from Muddy River to Moapa Valley High School (MVHS)

Key Issues

- East/west access to MVHS
- R-O-W to be dedicated upon development Character
- Largely undeveloped, with development planned.
- Agricultural land not in production
- 40' to 80' R-O-W, no posted speed limit

Connections: Muddy River, MVHS, church Crossings: Two residential driveways, church entrance



Wittwer Ave. at Heyer St., looking east

SECTION B

B-04 Pioneer Rd/UPRR R-O-W from Gubler Ave. to Ramos Ranch Rd.

Key Issues

- Two pinch points due to land forms and irrigation ditch
- Deviation from UPRR R-O-W onto private property near Navajo Ave.
- Heavily used by OHV's

Character

- Sandy soil
- Isolated
- 100' R-O-W

Connection: Liston Ave., Logandale Trails, local OHV play area, Cottonwood Ave.

Crossings: Navajo Ave., Cottonwood Ave.



Pinch Point along on east side of UPRR R-O-W near Navajo Ave.

B-05 Pinwheel St., Mateuse St. between MV Blvd. and Lou Jean Ave.; Lou Jean Ave. from Mateuse St. to Muddy River

Key issues

- Punch through at irrigation ditch to connect to Willow Ave. (crossing of irrigation ditch)
- 1/2 R-O-W dedication on part of Matuese Ave.

Character

- 48' to 60' R-O-W, with paved and unpaved roads
- Large lots and small ranch/farming operations

Connection: Willow Ave., Muddy River

Crossings: Moapa Valley Blvd., Muddy River, and at least 13 residential driveways



Pinwheel St. at Willow Ave., looking north

B-06 Yamashita St. from Muddy River to Paul Ave.

Key Issues

- Major route to MVHS from MV Blvd.
- Yamashita Bridge

Character

- Residential
- 100' R-O-W, 35 mph speed limit
- Vacated Quarry operation

Connections: Muddy River, MVHS, MVHS Ag Farm

Crossings: Pat Ave., Lou Jean Ave., Ron Ave.



Yamashita Bridge, looking east

SECTION B

B-07 Ron Ave. between Yamashita St. and Lou St.; Lou St. from Ron Ave. to Airport Road

Key Issues

- Ron Ave. slopes up toward the east
- Large drainage on the north side of Ron Ave.

Character

- Two acre residential lots and larger, typical
- Sand hills
- Paved roads
- 60' R-O-W with 25 to 35 mph speed limits

Connection: MVHS, Airport Rd.

 $\textbf{Crossings:} \ \textbf{Ash St., Whitmore St., Lou Jean Ave., Pat}$

Ave., Diane Ave.



Lou St. at Diane Ave., looking north

B-08 Diane Ave. from Airport Rd. to Muddy River

Key issues

- R-O-W ends in flood plain
- Transition from flood plain to sand bench

Character

- Two acre residential lots and larger, typical
- 0' to 60' R-O-W, 25 mph speed limit
- Partially paved

Connection: Lou St. and Muddy River

Crossings: Whitmore St., Ash St. and four residential

driveways



Diane Ave. at Lou St., looking west

B-09 Ross Ave. from Airport Road to Muddy River

Key Issues

- R-O-W at west end in the flood plain
- Steep topography

Character

- Two acre residential lots and larger, typical
- Unpaved road
- 0' to 60' R-O-W and 25 mph speed limit

Connection: Airport Road and Muddy River

Crossings: Ash St., Whitmore St., Lou Jean Ave., Pat Ave.



Ross Ave., looking west

SECTION B

B-10 Willow Ave. from Pioneer Rd. to MV Blvd.

Key Issues

- No existing road on Willow Ave.
- Path planned around Ag Farm
- Half R-O-W dedication on most of alignment
- Two parcels are developed, but have not dedicated R-O-W

Character

- Farming and agricultural operations
- 0' to 28' R-O-W

Connection: UPRR, Swapp Dr., UNR experimental farm, MHVS Ag Farm, MV Blvd., Muddy River

Crossings: None



MV Blvd. near Willow Ave., looking south

B-11 Muddy River from Wittwer Ave. to Ramos Ranch Rd.

Key issues

- Flood control facility R-O-W
- Informal river crossings at Cottonwood and Ramos Ranch to create east/west access by equestrians, OHV's and pedestrians
- Yamashita Bridge

Character

- Riparian
- Isolation

 $\textbf{Connection:} \ \textbf{Wittwer Ave., Cottonwood Ave., Ramos}$

Ranch Rd., east and west sides of valley

Crossings: None



Muddy River at Cottonwood Ave., looking north

B-12 Cottonwood Ave. between UPRR and Heyer St.; Heyer St. between Cottonwood Ave. and Ramos Ranch Rd.

Key Issues

- Drainage swales along Cottonwood Ave.
- School planned at MV Blvd and Ramos Ranch Rd.
- Wide R-O-W

Character

- Large residential lots
- 60' to 100' R-O-W and 25 mph speed limit

Connection: UPRR, Swapp Dr., Ramos Ranch Rd.

Crossings: Victory Joy St., Rosestone Dr., and up to 17 residential driveways



Cottonwood Ave. near Swapp Dr., looking east

SECTION B

B-13 St. Joseph St. from Ramos Ranch Rd. to Willow Ave.

Key issues

- Some undeveloped road with half dedicated R-O-W
- Alternative neighborhood connection to Ramos Ranch Rd. without accessing MV Blvd.

Character

- 30' to 60' R-O-W with no posted speed limit
- Unpaved and unimproved

Connection: Planned school, Ramos Ranch Rd.

Crossings: None



St. Joseph St. between Cave Ave. and Ramos Ranch Rd., looking north

B-14 Airport Rd. between Ramos Ranch Rd. and Diane Ave.

Key Issues

- Clark County Aviation property
- Alternate route between Overton and MVHS
- Street crossings on west side only

Character

- Airport, Industrial and residential area
- Isolation due to setbacks and land use types
- 60' R-O-W and 35 mph speed limit

Connection: Ramos Ranch Rd., MVHS, Overton, Diane Ave. and Lou St.

Crossings: Ross Ave., Joan Ave., Willow Ave, Cottonwood Ave., N. Bader Ave.



Airport Rd. near Willow Ave., looking southeast

B-15 Ramos Ranch Rd. from Heyer St. to Airport Rd.

Key Issues

- River and MV Blvd. crossing
- Development and school planned
- Half dedicated R-O-W

Character

- Transition from valley floor to sand hills
- 30' R-O-W, 25 mph speed limit

Connection: Airport Rd., east/west sides of valley Crossings: Muddy River, N. Whitmore St., MV Blvd., St. Joseph St., Palo Verde St.



Cottonwood Ave., near Swapp Dr., looking east

SECTION B

B-16 Ramos Ranch Rd. from Cooper St. to Mormon Mesa Rd.; Mormon Mesa Rd. from Ramos Ranch Rd. to Cottonwood Ave.; Cottonwood Ave. to Vista View St.

Key issues

- BLM land from Airport road, east
- Only paved route to Vista View neighborhood
- OHV route to Mormon Mesa

Character

- 25 mph speed limit
- No dedicated R-O-W (BLM)
- Sand hills
- Somewhat Isolated

Connection: Airport Road, Vista View St., Cooper St.

Crossings: Cooper St., Anita Ave., Cottonwood Ave.



Mormon Mesa Rd. near airport, looking east

C-01 Railroad R-O-W from Ramos Ranch Rd. Overton Wash

Key issues

- Some pinch points along alignment
- Heavily used by OHV's as a north/south transportation trail on both sides of track

Character

- Industrial and residential land uses
- 100' R-O-W

Connection: Overton Wash, Cottonwood Ave., south Overton

Crossings: Cave Ave., Bryner Ave., Ryan Ave., Ingram Ave., Lyon Rd., Perkins Ave. and some residential accesses



UPRR at Ryan Ave., looking north

C-02 Andersen St. from Ramos Ranch Rd. to MV Blvd.

Key Issues

- School route from Perkins St. to MV Blvd.
- West Creek
- Portions of R-O-W not dedicated

Character

- Unimproved right-of-way
- Identified as major transportation corridor
- 0' to 60' R-O-W

Connection: Lyon Middle School, Library, multi-family housing, planned school

O----i---- N----

Crossings: None



Andersen St. at MV Blvd., looking north

C-03 Cooper St. from MV Blvd to Ramos Ranch Rd.

Key Issues

- Utility poles and irrigation ditches on east side of Cooper St.
- Future Cooper Bridge crossing

Character

- Transition from valley floor to sand hills
- 40' to100' R-O-W and 25 mph speed limit

 $\textbf{Connection:} \ \mathsf{Fun} \ \mathsf{n'} \ \mathsf{Sun} \ \mathsf{Trailer} \ \mathsf{Park}, \ \mathsf{Maverik},$

downtown Overton, Airport Rd.

Crossings: 23 residential driveways, Wagonmaster

Ave., Muffy Access Rd., Lee Ave.



Cooper St. near Lester Ave., looking north

C-04 Vista View St. from Cottonwood Ave. to Bryner St.; Anita Ave. from town boundary on the west to BLM land to the east

Key issues

- A minor drainage pinch point between Anita Ave.
 and Lee Ave
- Structures built in the R-O-W on Anita Character
- 60' R-O-W and no posted speed limit
- Vista View St. paved, Anita Ave. unpaved
- 2 acre and larger residential lots

Connection: Mormon Mesa Rd., Bryner Ave.

Crossings: Bader Ave., Anita Ave., Lee Ave, Cave, Arrow Ave., Vista View St. and 13 residential driveways



Under road drainage culvert on Vista View St. near
Anita Ave., looking south

C-05 Arrow Ave. from Vista View St. to Saddle St.; Saddle St. to Ryan Ave.; Ryan Ave. to Spur St.; Spur St. to Ingram; Ingram Ave. to Muddy River

Key Issues

- Existing road not on dedicated alignment
- Vista View neighborhood has no direct connection to downtown Overton

Character

- Largely undeveloped, development planned
- 60' R-O-W and no posted speed limit

Connection: Vista View neighborhood & Muddy River Crossings: Ishimoto St., Bryner Ave., 2 unnamed streets, Muddy River and a few residential driveways



Saddle St. at Arrow Ave., looking south

C-06 Bryner Ave. from Vista View St. to Saddle St., Saddle St. to Ryan Ave.; Ryan Ave. to Spur St.; Spur St. to Ingram Ave.; Ingram Ave. to Muddy River

Key Issues

- Dedicated R-O-W to Muddy River
- Vista View neighborhood has no direct connection to downtown Overton

Character

- Largely undeveloped, development planned
- 60' R-O-W and no posted speed limit

Connection: Vista View neighborhood and Muddy River Crossings: Ishimoto St., 2 unnamed streets, Muddy River and a few residential driveways



River crossing at Ingram Ave., looking west

C-07 Thomas Ave. from MV Blvd to Whitmore St.; Whitmore St. from Thomas Ave. to MV Blvd.

Key issues

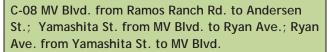
- School route
- Walkable blocks to downtown businesses
- MV Blvd. curves and banks at Whitmore St.

Character

- Overton downtown core with street lights
- 60' R-O-W and 25 mph speed limit

Connection: Downtown Overton, Mack Lyon Middle School, MV Blvd.

Crossings: Jones St., Andersen St., Bonelli Ave., Cox Ave., McDonald Ave., Ingram Ave., Adelle Ave., Shurtliff Ave., and many residential driveways





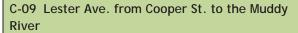
- Pedestrian and bicycling route
- Wide shoulders
- Some sidewalk adjacent to R-O-W

Character

- Mix of residential, commercial and public facilities
- 70' R-O-W and 35 mph speed limit

Connection: U. S. Post Office, library, Maverik community center, senior center, Best Western, Metro sub-station, multi-family housing

Crossings: Lou St., Oliver St., Whitmore St., Ryan Ave., Bryner Ave, Catherine Ave., Cave Ave.



Key Issues

- Neighborhood connection to Muddy River
- Irrigation gates, ditches at the end of R-O-W

Character

- Residential neighborhood
- 60' R-O-W, 25 mph speed limit
- No street lights or sidewalks

Connection: Cooper St. and the Muddy River

Crossings: None



Whitmore St. at MV Blvd., looking south



MV Blvd. at the library, looking west



Lester Ave. at irrigation ditch, looking west

C-10 Andersen St. from MV Blvd. to Perkins St.

Key issues

- School route
- Walkable blocks to downtown businesses Character
- Overton downtown core with street lights
- 66' to 80' R-O-W and 25 mph speed limit

Connection: Downtown Overton, Mack Lyon Middle School, MV Blvd.

Crossings: Virginia Ave., Thomas Ave., Bonelli Ave., Cox Ave., McDonald Ave., Ingram Ave., Adelle Ave., Shurtliff Ave., and many residential driveways



Andersen St. at Ingram Ave., looking south

C-11 Jones St. to from Thomas Ave. to Moapa Valley Blvd.

Key issues

Neighborhood route

Character

- Mix of residential, multi-family housing, commercial and public facilities
- 82' R-O-W and 25 mph speed limit

Connection: Virginia Ave. and MV Blvd., church, U.S. Post Office

Crossings: Thomas Ave., Bonelli Ave., U.S. Post Office driveway, church parking lot access, multifamily complex driveway, RV park access, 5 residential driveways



Jones St. at Virginia Ave., looking north

C-12 Thomas Ave. from Andersen St. to Conley St.; Conley St. to Overton Park; Overton Park Access Road to Deer St.; Deer St. to unnamed street; Unnamed street to the Muddy River

Key Issues

- Neighborhood connection to Muddy River
- Dedication on unnamed street, but no improvements
- Planned development

Character

- Downtown Overton core
- Agricultural field in production
- 50' to 80' R-O-W, park access road not dedicated Connection: Downtown Overton, Overton Park, senior housing, Deer St., Muddy River

Crossings: Smythe St., Adelia St., Conley St., Overton Park Access Rd., Deer St.



Unnamed street alignment west of Overton Park

C-13 Muddy River from Ramos Ranch Rd. to northern edge of the Overton Wildlife Management Area

Key issues

- Trail in flood control facility R-O-W
- Development planned along segments
- Planned Cooper Bridge

Character

- Riparian
- Some Isolation

Connection: Overton Wildlife Management Area, Ramos Ranch Rd.

Crossings: Cooper St. with informal river crossings at Ingram Ave., Lewis Ave. and Overton Wildlife

Management Area



River crossing in the Overton Wildlife Management Area, looking north

C-14 Ingram Ave. from the Muddy River eastward to BLM land

Key Issues

BLM disposal area

Character

- Largely undeveloped, development planned
- 60' R-O-W, no posted speed limit

Connection: Muddy River, BLM land

Crossings: N. Ishimoto St., Vista View St., Archer St.,

and 3 unnamed streets



Ingram Ave. at Muddy River, looking east

C-15 Virginia Ave. from Andersen to Overton Park Access Rd.

Key Issues

- Irrigation ditches on both sides of Virginia Ave.
- · School and neighborhood route
- Historic homes

Character

- Overton downtown core
- 40' R-O-W, 25 mph speed limit

Connection: Downtown Overton, Mack Lyon Middle

School, Overton Park, senior housing

Crossings: Jones St., MV Blvd., and Deer St.



Virginia Ave. at MV Blvd., looking west

C-16 MV Blvd. from Lewis Ave. to Virginia Ave.

Key issues

- Downtown Overton
- NDOT R-O-W

Character

- Business corridor
- Walkable blocks
- 100' R-O-W, 25 mph speed limit
- 10' sidewalks on much of the east side

Connection: Lewis Ave., Virginia Ave., Lin's grocery store, hardware stores, McDonald's, Sugar's, Inside Scoop, Credit Union

Crossings: Alma Ave., Tres Lobos Ave., Perkins Ave.



 $\ensuremath{\mathsf{MV}}$ Blvd. at Lin's, looking north toward Virginia Ave.

C-17 Deer St. from Lewis Ave. to Overton Park Access Road

Key Issues

- Wide R-O-W
- Neighborhood connection to Overton Park
- Some half R-O-W dedication

Character

- ¼ acre to 2 acre lots
- 50' to 80' unpaved R-O-W, 25 mph speed limit

Connection: Muddy River, BLM land

Crossings: N. Ishimoto St., Vista View St., Archer St. and 3 unnamed streets



Deer St. at Lewis Ave., looking north

C-18 Lewis Ave. from MV Blvd. eastward to BLM land

Key Issues

- Water reclamation ponds at end of Lewis Ave.
- River crossing
- OHV access route

Character

- 2+ acre parcels
- Wildlife Management Area on south
- 80' R-O-W and 25 mph speed limit

Connection: Downtown Overton, Muddy River, BLM land, Overton Wash

Crossings: Deer St., Muddy River, several residential driveways



Lewis Ave. near Deer, looking west

C-19 Eastern unnamed street between Lewis Ave. and Ingram Ave.

Key issues

- OHV route
- Planned development
- Edge of town boundary & BLM disposal land

Character

- Undeveloped and unimproved
- Very isolated
- 50' R-O-W

Connection: BLM land, Lewis Ave., future

development, Water Reclamation District processing

plant

Crossings: None



Eastern unnamed street at Lewis Ave., looking north

C-20 East town boundary at Saddle St. through the Overton Wash from Muddy River to BLM at west town boundary

Key Issues

- OHV east/west access route across MV Blvd.
- Undercrossing of UPRR tracks at MV Blvd.
- Shooting and dumping in Overton Wash
- Wash on "Town of Overton" property

Character

 Most development is on the north, ranging from large lots to senior housing (Robbin's Nest trailer park).

Connection: Muddy River, BLM land, MV Blvd.

Crossings: MV Blvd.

Overton Wash where it parallels the UPRR tracks, just southwest of Robbin's Nest

C-21 Access roads in the Wildlife Management Area

Key Issues

- Seasonal hunting to the east
- Visitor's Center planned
- Access to Lake Mead and St. Thomas

Character

- Agricultural land in production
- Irrigation ditches
- Camping area


Connection: Overton, Muddy River, Lake Mead, St.

Thomas

Crossings: Muddy River



South end of Wildlife Management Area



MOAPA VALLEY TRAILS STUDY SURVEY

This survey is intended to gather your input and gauge your interest in trail use in and around Moapa Valley (Logandale and Overton). Please circle applicable answers and write-in answers to open questions.



- 1. Do you live in Moapa Valley? Yes No
- 2. If yes to question 1, what are the nearest cross streets to your home?
- 3. What is your age group? Under 18 18-25 26-35 36-45 46-55 56 + over
- 4. What is your gender? Male Female
- 5. What would be the most important amenities to accompany any new trails in Moapa Valley? (circle up to five)
 - Fitness course
 - Restrooms
 - Mile markers
 - Water fountains
 - Bike racks
 - Shade (trees or structures
 - Lighting

- Connections to existing parks
- Connections to other trails
- Connections to business
- Picnic areas/benches
- Waste receptacles
- Dog waste bag stations
- Regular maintenance

- Wide trail shoulders for walking /jogging
- Wildlife viewing spots
- Wheelchair accessibility
- Trail heads with parking
- Crossings of major roads
- Historical and environmental interpretation signs
- Directional/destination signs
- 6. What do you believe are the primary benefits of open space trails? (circle up to three)
 - Neighborhood revitalization
 - Nature watching
 - Recreational opportunities
 - Improved physical fitness and health
 - Active transportation (bicycling, walking)

- Environmental interpretation
- Children's access to school
- Reduced exposure to auto traffic
- Improved air quality by eliminating auto trips
- No benefits
- 7. Is there any more information about trails in Moapa Valley that you would like to share?

8. Contact informati Name: Phone: Email:	on (Optional, in case we clarification)
9. If you would like t question 8, and circle	to be notified of future public meetings for the trails study, please include your email address on the option below:
Cont	cact me about meetings and events Do not contact me
10. Do you (please o	ircle the one that applies, and then proceed to associated survey questions as indicated):
Walk	(If you walk, please proceed to out the walk/run survey questions on page 3)
Run/Jog	(If you run/jog, please proceed to out the walk/run survey on the page 3)
Bicycle	(If you bicycle, please proceed to the bicycle survey questions on page 4)
Ride a horse	(If you ride a horse, proceed to the equestrian survey questions on pages 5 and 6)
Ride an OHV	/ATV/motorcycle (If you ride one of these vehicles, please fill out the OHV/ATV/Motorcycle survey questions on page 7)

Survey questions for those interested in walking or running in Moapa Valley

1. How often do you walk or run in Moapa Valley?

Daily Weekly Monthly Rarely Never

2. What time of day do you walk or run? (circle all that apply)

Weekday mornings Weekday afternoons Weekday evenings

Weekend mornings Weekend afternoons Weekend evenings

3. What is the average distance you walk or run?

Under 2 miles 2 to 5 miles 6 to 10 miles more than 10 miles

4. Where do you walk or run? (circle all that apply)

Along Moapa Valley Blvd Along existing paved roads

Along existing unpaved roads In open area with trails

Open areas w/o trails Along irrigation ditches

Other (please specify):

5. What prevents you from walking or running in Moapa Valley more often? (check all that apply)

Lack of sidewalks or paths Existing sidewalks or paths are in poor condition

I have to carry things I travel with small children

Time constraints Concerns about safety (crime/personal)

Too far to destination Weather

Other (please specify):

6. Do you walk or run for:

Exercise/fitness Travel to school/work

Recreation/social Taking walks with pets and/or children

Errands or other transportation

7. If you walk for transportation what are the key destinations you would like to walk to in Moapa Valley, i.e. Sugars or MVHS. (Please list all that apply):

Survey questions for those interested in bicycling in Moapa Valley

Daily	Weekly	Monthly	Rarely	Never	

2. What time of day do you ride your bicycle? (circle all that apply)

1. How often do you ride a bicycle in Moapa Valley?

Weekday mornings Weekday afternoons Weekday evenings

Weekend mornings Weekend afternoons Weekend evenings

3. What is the average distance you ride?

Under 2 miles 2 to 5 miles 6 to 10 miles more than 10 miles

- 4. Where are your favorite places to ride? Please provide specific route information (i.e. destinations, street names). Precise directions are most helpful.
- 5. Would the following improvements influence you to bike more often? (Please rate each improvement by likelihood of

influencing you to bike more often?)

	Not at all	Unlikely	Somewhat unlikely	Somewhat likely	Very likely
More bike lanes					
More bike routes					
overall					
More paved (off-					
street) paths					
More on-road					
bicycle paths					
Signage					
Traffic calming					
measures (like					
speed bumps)					
Bicycle amenities					
(like bike parking)					

6. For the most part, the land that you bike on is... Public Private Not sure

7. If you bike for transportation, what are the key destinations you would like to bike to in Moapa Valley, i.e. Sugars, high school? (Please list all that apply)

Survey questions for those interested in <u>equestrian</u> activities in Moapa Valley

1.	. If you own horses in Moapa Valley, how many do you own?				
2.	. How often do you ride a horse in Moapa Valley? (please circle the one that applies)				
	daily weekly monthly rarely never				
3.	When you ride, do you (please circle the one that applies):				
	trailer to another location depart from your home/boarding facility				
4.	Which of the following equestrian activities do you participate in? (please circle all that apply)				
	pleasure/trail riding Endurance rides Roping activities Dressage				
5.	Considering where you like to ride, do you have to cross Moapa Valley Blvd. during that ride? (please circle the one that applies) Yes If yes, where do you cross? No				
6.	Where are your favorite places to ride? Please provide specific route information (i.e. destinations, street names). Precise directions are most helpful.				
7.	When thinking of your usual ride, what is the duration of your average ride?				
	less than 1 hour1 - 2 hours 3 – 4 hours more than 4 hours				
8.	When thinking of your ideal ride, what would the duration of your ideal ride be?				
	less than 1 hour1 - 2 hours 3 – 4 hours more than 4 hours				
9.	When thinking of your usual ride, what is the distance you usually cover when riding?				
	ride in an arena less than 3 miles $3-6$ miles $6-10$ miles more than 10 miles				
10). If equestrian trails were developed in Moapa Valley, how likely is it that you would use the trails?				
	Likely somewhat likely somewhat unlikely unlikely not sure				

11. If you are unsure or unlikely to use designated equestrian trails, please explain why you wouldn't use the trails.

Please continue survey (3 more questions) on back of page

12. Would the following improvements influence you to ride more often? (Please rate each improvement by likelihoo of influencing you to bike more often)


	Not sure	Unlikely	Somewhat unlikely	Somewhat likely	Very likely
Equestrian parking facilities					
An equestrian park					
Equestrian amenities along					
trails (mounting blocks,					
water troughs, hitching					
posts)					
Clearly designated trails for					
equestrian use					

13.	For the most	part, the l	and that you	ride on is	Public	Private	Not sure
-----	--------------	-------------	--------------	------------	--------	---------	----------

14. If you ride a horse for transportation, what are the key destinations you would like to ride to in the Moapa Valley, i.e. Sugars or high school? (Please list all that apply.)

Survey questions for those interested in <u>ATV/OHV/Motorcycles</u> activities in Moapa Valley

1.	. How many off-highway vehicles (OHV/ATV/Motorcycles) do you own?				
2.	. What types of OHV's do you ride? (Please circle all that apply)				
	ATV Motorcycle Sand/Dune Buggy or similar Other (please list)				
3.	How do you access off-street trails most often?				
	Depart directly from your home Trailer to a site				
4.	Considering where you like to ride, do you have to cross Moapa Valley Blvd during that ride? Yes No				
5.	Where are your favorite places to ride? Please provide specific route information (i.e. destinations, street names Precise directions are most helpful.				
6.	When thinking of your usual ride, what is the duration of your average ride?				
	less than 1 hour1 - 2 hours 3 – 4 hours more than 4 hours				
7.	When thinking of your ideal ride, what would the duration of your ideal ride be?				
	less than 1 hour1 - 2 hours 3 – 4 hours more than 4 hours				
8.	When thinking of your usual ride, what is the distance you usually cover when riding?				
	ride in an arena less than 3 miles $3-6$ miles $6-10$ miles more than 10 miles				
9.	If OHV trails were developed in Moapa Valley, how likely is it that you would use the trails?				
	Likely somewhat likely somewhat unlikely unlikely not sure				
10). If you are unsure or unlikely to use designated OHV trails, please explain why you wouldn't use the trails?				
11	L. For the most part, the land that you bike on is Public Private Not sure				
	2. If you ride an OHV for transportation, what are the key destinations you would like to ride to in the Moapa Valle e. Sugars or Maverik? (Please list all that apply.)				



Management and Maintenance Strategies

Management Responsibilities

Clark County will manage the Moapa Valley Trail System. Clark County has a full service Park and Recreation Department and is experienced in managing public parks, trails and facilities. Established management policies and practices will apply to the Moapa Valley Trail system.

The following recommendations pertain to an asphalt trail surface with crusher fine shoulders. As mentioned previously, concrete is another option to consider for the trail surface and should be further explored during the design phase.

Trail Maintenance

Effective trail maintenance is critical to the overall success and safety of any trail system. Maintenance activities typically include: pavement stabilization, landscape maintenance, facility upkeep, sign replacement, litter removal and painting. A successful maintenance program requires continuity and often involves a high level of citizen participation. Routine maintenance on a year-round basis will not only improve trail safety, but will also prolong the life of the trail. The benefits of a good maintenance program are far-reaching, including:

- A high standard of maintenance is an effective advertisement to promote the trail as a local and regional recreational resource.
- Good maintenance can be an effective deterrent to vandalism, litter, and encroachments.
- A regular maintenance routine is necessary to preserve positive public relations between the adjacent land owners and managing agency.
- Good maintenance can make enforcement of regulations on the trail more efficient. Local clubs and interest groups will take pride in "their" trail and will be more apt to assist in protection of the trail.
- A proactive maintenance policy will help improve safety along the trail.

Ongoing trail maintenance likely includes some, if not all, of the following activities:

Vegetation

In general, visibility between plantings at trailside should be maintained so as to avoid creating the feeling of an enclosed space. This will also give trail users good, clear views of their surroundings, which enhances the aesthetic experience of trail users. Under-story vegetation within the trail right-of-way should not be allowed to grow higher than 36 inches. Trees species selection and placement should be made which minimize vegetative litter on the trail as well as root uplifting of pavement. Vertical clearance along the trail should be periodically checked, and any overhanging branches over the trail should be pruned to a minimum vertical clearance of 10 feet (12 feet for equestrians).

Surfacing

Asphalt is the recommended surface material for much of the Moapa Valley Trail system. Cracks, ruts and water damage will need to repair periodically.

Where drainage problems exist along the trail, ditches and drainage structures will need to be kept clear of debris to prevent wash outs along the trail and maintain positive drainage flow. Checks for erosion along the trail should be made during the wet season, and immediately after any storm that brings flooding to the local area.

The trail surface should be kept free of debris, especially broken glass and other sharp objects, loose gravel, leaves and stray branches. Trail surfaces should be swept periodically. Soft shoulders should be well maintained to maximize their usability.

Pest and Vegetation Management

Basic measures should be taken to protect the trail investment. This includes a bi-annual clearing along both sides of the trail to prevent invasion of plants into the pavement and shoulder areas. The recommended time of year for clearing is fall and spring. Wherever possible, vegetation control should be accomplished by mechanical means or hand labor. Some species may require spot application of state-approved herbicide.

Litter and Illegal Dumping

Staff or volunteers should remove litter along the trail. Litter receptacles should be placed at access points such as trailheads.

Illegal dumping should be controlled by vehicle barriers, regulatory signage and fines as much as possible. When it does occur, it should be removed as soon as possible in order to prevent further dumping. Neighborhood volunteers, friends groups, alternative community service crews and inmate labor should be considered in addition to maintenance staff.

Signage

Signs should be repaired or replaced along the trail on an as-needed basis.


Flooding

Portions of trail are proposed along the Muddy River and thus are subject to periodic flooding. Debris accumulated on the trail surface should be removed after each recession of water. Debris should be periodically removed from the waterway under any bridge structure.

The Table below summarizes maintenance recommendations for the Moapa Valley Trail System:

Maintenance Task	Suggested Frequency
Inspections	Seasonal – at both beginning and end of summer
Sign repair/replacement	1-3 years
Site furnishings; replace damaged components	As needed
Fencing repair	Inspect monthly for holes and damage, repair immediately
Pavement markings replacement	1-3 years
Pavement sweeping/blowing	As needed; before high use season
Pavement sealing; pothole repair	5-15 years
Lighting repair	Annually
Introduced tree and shrub plantings, trimming	1-3 years
Shrub/tree irrigation for introduced planting areas	Weekly during summer months until plants are established
Shoulder plant trimming (weeds, trees, branches)	Bi-annual (Fall or Spring)
Major damage response (fallen trees, washouts, flooding)	As needed
Culvert inspection	Before rainy season; after major storms
Maintaining culvert inlets	Inspect before onset of wet season
Waterbar maintenance (earthen trails)	Annually
Trash disposal	Weekly during high use; twice monthly during low use
Litter pick-up	Weekly during high use; twice monthly during low use
Graffiti removal	Weekly; as needed

Typical maintenance vehicles for the trail will be light pick-up trucks and occasionally heavy dump trucks and tractors. A mechanical sweeper is recommended to keep the trail clear of loose gravel and other debris. Care should be taken when operating heavier equipment on the trail to warn trail users and to avoid breaking the edge of the trail surface.



Permitting Requirements

The following permits may be necessary before constructing any trails as part of the Moapa Valley Trail Plan:

Dust Control Permit

Clark County Permits **Category:**

Clark County Department of Air Quality Management (DAQM), 500 S. Grand Central Pkwy, P.O. Box 551776, Las **Issuing Agency:**

Vegas, NV 89155-1776

Contact: Brenda Williams, Public Information Coordinator, Office: 702-455-4883 Fax: 702-383-9994

In accordance with DAQM Regulations, a dust control permit is required for any grading or other land-disturbance **Regulated Activity:**

activities within Clark County.

This permit is required for construction activity in Clark County impacting greater than 0.5 acre or 100 linear feet of **Prerequisite(s):**

trench. Also must display sign per 17.5.1.6 DAQM regulations. An application form, project location map, and dust

mitigation plan are required for submittal.

Processing Time: 7 days

Fees: \$132.00 per disturbed acre

Submittal: Application, location map, and dust mitigation plan

When To Submit: Construction phase

Who Submits: Contractor Who Receives: Contractor

URL(s): http://www.accessclarkcounty.com/depts/dagem/aq/Pages/permits_dust.aspx

Encroachment Permit

Category: Clark County Permits

Clark County Department of Public Works Community Development Division, 500 S. Grand Central Parkway, P.O. Box **Issuing Agency:**

554000, Las Vegas, NV 89155-4000 General Number: 702-455-6000

Dave Betley: Office: 702-455-4808 Dennis Lemoine, P.E. Office: 702-455-6146 Mel Brown Office: 702-455-0304 Or **Contact:**

Art Alvarez Assistant Manager Office: 702-455-4619

Regulated Activity: Activity within Clark County ROW.

Construction activity within Clark County ROW. Submit 100 percent drawings. Required prior to encroachment. A Prerequisite(s):

traffic control plan also needs to be approved and submitted with the application.

Processing Time: 30 days

Fees: Application Fee \$75 Inspection Fee 4.375 percent of the estimated cost of work or \$225 which ever is greater

Submittal: 100 percent design with application and a traffic control plan

When To Submit: Design phase Who Submits: Project proponent Who Receives: Project proponent

URL(s): http://dsnet.co.clark.nv.us/dsweb/civil engineering/forms/encroach permit app.pdf

http://dsnet.co.clark.nv.us/dsweb/civil engineering/forms/encroachment map.pdf

Grading Permit

Category: Clark County Permits

Issuing Agency: Clark County Department of Building, 500 S. Grand Central Parkway, Las Vegas, NV 89155

Contact: Dean Freidli Assistant Director Office: 702-455-3030 Fax: 702-455-5810 Contact: Ron Lynn Office: 702-455-

Contact: 3000 Fax: 702-221-0630 NOTE: All Community Development review and permits are required prior to issuing any

Building Department Permits

Regulated

Activity: Required for site grading and activity within the jurisdiction of Clark County, NV.

Prerequisite(s): Soils report must be approved. Community Development Division review and permits are required before issuing any

Building Department permits.

Processing Time: 60 days

Fees: To be determined based on the Administrative Code

Submittal: Design Phase: 100 percent design, Construction Phase: Application and Soils Review

When To Submit: Design phase, Construction phase

Who Submits: Design Phase: Project proponent, Construction Phase: Project proponent

Who Receives: Design Phase: Project proponent, Construction Phase: Contractor

URL(s): http://dsnet.co.clark.nv.us/dsweb/civil_forms.html

http://dsnet.co.clark.nv.us/dsweb/civil_engineering/forms/grading_review_cklist.pdf

Landscape Certification for Grading and Earthwork

Category: Clark County Permits

Issuing Agency: Clark County Department of Building, 500 S. Grand Central Parkway, Las Vegas, NV 89155

Contact: Dean Freidli Assistant Director Office: 702-455-3030 Fax: 702-455-5810 Contact: Ron Lynn Office: 702-455-

3000 Fax: 702-221-0630 NOTE: All Community Development review and permits are required prior to issuing any

Building Department Permits

Regulated Certify that landscape materials have been installed in accordance with Clark County Design Manual (Ch. 6 and

Activity: Appendix B).

Prerequisite(s): Certification that landscape materials are in accordance with regulations and requirements.

Processing Time: 14 to 60 days

Fees: None

Contact:

Submittal: Certification

When To Submit: Construction phase

Who Submits: Project proponent/Contractor
Who Receives: Project proponent/Contractor

URL(s): http://www.accessclarkcounty.com/depts/dagem/aq/Documents/LandscapeSupplyRockStockpiles.pdf

Off-Site Construction Permit

Category: Clark County Permits

Clark County Department of Public Works Community Development Division, 500 S. Grand Central Parkway, P.O. Box **Issuing Agency:**

554000, Las Vegas, NV 89155-4000 General Number: 702-455-6000

Dave Betley: Office: 702-455-4808 Dennis Lemoine, P.E. Office: 702-455-6146 Mel Brown Office: 702-455-0304 Or **Contact:**

Art Alvare Assistant Manager Office: 702-455-4619

Regulated Activity: Activity within Clark County ROW.

Prerequisite(s): All off-site improvements within Clark County ROW. Requires 100 percent design drawings.

Processing Time: 1 to 3 weeks

Percent of bond. First \$28,750 is \$300 or 4.375 percent, whichever is greater, next \$86, \$250 is 3.5 percent, over Fees:

\$115,000 is 1.75 percent.

Submittal: 100 percent design with application

When To Submit: Design phase

Who Submits: Project proponent

Who Receives: Project proponent

URL(s): http://dsnet.co.clark.nv.us/dsweb/index.html

Soils Report Submittal

Category: Clark County Permits

Clark County Department of Building, 500 S. Grand Central Parkway, Las Vegas, NV 89155 **Issuing Agency:**

Contact: Dean Freidli Assistant Director Office: 702-455-3030 Fax: 702-455-5810 Contact: Ron Lynn Office: 702-

Contact: 455-3000 Fax: 702-221-0630 NOTE: All Community Development review and permits are required prior to issuing

any Building Department Permits

Regulated Activity: Soils associated with on-site construction activity (Required for Grading Permit).

Prerequisite(s): Application submitted with Grading Permit application.

Processing Time: 14 to 60 days

Fees:

None

Submittal: 100 percent design with grading permit application

When To Submit: Design phase

Who Submits: Project proponent Who Receives: Project proponent

URL(s): http://dsnet.co.clark.nv.us/dsweb/index.html

http://dsnet.co.clark.nv.us/dsweb/building_services/tech_guides/tg19.pdf

Traffic Barricade Plan Approval

Category: Clark County Permits

Issuing Agency: Clark County Department of Public Works Traffic Operations 5821 E. Flamingo Road, Las Vegas, NV 89122

Contact: Herbert L. Arnold P.E. Chief of Traffic engineering Office: 702-455-6100

Regulated Activity: Impacts to Traffic Access and/or Circulation in Clark County ROW.

Traffic Barricade Plan associated with construction activity or discharge activity impacting Clark County ROW. Not **Prerequisite(s):**

required prior to issuing Encroachment and Off-Site Permits except for Encroachment Permit for Discharge of Water.

Processing Time: Land Closure: 7 days, Road Closure: 14 to 30 days

Fees: No fees

Submittal: Application and Traffic Barricade Plan

When To Submit: Construction phase

Who Submits: Contractor

Who Receives: Contractor

URL(s): http://dsnet.co.clark.nv.us/dsweb/civil_engineering/forms/traffic_control_app.pdf

NEPA Decision Document (Categorical Exclusion, FONSI or ROD)

Federal Permits Category:

United States Bureau of Reclamation (USBR) Lower Colorado Region, P.O. Box 61470, Boulder City, NV, 89006-**Issuing Agency:**

1470

Contact: Joe Liebhauser, Director of the Resources Management Office Office: 702-293-8147 Fax: 702-293-8106

Regulated Activity: Proposed alignment across USBR land or in USBR ROW requires NEPA compliance.

Agency coordination is required for all NEPA processes and documentation. Public involvement is required for some Prerequisite(s):

EAs and for all EISs.

Tiered EA- approximately 1 to 3 months for preparation and agency coordination. Longer for more complex projects. **Processing Time:**

EA- approximately 6 to 8 months for preparation and agency coordination. Longer for more complex projects. EIS-

approximately 12 to 18 months for preparation and agency coordination. Longer for more complex projects.

Fees: Project specific

Submittal: NFPA Document

When To Submit: Design phase

Who Submits: Project proponent Who Receives: Project proponent

URL(s): http://www.usbr.gov/pmts/economics/guide/nepa.html **NDOT ROW Encroachment Permit**

Category: Nevada State Permits

Issuing Agency: Nevada Department of Transportation (NDOT), District I, PO Box 170, 123 E Washington Ave, Las Vegas, NV 89125

Contact: Rudye Lucero, Supervisor 3, associate engineer Office: 702-671-6610 Fax: 702-385-6511

Regulated Activity: NDOT requires this permit for construction activities within the NDOT ROW.

NDOT must be notified early in the design phase. The application is due when 90 percent of the design is complete prior to occupancy. One application package is required for the encroachment of each separate NDOT roadway ROW.

Prerequisite(s): Each application package must include a NAC 408 compliance letter, design sheets of affected NDOT ROW, and a component that addresses NDOT pavement replacement, if applicable. Obtain prior to construction activity in NDOT

ROW

Processing Time: 14 to 60 days (or longer depending on scope of work)

Fees: \$600.00 per application

Submittal: Design phase: 100 percent design; Construction phase: Application package

When To Submit: Design phase and Construction phase

Who Submits: Design phase: Project proponent; Construction phase: Contractor

Who Receives: Design phase: Project proponent; Construction phase: Contractor

URL(s): http://www.nevadadot.com/business/forms/pdfs/ROW_RightOfWayOccupancyPermit.pdf

http://www.nevadadot.com/business/forms/pdfs/ROW_DrainageInformationForm.pdf http://www.nevadadot.com/business/forms/pdfs/ROW_DrainageTermsConditions.pdf

Traffic Barricade Plan Approval

Category: Nevada State Permits

Issuing Agency: NDOT, District I, PO Box 170, 123 E Washington Ave, Las Vegas, NV 89125

Contact: Harvey Traffic Engineer Technician, Office: 702-385-6516

Regulated Activity: The NDOT ROW Encroachment Permit requires the Contractor to submit a Traffic Barricade Plan.

Prerequisite(s): The Traffic Barricade Plan must be submitted prior to the start of construction.

Processing Time: 16 to 30 days (or longer depending on scope of work)

Fees: None

Submittal: Traffic Barricade Plan

When To Submit: Construction phase

Who Submits: Contractor

Who Receives: Contractor

URL(s): http://www.nevadadot.com/

http://www.nevadadot.com/business/forms/

Written Approval

Nevada State Permits **Category:**

Issuing Agency: Nevada Department of Wildlife, 4747 West Vegas Drive, Las Vegas, NV 89108

Contact: Brad Hardenbrook, Permit Compliance Office: 702-486-5127, Fax: 702-486-5133

Disturbance of wildlife and/or wildlife habitat for the entire project pursuant to Nevada Revised Statute (NRS) 503.597 **Regulated Activity:**

and applicable Nevada Administrative Code (NAC) Not specific to endangered species.

Written approval is necessary prior to handling any wildlife as defined by the State of Nevada for the purpose of Prerequisite(s):

removing out of harms way. A survey for state-listed species within the project area is required. Other information

required includes project alignment, area of disturbance, and the state-listed species to be disturbed.

Processing Time: 30 days of receipt of a written request

Fees: None

Submittal: Written request

When To Submit: Design phase

Who Submits: Project proponent

Who Receives: Project proponent

URL(s): http://www.ndow.org/law/regs/

http://www.leg.state.nv.us/NAC/NAC-503.html#NAC503Sec005

NPDES General Stormwater Permit for Construction

Category: Nevada State Permits

Issuing Agency: NDEP Bureau of Water Pollution Control 901S Stewart St., Suite 4001, Carson City, NV 89701-5249

Contact: Cliff Lawson, Stormwater Coordinator Office: 775-687-4670 Fax: 775-687-9448

Activity that will disturb 1 acre or greater, and will discharge storm water runoff from the construction site into a **Regulated Activity:**

municipal separate storm water sewer system, or "waters of the US" as defined by Section 404 of the CWA.

Permit issuance is required prior to construction/discharge activities. Preparation of SWPPP is required. Upon project Prerequisite(s):

completion, submit a Notice of Termination (NOT).

Processing Time: 48 hours from receipt of the NOI

Fees: \$200.00 filing fee and \$200.00 annual fee. Permit fee is project specific

Submittal: NOI and SWPPP

When To Submit: Construction phase

Who Submits: Contractor Who Receives: Contractor

URL(s): http://ndep.nv.gov/bwpc/storm01.htm

http://www.epa.gov/npdes/pubs/dmr.pdf

http://ndep.nv.gov/bwpc/ConstructionNOI/signin.aspx

Environmental Access and Occupancy Permit for Railroad ROW

Category: Utility Services Permits\Coordination

1.) Union Pacific Railroad (UPRR), Contract and Real Estate Department, 1416 Dodge Street, Room 1100, Omaha, **Issuing Agency:**

NE 68179-1100 2.) 1800 Farnham St, Omaha NE 68102

Contact: John Devish Manager of Contracts Office: 402-544-8563

Regulated Activity: Surveys or activities requiring access to a UPRR ROW.

Submit application form and fee for temporary access. Coordination with UPRR would be required if the project Prerequisite(s):

results in UPRR ROW encroachment.

Processing Time: Environment Survey Access: 30 days for agreement

Fees: \$545 application fee and \$1,500 for ROE fee plus cost for a flag person if needed.

Submittal: Application and fee

When To Submit: Design phase

Who Submits: Project proponent Who Receives: Project proponent

URL(s): http://www.uprr.com/reus/encroach/procedur.shtml

Contractor's Right-of-Entry Agreement

Category: Utility Services Permits\Coordination

1.) Union Pacific Railroad (UPRR), Contract and Real Estate Department, 1416 Dodge Street, Room 1100, Omaha, **Issuing Agency:**

NE 68179-1100 2.) 1800 Farnham St, Omaha NE 68102

Contact: John Devish Manager of Contracts Office: 402-544-8563

Regulated Activity: Construction activities within UPRR easements or ROW.

UPRR and Project proponent negotiate agreement. Agreement signed and submitted by Project proponent. Project Prerequisite(s):

proponent and/or contractor submits certificate of insurance and fee payment.

Processing Time: 10 day notification prior to survey or construction activities in UPRR ROW.

Fees: \$500.00

Submittal: Agreement, certificate of insurance, and fee

When To Submit: Construction phase

Who Submits: Contractor Who Receives: Contractor

URL(s): http://www.uprr.com/reus/encroach/encguide.shtml **Pipeline Crossing Agreement**

Utility Services Permits\Coordination **Category:**

1.) Union Pacific Railroad (UPRR), Contract and Real Estate Department, 1416 Dodge Street, Room 1100, Omaha, **Issuing Agency:**

NE 68179-1100 2.) 1800 Farnham St, Omaha NE 68102

John Devish Manager of Contracts Office: 402-544-8563 **Contact:**

Regulated Activity: Activities crossing the UPRR ROW.

UPRR and Project proponent negotiate agreement. Agreement must be signed by Project proponent General Manager Prerequisite(s):

and submitted by Project proponent to UPRR.

Permitting a Crossing: 30 to 45 days. Permitting Parallel Encroachment: 90 to 120 days **Processing Time:**

Fees: To Be Determined by UPRR

Submittal: Agreement Project

When To Submit: Design phase

Who Submits: Project proponent Who Receives: Project proponent

URL(s): http://www.uprr.com/reus/encroach/encguide.shtml

Drainage and Waterway Encroachment

Utility Services Permits\Coordination **Category:**

1.) Union Pacific Railroad (UPRR), Contract and Real Estate Department, 1416 Dodge Street, Room 1100, Omaha, **Issuing Agency:**

NE 68179-1100 2.) 1800 Farnham St, Omaha NE 68103

Contact: John Devish Manager of Contracts Office: 402-544-8563

Regulated Activity: Drainage Modifications within a UPRR ROW

Engineering plans completed in accordance with the UPRR Drainage and Waterway Encroachment Planning Guide

Prerequisite(s): and Construction Procedures and a hydrology study according to the UPRR Drainage and Waterway Hydrology Study

Guide

Processing Time: Approximately 30 days - notification prior to survey or construction activities in UPRR ROW required.

Fees: \$1,055 application fee

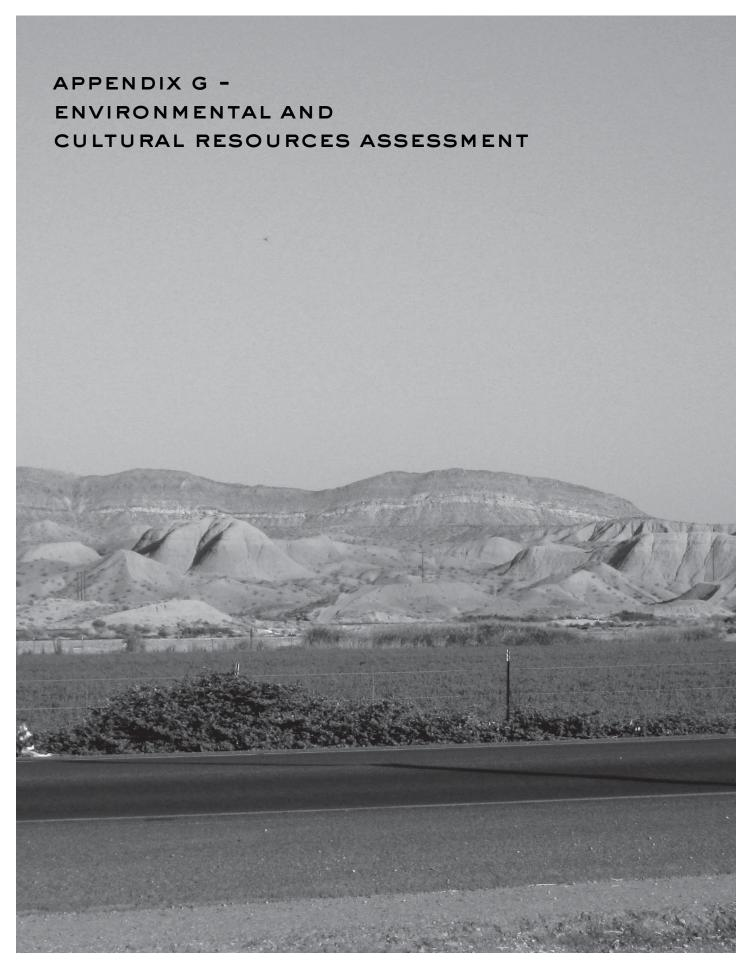
Submittal: Application, agreement, Hydrology Study, design drawings

When To Submit: Construction phase

Who Submits: Project proponent

Who Receives: Project proponent

URL(s): http://www.uprr.com/reus/drainage/procedur.shtml



Moapa Valley Trails Study Pre-Design Existing Data Review Pertaining to Environmental and Cultural Resources of the Moapa Valley Located in Clark County, Nevada

HRC Report 2009-01-P

Submitted to: Alta Planning and Design

By
Diane L. Winslow and Jeffrey R. Wedding
Of the
Cultural Resources Program,
Harry Reid Center for Environmental Studies
University of Nevada, Las Vegas

And
Alex L. Heindl
Of
Desert WalkAbouts, Inc.

TABLE OF CONTENTS

NAME OF COMMENTAL AND ADDRESS OF THE OFFICE	_
INTRODUCTION AND PROJECT DESCRIPTION	1
THE ENVIRONMENTAL BACKGROUND OF THE STUDY AREA	1
Physiography, Geology and Soils	1
Water Resources	4
Modern Climate	4
Wildlife and Vegetation	5
Paleoenvironment	6
The Pleistocene	6
The Pleistocene/Holocene Transition	7
THE CULTURAL BACKGROUND OF THE STUDY AREA	7
Prehistoric Culture History in Southern Nevada	8
Paleoindian	8
Early Archaic	10
· · · · · · · · · · · · · · · · · · ·	
Middle Archaic	10
Late Archaic	11
Protohistoric	12
Ethnohistoric	13
The Ancestral Puebloan (Virgin Branch Anasazi) in Greater Detail	13
Basketmaker I	13
Basketmaker II, ?300 B.C. to A.D. 400	13
Basketmaker III, A. D. 400-800	14
Pueblo I, A.D. 800-1000	15
Early Pueblo II, A.D. 1000-1050	15
Late Pueblo II, A.D. 1050-1150	16
Early Pueblo III, A.D. 1150-1225	16
The Southern Paiute in Greater Detail	16
The Historic Period in Southern Nevada	18
Introduction	18
Early Explorers, Trails, and Automobile Roads	18
The Old Spanish Trail	18
Fremont's Expedition	19
The Mormon Road	20
The Arrowhead Trail and Early Automobile Roads	20
Settlement	20
Mormons of the Muddy Mission	22
· ·	
European-American Resettlement	25
Agriculture and Open Range Ranching in the Moapa Valley	25
The State Experiment Farm	28
Ranching	30
Development of Irrigation	31
Mining	33
Non Metallic Resources	33
<u>Salt</u>	33
Gypsum Mining	34
Silica Sand Mining	37
Spartan Silica Co.	38
Nevada Silica Sand Co.	38
Borates	39
Pracious Motals	41

Exploration for Oil, Copper, Gold and Silver	41
Railroad Service in the Valley	42
St. Thomas Branch	43
Civilian Conservation Corp Activities in the Moapa Valley	44
The Movie Industry	47
Development of Valley of Fire State Park	50
EXISTING DATA REVIEW	54
Environmental Data	54
Cultural Resource Data	55
PERCEIVED POSSIBLE IMPACTS AND SUMMARY RECOMMENDATIONS	58
Pre-Project Assessment of Possible Impacts to Local Biological Communities	58
Pre-Project Environmental Recommendations	58
Pre-Project Assessment of Possible Impacts to Cultural Resources	58
Pre-Project Cultural Resources Recommendations	59
REFERENCES	62
LIST OF MAPS	
Map 1. General Project Area.	2
Map 2. Cultural Resources Sensitivity Map.	57
LIST OF TABLES	
Table 1. Means and Extremes of Climate in the Moapa Valley, a Climatological Summary	
of Temperatures Celsius (1906-1999) and Mean Monthly Precipitation.	5
Table 2. Select Chronologic Sequences for Southern Nevada.	9
Table 3. At risk taxa known or considered likely to reside with the general project area	
of the proposed Moapa Valley Trail, Clark County, Nevada (NNHP 2009).	55
Table 4. Number and Types of Previously Reported Cultural Resources Identified	
Within the Moapa Valley Trails Study Area.	56

INTRODUCTION AND PROJECT DESCRIPTION

In March 2009, at the request of Alta Planning and Design, the Cultural Resources Program of the Harry Reid Center for Environmental Studies (HRC) (located at the University of Nevada, Las Vegas), conducted an existing archaeological data review and literature search in support of the Moapa Valley Trails Study. HRC further consulted with Desert WalkAbouts, Inc., to conduct an existing environmental and biological data review. The project involves the conceptual planning of hard and soft surface shared-use trails within the Moapa Valley, Clark County, Nevada; including trails within the rural towns of Logandale and Overton and shared-use and off-highway vehicle trail connections to surrounding public lands. The Project also includes the conceptual planning of a trailhead near the county fair grounds in Logandale. The Moapa Valley Trails Study area is generally located in Sections 15, 21, 22, 23, 25, 26, 27, 34, 35, and 36 of Township 15S, Range 67E; Sections 1, 2, 3, 11, 12, 13 and 34 of Township 16S, Range 67E; and Sections 7, 18, 19 and 30 of Township 16S, Range 68E as illustrated on the Overton, Nevada (1983); Overton NW, Nevada (1983); and Valley of Fire East, Nevada (1983), USGS 7.5' Topographic quadrangles. The boundary of the current project area is shown on Map 1.

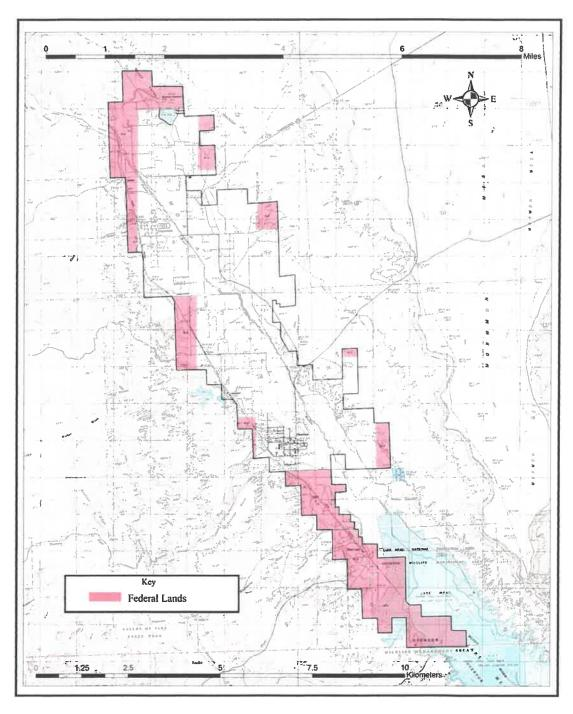
Cities and towns in Clark County are planning and constructing trail systems to provide linear recreational open spaces within urban areas. Funding for building the trails is primarily provided through the Southern Nevada Public Lands Management Act (SNPLMA). Clark County adopted a Trails Element to the Clark County Comprehensive Plan on October 10, 2005. The Trails Element Policies guide the development of a variety of trail systems within Clark County. Trails staff with the Department of Air Quality and Environmental Management (DAQEM), are responsible for the planning and implementation of off-street trails and trail systems.

THE ENVIRONMENTAL BACKGROUND OF THE STUDY AREA

This section focuses on the natural environment of the lands within and adjacent to the current study area. This discussion is two-fold. The first need is to establish the natural setting itself, including a brief review of the physiography, geology, soils, climate, paleoenvironment, water resources, and biotic communities of the Moapa Valley. This environmental discussion will be pertinent to the Cultural Background section that follows, as the environment has influenced cultural development, and sometimes required adaptation by the various people inhabiting the valley through time.

Physiography, Geology and Soils

The study area encompasses much of the Moapa Valley, which lies within the Basin and Range Province of the western United States. The Basin and Range Province encompasses approximately 300,000 square miles; extending from the southwest corner of Oregon, throughout virtually all of Nevada, western Utah, southeastern California, southern and northwestern Arizona, southwestern New Mexico, and the southwestern corner of Texas (Hunt 1967). This province is generally characterized by parallel, narrow, north-south trending mountain ranges separated by valleys or basins that are more structural rather than erosional in nature.



Map 1. General Project Area.

The Basin and Range Province can be divided into a number of smaller units based primarily on climate and biota: the Great Basin, the Mojave Desert, the Sonoran Desert, and Chihuahua Desert. The boundaries between these smaller units are sometimes indistinct, or overlap. For instance, physiographically the Moapa Valley Trails study area lies within the Great Basin. However, biotically and climatically the project area most resembles the Mojave Desert. Furthermore, the Great Basin (which comprises nearly half of the Basin and Range Province) variously has four different definitions. The most common is the hydrographic Great Basin; that region of the arid west which drains internally. The project area lies just east of the boundary by this definition. The physiographic Great Basin includes the full extent of the linear mountain ranges and adjacent valleys, not just those portions which drain internally. This shifts the Great Basin boundary to the east, encompassing the project area and reducing the boundary into California. The floristic Great Basin based on the spatial extent of a distinct assemblage of plants. The Great Basin boundary thus shifts north of the project area and extends more prominently into southeastern Oregon and southern Idaho. Finally, the ethnographic Great Basin is based on the area in the region occupied by Native American groups at the time of contact with Euro-Americans. This is the most arbitrary boundary based on the mobility of many of the Native American groups within the Basin and Range Province. Thus, when discussing the natural environment of the project area all of these definitions have some use.

Major physiographic features of the study area include: the North Muddy Mountains, the Black Mountains, the Virgin Mountains, the Virgin Valley, and the Muddy River. Other prominent landmarks include Mormon Mesa and the Colorado River. The mountain ranges are geologically complex, consisting of carbonate and noncarbonate rocks that are folded and faulted. The mountains west of the Moapa Valley, the North Muddy Mountains and Black Mountains, are relatively low ranges with highest peaks near 3,500 feet (1,050 meters) above mean sea level (AMSL). To the south and east of the Virgin Valley are the Virgin Mountains, a higher range with peaks rising well over 5,000 feet (1,400 meters) AMSL. The carbonate rocks of these ranges are primarily of Cambrian to Triassic limestones and dolomites (Longwell, et al. 1963). carbonate rocks are susceptible to solution weathering that allows for the movement of water from the mountain ranges to the neighboring basins. Conversely the These noncarbonated rocks noncarbonated rocks are far less permeable. characteristically volcanic tuffs, gneiss, granite, sandstone and schists of Precambrian to Tertiary age (Longwell, et al. 1963). The interface between the mountain ranges and the basin floors is in the form of alluvial aprons. These formations consist of multiple piedmont surfaces and coalescing fans adjoin at the mountains that grade down as multiple fans into the valley floors.

Soils in the Great Basin are generally either Gray Desert Soils or Red Desert Soils, occurring primarily on gravel fans and pediments. Alluvial soils are present along the major waterways. Soils in the region are generally low in organic material, slightly acidic to alkaline, and have calcium carbonate accumulations in the upper 2 meters of development (Longwell, et al. 1963). Cementation of the calcium carbonate formations and similar silica actions form hardpans commonly referred to as caliche. Specific to the study area, two primary soil groups occur. The first consists of alluvial soils prominent in the Moapa and Virgin Valleys. These soils are formed in silty, loamy, sandy, and

clayey alluvium that is derived from multiple geological rock formations and deposited by water and wind. The second group of soils is well-drained, formed loamy or sandy basin fill, and derived largely from limestone, sandstone and quartzite (Longwell, *et al.* 1963). Again, deposition of the parent material is of either aeolian or fluvial origin. Gravel and stones occur with soils in some areas.

Desert pavement is a surface deposit characteristic of the Basin and Range Province. The deposit is comprised of a smooth surface of gravels or pebbles that overlies silts and occasionally loams. The surface is generally just a single layer of these small cobbles. Desert pavements are often covered by dark patina referred to as desert varnish.

Water Resources

As a valuable resource in the dry desert environment of southern Nevada, the Muddy River traverses the center of the study area. It must have appeared as an oasis to prehistoric and historic peoples entering its confluences, and the floral and fauna along its course. The Muddy River originates from a series of warm springs near the town of Moapa, Nevada. From there it flows in a southeasterly direction through the valley, creating a braided stream pattern (Longwell 1949). The Moapa Valley is a relatively flat landform having an east-west axis that slopes gently down from north to south.

Two principal washes flow into the Muddy River; the California Wash enters from a north-northeasterly direction out of Dry Lake Valley, and Meadow Valley Wash has its origination further north, joining the river near the town of Glendale. Prior to Hoover Dam construction the Muddy River flowed for approximately 21.7 miles (35 kilometers) before emptying into the Virgin River just south of Mormon Mesa (Altschul and Fairley 1989; Ezzo 1996). Lush vegetation is present within many canyons found along the perimeters of the valley, suggesting that other ephemeral or seasonal spring or seep water sources are likely present. Many bedrock formations in the valley contain natural eroded tanks or tinajas which fill with water during times of precipitation. These natural tanks would fill during heavy rains, providing excellent seasonal water sources for the area.

Modern Climate

Typical of the southern Great Basin, the region has four well-defined seasons. Summers are hot with daily temperatures reaching 100+ degrees Fahrenheit. Winters are mild and short with average temperatures expected in the low 40's. Occasionally winter temperatures may fall below freezing. The prevailing wind direction is from the west with wind velocity ranging between four and six miles per hour. Northwest winds are usually the most severe during the winter and spring months. These are associated with cold fronts in the late fall, winter and spring transition. Mean annual precipitation for the project area is 13.5 centimeters (5.3 inches)(See Table 1)(Sagmiller 1998). Summer precipitation generally occurs because of storm movement originating in the Gulf of California or the Gulf of Mexico. "The summer months bring violent thunder storms which form quickly and deliver their rain in sudden showers, causing occasional local flooding" (Longwell 1965:8). In the five summer months, May through September, the region receives 25 percent of the annual precipitation. Most of this comes during July and August from a few short-duration high-intensity storms. Roughly 50 percent of the

annual precipitation occurs during the winter months, December through February (Sagmiller 1998).

Table 1. Means and Extremes of Climate in the Moapa Valley, a Climatological Summary of

Month	Daily Max. Mean Temp. (C)	Daily Min. Mean Temp. (C)	Monthly Mean Temp. (C)	Mean No. Days 32.2 (C) and Above	Mean No. Days 0 (C) and Below	Mean Monthly Precip. (Cm)
January	14.9	-0.4	7.2	0	18	1.6
February	18.6	2.4	01.5	0	8	1.6
March	21.5	4.9	13.2	0	3	2.1
April	26.3	7.8	17.1	4	0	0.3
May	31.6	12.5	22.1	16	0	0.7
June	37.8	16.6	27.3	27	0	0.2
July	40.6	20.6	30.6	29	0	1.2
August	39.2	19.9	29.6	28	0	1.4
September	35.6	16.3	26	24	0	0.9
October	28.8	9.5	19.1	0	0	1
November	20.6	3.5	12.1	0	6	1
December	15.4	-0.6	7.4	0	19	1.1
Year Total	27.6	9	18.5	137	54	13.5

Table adapted from Sagmiller 1998: Table 1; 63.

Wildlife and Vegetation

Undeveloped portions of the landscape through which the Moapa Valley Trail will eventually cross are largely characterized by elements of the Mojave Desert ecosystem. Creosote bush (*Larrea tridentata*) and white bursage (*Ambrosia dumosa*) typically dominate local vegetative communities. These Mojave hallmarks, however, are often supplanted by various saltbrush species, typically four-wing saltbrush (*Atriplex canescens*) and/or quail-bush (*A. lentiformis*) in areas where water tables are higher or soil-salt concentrations limit creosote and bursage viability.

Riparian corridors along the Muddy River channel are frequently dominated by dense stands of non-native salt cedar or tamarisk (*Tamarix ramosissima*). Once established, this species crowds out most other plants.

Developed parts of the Valley support a variety of mostly non-native agricultural species, all of which must be sustained by artificial irrigation.

Local desert mammal assemblages typically support a few large and numerous smaller species. Desert bighorn sheep (*Ovis canadensis*) are the largest native herbivores. Coyote (*Canis latrans*) and the occasional bobcat (*Lynx rufus*) dominate the large carnivore groups. A variety of other species, including desert kit fox (*Vulpes macrotis*), raccoon (*Procyon lotor*), badger (*Taxidea taxus*), various bats (Order Chiroptera) and numerous rodents (Order Rodentia) essentially rounds out the mammalian community.

Native avifauna is both varied and plentiful – particularly during spring and fall migrations. Both golden (*Aquila chryseatos*) and bald (*Haliaeetus leucocephalus*) eagles occur here, along with a variety of hawks, owls, waterfowl, shorebirds and a vast array of both passerine and non-passerine species.

A variety of native and introduced fish species occupy Lake Mead and its tributary streams. One State-protected fish species (Virgin River chub, *Gila seminuda*) occurs in the Muddy River.

Reptiles are reasonably commonplace in this region. Included within the local assemblage are the State-protected Gila monster (*Heloderma suspectum*) and federally listed (*Threatened*) desert tortoise (*Gopherus agassizii*). Three rattlesnake species and perhaps a dozen harmless serpent varieties may be found here. Lizards, particularly side-blotched (*Uta stansburiana*), zebra-tailed (*Callisaurus draconoides*), western whiptail (*Aspidosceles tigris*) and desert spiny (*Sceloporus magister*) are frequently seen.

Amphibians are not particularly numerous here, but a few species, e.g., the native red spotted toad (*Bufo punctatus*) and the introduced bullfrog (*Rana catesbeiana*) might reasonably be expected to occur around local wet areas. Local invertebrates communities include arachnids (spiders and scorpions) and a vast variety of insects.

Paleoenvironment

The Pleistocene

The Pleistocene Epoch is generally recognized as lasting from approximately 1.8 million to about ten thousand years before present, encompassing the first appearance of man in southern Nevada. It is a time characterized by at least four major glacial periods separated by intervening interglacials (Flint 1971), and is unique in being the sole geological epoch defined by climatic change rather than by changes in characteristic faunal assemblages (Van Devender 1977). The Pleistocene's last glacial episode, the Wisconsin, achieved its final maximum stage about 18,000 years ago. At the peak of that advance Wisconsin ice covered nearly all of what is now Canada and reached well south of the Canada/U.S. border. Massive expansion of the ice sheets across normally ice-free, mid-continental latitudes resulted in a concomitant "shifting" of cooler, wetter climates associated with those areas to the south (Flint 1971). Although present-day southern Nevada was far removed from the glaciers during this (and previous) advances, it was impacted by climate changes brought about by the glacial progression. Within the icefree zones altered local weather patterns typically resulted in diminished average annual temperatures, enhanced precipitation and reduced evaporation rates (Van Devender 1977, Brakenridge 1978, Mifflin and Wheat 1979, Smith and Street-Perrott 1983, Spaulding et al. 1983).

Although the exact magnitude of changes in the Mojave Desert region has not been determined, Mifflin and Wheat (1979) suggest a roughly 2.5° C (5° F) drop in average annual temperature coupled with an average 68 percent increase in precipitation and ten percent decrease in evaporation as being sufficient to permit formation of the pluvial lakes that filled many central and northern Nevada interior basins during the Wisconsin glacial period. While pluvial lakes apparently did not form in Nevada south of about 37° north latitude (roughly 90 kilometers or 55 miles north of Las Vegas), glacial impacts did extend below that point. Mifflin and Wheat (1979) assert that substantially increased groundwater and spring discharges occurred in southern Nevada during this time, creating a number of local marsh environments. Whatever the actual numbers, it is apparent that climatic conditions across the Mojave during late Pleistocene time were, at least, somewhat more moderate than those occurring at present. This contention is substantiated by evidence of regional, late Pleistocene plant assemblages

collected from local packrat (Neotoma sp.) middens.

Examination of packrat middens at various locations throughout the southwestern U.S. has revealed presence, within fossil midden deposits, of numerous plant species now extra-local to the middens' locations (Spaulding 1977, 1983, 1985, 1990, Van Devender 1977, Van Devender and Spaulding 1979, Wells 1979, Thompson and Mead 1982, Quade 1986, Spaulding and Graumlich 1986, Cole 1986, 1990). But despite the relict plants' current absence from around the middens, many of the same species continues to thrive either at nearby higher elevations or at locations north of the middens, *i.e.*, in sites where more moderate climatic conditions yet prevail. Because foraging *Neotoma* typically range no farther than about 50 meters (165 feet) from their nests (Phillips and Van Devender 1974), presence of a plant within a midden deposit is considered prima-facie evidence that the species formerly grew in the midden's immediate vicinity.

Investigations of *Neotoma* middens in and adjacent to the Mojave Desert indicate that conditions there during the last glacial maximum were sufficiently moderated to support a mosaic of desert scrub/woodland in many areas where only scrub persists today (Van Devender 1977, Baker 1983, Spaulding 1983, 1985, Wells 1983, Spaulding and Graumlich 1986, Cole 1986, 1990). In late Pleistocene and early Holocene time numerous species of fir (*Abies* sp.), pine (*Pinus* sp.), juniper (*Juniperus* sp.), ash (*Fraxinus* p.) and oak (*Quercus* sp.), along with many other types now essentially confined to elevations well above those of modern desert environments, grew at elevations up to several hundred meters lower than they do today. Similarly, other plants more characteristic of xeric woodland (e.g., Joshua tree) were considerably more widespread than at present (above authors). The widespread existence of these less desert-adapted species in areas where harsh desert conditions prevail today plainly evidences a formerly more temperate Mojave Desert.

The Pleistocene/Holocene Transition

By the beginning of the Holocene epoch, some ten thousand years ago, the Wisconsin ice sheet had for all practical purposes retreated well into present day Canada (Flint 1971, Porter 1989). De-glaciation had effectively begun between eight and five thousand years earlier and, by about fourteen thousand years ago, vegetation in the Mojave Desert was beginning to change in response to a gradually warming local climate (Spaulding 1985). Continued recession of the Wisconsin ice precipitated further changes in atmospheric circulation, rainfall patterns and temperature regimes affecting the entirety of today's southwestern U.S. In the Mojave, rainfall amounts generally decreased and assumed their current, winter maximum pattern. Average annual temperatures continued to increase until, by about eight thousand years ago, essentially modern climates were in place (Van Devender 1977, Van Devender and Spaulding 1979, Spaulding et al. 1983, Spaulding 1985). The Mojave's late Pleistocene/early Holocene biotic communities responded in turn. Species unable to persist in the face of the new, more strongly xeric conditions withdrew into suitable habitats, or disappeared.

THE CULTURAL BACKGROUND OF THE STUDY AREA

For the purpose of providing a background of past lifeways and peoples who once occupied the Moapa Valley Trails Study area, and as an example of the type of

information available for generating public interpretive signage, brochures, etc., the following prehistoric historic context was compiled by HRC. The prehistoric culture history summarized in the following pages is divided into six broad temporal units: Paleoindian; Early, Middle, and Late Archaic; Protohistoric and Ethnohistoric. A detailed Ancestral Puebloan (Virgin Anasazi) chronology will also be presented as previous research has proven that this culture group was prominent in the Moapa Valley. Following the Virgin Anasazi discussion, a brief ethnographic discussion of the later Native American people to inhabit the Moapa Valley, principally the Southern Paiute and Lower Colorado Cultural Groups. The Moapa Valley is considered an ancestral homeland to the Southern Paiute people, more specifically the Moapa Band of Southern Paiutes, whom still reside within the valley today.

Prehistoric Culture History in Southern Nevada

Three regions of study, separated by archaeologists based on geographic areas and archaeological evidence, overlap in southern Nevada. These regions generally include different cultural groups: the people of the Great Basin; those from the east along the Arizona Strip and Colorado Plateaus; and the people from the Lower Colorado River and Arizona. Each of these groups has chronological sequences which are applied to southern Nevada based on the cultural group under study. Warren and Crabtree's (1986) and Seymour's (1997) chronologies was developed for the southern Great Basin and Mojave Desert areas, whereas Rogers' (1945) chronology is specific to the Lower Colorado River region, and Shutler (1961) and Lyneis (1995) focus on the Ancestral Puebloan occupations of southern Nevada. Table 2 presents a graphic overview of select chronologic sequences for southern Nevada. Easily noted are the separate and sometimes contrasting chronologies they suggest for the region. Some of the avenues leading to discrepancies between the chronologies include: the diversity of lifeways in the region; a lack of adequately radiocarbon dated sites; and a lack of stratigraphic positioning of temporally diagnostic artifacts due to insufficient deposition at most southern Great Basin sites.

Paleoindian

The first people to enter the Great Basin arrived at least 11,500 years ago (Grayson 1993). Artifacts dating to the Paleoindian temporal unit in the southwestern Great Basin (ca. 12,000 to 7,000 B.P.) are described here as fluted or stemmed projectile point assemblages. Artifacts include: Lake Mojave, Parman, Silver Lake, and rare fluted projectile points (Clovis); lunate and eccentric crescents; small flake engravers; specialized scrapers; leaf-shaped knives; and drills and heavy choppers or hammerstones (Warren and Crabtree 1986:184). Jennings (1986, Fig. 3:117) suggests that the Lake Mojave points should be associated with the Early Archaic. Warren and Crabtree (1986:184) argue that the large game hunting tradition associated with the Paleoindian lasted much longer. This problem of temporal definition is a direct result of a shortage in datable sites throughout the Great Basin. When sites do contain datable materials, artifacts are generally found on the surface with no stratigraphic separation.

Table 2.	Select Chronologic Sequences for Southern Nevada.	ic Sequences fo	r Southern N	evads				
Time	HRC Temporal Units	Seym	Seymour 1997		Rogers 1945	Warren and Crabtree 1986	Shutler 1961: Lyneis 1995	61: 95
A.D. 1500 450 B.P.	Ethnohistoric	Histo Patayan III AD 1500+	Historic Period III Pueblo III	z	Yuman III A.D. 1500+	Shoshonean Proto Historic	Ear	Early Pueblo III
	Protohistoric	Patayan II 1050-1500	Pueblo II	D	Yuman II	Saratoga Springs	Mesa House Late A.D. 1100-1150 Ear	Late Pueblo II Early Pueblo II
			Pueblo I	Σ	1050-1500		Lost City Pue 800-1100	Pueblo I
A.D. 1000 950 B.P.	Late Archaic			Н	Yuman I 800-1050		Muddy River Bas 600-800	Basketmaker III
A.D. 500 1450 B.P.		Patayan I pre 1000	Basketmaker III	Ü	Basketmaker III		Moapa 400-600	
A.D. 0/1950 B.P.			Basketmaker II		Amargosa III Amargosa I/II		Basketmaker II	
B.C.	Middle Archaic	Gypsum		٠	San Dieguito III	Gypsum		
3000 B.P.		1000 B. CA.D. 1000	. 1000	٥.	San Dieguito II			
4000 B.P.	Early Archaic				San Dieguito I			
6000 B.P.		Pinto				Pinto		
8000 B.P.		2000-5000 B.C.						
10,000 B.P.	Paleoindian	Lake Mojave				Lake Mojave		
12,000 B.P.		5000-10,000 B.C.						

Unlike other Southwest sites, no early Great Basin projectile point types have been found in undisputed association with the large megafauna known to have existed during that time. Warren (1967) has suggested that these early artifact assemblages reflect a widespread generalized hunting tradition. Bedwell (1970, 1973) and Hester (1973), contrarily, have interpreted the same assemblages to reflect specialized adaptations to lacustrine resources around the edges of pluvial lakes. J. O. Davis (1978) provides a synthesis; a more generalized hunting and collecting economy existed, in which lakeside sites represent the exploitation of marsh resources. These varying interpretations are considered a product of limited numbers of Paleoindian sites having adequate stratigraphic assemblages. For the purposes of this document, Paleoindian is defined as those archaeological sites which have been systematically dated by radiocarbon samples of ca. 12,000 to 7,000 years ago. The majority of Paleoindian sites in the Great Basin are characterized as surface sites commonly found along shores of pluvial lakes or Pleistocene waterways.

Early Archaic

Warren and Crabtree (1986:184-187) view the Early Archaic (ca. 7,000 to 4,000 B.P.) as a time of major cultural change, while others (Donnan 1964; Susia 1964:31; Tuohy 1974:100-101; Wallace 1962) have proposed that the environmental conditions were so adverse (the Altithermal) that the southwestern Great Basin was essentially abandoned during this time. Warren (1967) maintains that Early Archaic populations were small nomadic groups who continued a widespread generalized hunting lifestyle. Once more, Hester (1973) and Bedwell (1970, 1973) suggest a more specialized adaptation to the pluvial lakes and waterways. J. O. Davis (1978) again combines these proposals into a generalized hunting and collecting strategy imbedded within seasonal rounds.

We see a continuation of the stemmed projectile point assemblages, however, in the later part of the period; the Pinto projectile point is introduced along with leaf-shaped points, domed knives, elongated keeled scrapers, and several forms of flaked scrapers. Warren and Crabtree (1986:187) suggest that Early Archaic people in the Mojave Desert were forced to adapt to the changing environment as evidenced by the small number of known sites and their seemingly temporary nature. Flat milling slabs along with shallow basin and circular basin milling slabs have been found at some sites. Lyneis (1982:177) and others (Amsden 1937:33; Rogers 1929:52-53, 65; Susia 1964:17-18; Wallace 1977:120) contend that true milling stones are rare or missing in Early Archaic assemblages and that seed exploitation was, therefore, not an important subsistence activity. Conversely, Warren and Crabtree (1986) interpret this period as one of generalized hunting and gathering with the beginnings of a technology for processing hard seeds.

Middle Archaic

The Middle Archaic (ca. 4,000 to 1,500 B.P.) is best noted for the introduction of new technologies, ritual activities, and increased socioeconomic relationships to outside areas (Warren and Crabtree 1986:189). Major changes in settlement and subsistence patterns are perceived by Lyneis (1982:177), Rogers (1929:6-10), Wallace (1958:12), and Warren and Crabtree (1986:187-189) in the southwestern Great Basin. These perceptions

are based on a tremendous increase in the number and complexity of sites. Lyneis (1982:177) suggests a reconstruction of settlement patterns, where less mobile groups are living on valley floors exploiting a wider range of landscape, particularly highland areas. Hunting continues to be the major economic pursuit, with an increase in milling equipment suggesting expanded dependence upon hard seeds.

Projectile point characteristics exhibit stemmed, lanceolate, and notched varieties. Common projectile point types are Elko, Gatecliff/Gypsum, and Humboldt, which are later replaced by the Rose Spring and Eastgate series with the introduction of the bow and arrow and the onset of the Late Archaic period. Also, the association of split-twig figurines and extensive rock art sites has been interpreted as an expression of enriched ceremonial lifestyle and economic ties with outside areas (Pippin 1984:51-52).

Late Archaic

The Late Archaic (ca. 1,500 to 700 B.P.) for the southwestern Great Basin roughly corresponds to, and was greatly influenced by, the development of the Anasazi culture of Arizona and New Mexico and the Fremont culture of Utah. Trade routes following the Mojave River are believed to have linked the area to the California coast. Lyneis (1982:177) maintains that large camps situated on valley floors during the Middle Archaic were later replaced by smaller temporary camps. Warren and Crabtree (1986:191), however, proposed continuity in settlement patterns. Evidence for this continuity has been demonstrated with the discovery of the large Late Archaic village sites around Antelope Valley (McGuire et al. 1981; Sutton 1981), in Death Valley (Wallace and Taylor 1959), and on the Mojave River (Rector et al. 1979). The most significant technological change was the introduction of the bow and arrow. Elston (1986:145) argues that this technological change in the western Great Basin corresponds directly with an increase in plant processing implements suggesting the adoption of a diverse resource exploitation strategy. Lyneis (1982:177) states that this expansion would also include the exploitation of woodland sites above 1,829 meters (6,000 feet) in the southern Great Basin.

Evidence of agricultural societies in the southern Great Basin has been reported by Fowler and Madsen (1986:175-181), Lyneis et al. (1978:178-179), Warren and Crabtree (1986:191), and Winslow (2003, 2003a, circa 2006). These agricultural people, termed the Virgin Branch Anasazi, concentrated along the fertile valleys of the Muddy and lower Virgin Rivers in southeastern Nevada and adjacent portions of Utah and Arizona. Some Virgin Branch Anasazi may have occupied the Las Vegas Valley at Big Springs (Lyneis et al. 1978:142; Rafferty and Blair 1984a:113-114; Blair and Winslow 2004; Seymour 1997; Warren et al. 1978:20), and possibly mined turquoise in the east-central Mojave Desert near Holloran Springs (Leonard and Drover 1980:251; Rogers 1929:12-13; Warren 1980:81-84; Blair 1985).

The primary evidence for Anasazi influence or occupation in the southwestern Great Basin is limited to the occurrence of pottery, which has been found as far west as the Cronise Basin in California (Larson 1981; Rogers 1929). Pottery identified as belonging to Fremont agriculturalists also occurs at southern Nevada sites as far west as Mud Lake and Yucca Mountain (Fowler and Madsen 1986:179-180; Pippin 1984:101; Self 1980:127-129). It is disputed whether the pottery was left by small foraging or hunting parties (Berry 1974:83-84; Fowler and Madsen 1986:180; James 1986:114-115;

Rafferty 1984:30-35; Shutler 1961:7; Warren and Crabtree 1986:191), or if the pottery was a trade commodity along the Mojave trading route in addition to shells, turquoise, obsidian, and salt (Harrington 1927:238-239; Heizer and Treganza 1944; Hughes and Bennyhoff 1986; Morrissey 1968; Pogue 1915:46-51; Ruby 1970; Shutler 1961:58-66).

Another culture group believed to have periodically visited the Las Vegas Valley was the Patayan. They coincide with the emergence of a ceramic technology and the beginnings of an agriculturally based subsistence strategy practiced the length of the lower Colorado River. Many of the new traits have been attributed to Hohokam influence from Arizona (McGuire and Schiffer 1982:216-222). Schroeder, on the other hand, saw this cultural phenomenon as part of the Hakataya tradition that was separate from the Hohokam. According to Schroeder, the Hakataya inhabited much of western Arizona, the western extent of the Sonoran Desert, the Mojave Desert, and northern Baja California. This cultural development included all of the Yuman speaking people as well as some non-Yuman speakers in western Arizona. Schroeder characterized their villages as "rock-outlined jacales, gravel or boulder alignments, rock filled roasting pits, rock-pile shrines, thick dry-lain, low walled rock or boulder structures, rock-shelters, and bedrock milling stones [...] and crudely decorated pottery" (Schroeder 1975; 1979). Rogers (1945) separated those people along the Colorado River and called them the Yuman culture. The term Patayan used in this document is interchangeable with Yuman. The Patayan Tradition has been divided into three phases identified as Patayan I (A. D. 500-1050), Patayan II (A.D. 1050-1500), and Patayan III (A.D. 1500-present). The division of these temporal phases is based on changes in ceramic styles, settlement patterns, and the presence of trade wares. It is assumed now that the Mohave, Quechan, and Cocopa people are the direct descendants of the Lowland Patayan.

Protohistoric

The Protohistoric dates from ca. 700 years B.P. until first contact with Euro-American persons. Chronologic markers in the southern Great Basin include Brown Ware pottery (Bettinger and Baumhoff 1982; Madsen 1975:83; Thomas and Bettinger 1976) and Desert Side-Notched projectile points (Fowler and Madsen 1986:181-182; Warren and Crabtree 1986:191-192). Bettinger and Baumhoff (1982:485) have argued that changes in cultural adaptions during the Late Archaic are directly related to invading They believe that the Numa were able to displace the previous Numic groups. inhabitants because of low-cost adaptive strategies oriented around the exploitation of diverse plant resources. This hypothesis is supported by similarities in artifact types and glottochronological theory advanced by Lamb (1958:99). Young and Bettinger (1992:85), supporting Bettinger and Baumhoff (1982), propose that a competitive interaction existed between the Numic and pre-Numic groups in the Great Basin. On the other hand, Warren and Crabtree (1986:191-192) have tentatively defined regional developments to correspond with historic boundaries of Numic and Takic language groups. An alternative hypothesis suggested by Gross (1977) argues that the linguistic ancestors of the Numic were occupying the Great Basin as early as 10,000 years ago. Aikens and Witherspoon (1986:15-16) have also theorized that the expansion occurred many times during the last 5,000 years. Lastly, Rafferty and Blair (1984a), Rafferty (1989), and Lyneis (1982:180) have proposed that archaic hunter and gatherer groups

coexisted with the Anasazi becoming the ethnographically known Southern Paiute described by the first Euro-Americans entering the region.

Ethnohistoric

The Ethnohistoric dates from post-contact until the middle of the Nineteenth century. Explorers first entering the southern Great Basin encountered small scattered groups of hunters and gatherers who spoke different dialects of closely related Uto-Aztecan languages. Ethnographic and historic period sources suggest that native populations resided in temporary camps for the majority of the year, settling into more established base camps during the winter months (Davis 1965; Steward 1933, 1938; Stewart 1945; Wheat 1967:15). These people are known today as the Southern Paiute (Fowler and Fowler 1971:37).

The Ancestral Puebloan (Virgin Branch Anasazi) in Greater Detail

An in depth discussion of the Ancestral Puebloan (Virgin Branch Anasazi) is being presented herein, as previous archaeological research conducted within the Moapa Valley and surrounding areas has determined that this horticultural group was most prominent in the region. For Virgin Branch Anasazi times we are using the generalized version of the Pecos Classification developed by Lyneis (1995). It is important for the reader to keep in mind that the applicability of these dates continues to be tested.

Basketmaker I

Basketmaker I was as a postulated pre-agricultural stage developed by the original Pecos Conference attendees in 1927. This designation is no longer used; rather the developments observed in the archaeological record are now related to earlier Archaic populations (Cordell 1984; 1997).

Basketmaker II, ?300 B.C. to A.D. 400

Distinguishing Basketmaker II from the earlier Archaic populations was the move to a semi-sedentary horticultural lifeway and the introduction of pottery. Generally, two types of Baketmaker II sites are found: pithouse sites and rockshelters in which semisubterranean storage pits were constructed. To date, only one Basketmaker II site has been confirmed in southern Nevada at the Black Dog Mesa Archaeological Complex (Harringtion 1942; Larson 1978; Winslow 2003; 2003a; circa 2006). Other identified Basketmaker II sites identified within the Virgin Anasazi region are Cave DuPont (Nusbaum 1922), South Fork (McFadden 1994) and ZNP-21 (Schroeder 1955).

Clusters of one or two nuclear families are thought to have occupied small pithouse sites consisting of one to five with only moderate exterior storage. Pit structures generally have internal hearths, pothole patterns, and plastered floors, other internal features can be quite variable (Lyneis 1995). Additional storage cists were situated within rockshelters. Considered to be more sedentary than earlier Archaic populations, we see a mixed economy, based on horticulture and wild food procurement, contributed to a predominately semi-sedentary lifeway. Corn and squash were cultivated, and wild plant species such as mesquite, yucca, agave, pine nuts, and juniper were important elements of their diet. Hunting is believed to have focused on small game such as rabbits and desert tortoise (Lyneis 1995). Larger game was taken as noted in the

excavations at Atlatl Rockshelter located in the Valley of Fire (Warren *et al.* 1978) and at the Black Dog Mesa Archaeological Complex located in the upper Moapa Valley (Winslow 2003; 2003a; circa 2006).

Distinguishing characteristics of Basketmaker II material culture in southern Nevada include; Logandale Gray Ware ceramics, two forms of sandal construction (four-warp wickerwork and multi-warp cord with square, fringed toes), twined *Apocynum* bags decorated with red and black designs, and S-shaped "throwing" sticks. Also, characteristic of Basketmaker culture are coiled baskets having two-rod and bundle foundations with non-interlocking stitches. This technique continues into the Pueblo III period (Lindsay *et al.* 1968:99; Adovasio 1986; Lyneis 1995), and thus is not considered diagnostic of the Basketmaker II time period per se. However, this technique is not characteristic of southern Nevada Archaic basketry (Adovasio 1980:39) and as such, the basketry type in southern Nevada is a strong indicator of Anasazi occupations.

Basketmaker III, A. D. 400-800

Pit structures are the preferred living space and are accompanied by storage cists indicating an increased reliance on horticulture and increased sedentism. This model of increasing dependence on a horticultural subsistence base during the Basketmaker III is founded more on faith than on hard data. Currently, many scholars assume that horticultural products provided the staples of the diet, with hunting and gathering of wild plant foods providing important supplements (Altschul and Fairley 1989; Geib *et al.* 1986; Jennings 1966; Lyneis 1995; Powell 1983; Winslow 2003, 2003a). Beyond these vague ideas, no detailed models of Basketmaker III subsistence strategies have come to light.

Although a number of pithouse sites have been identified in southern Nevada; however, few have been accurately dated confirming their placement within the Basketmaker III period. Radiocarbon dating at the Black Dog Mesa Archaeological Complex (Winslow *In Press*) has placed several pit structures within this period and dating hearth material from Structure V at the Steve Perkins site dated this pithouse to A. D. 655 (Myher 1989:17). Two additional confirmed Basketmaker III sites are site ZNP-1 and Roadrunner Village, both located in the St. George Basin. Pithouse sites generally remain small in size, seemingly only housing one to three family units (Lyneis 1995), This model of increasing dependence on a horticultural subsistence base during the Basketmaker III is founded more on faith than on hard data. Currently, many scholars assume that horticultural products provided the staples of the diet, with hunting and gathering of wild plant foods providing important supplements (Altschul and Fairley 1989; Geib *et al.* 1986; Jennings 1966; Lyneis 1995; Powell 1983; Winslow 2003; 2003a). Beyond these vague ideas, no detailed models of Basketmaker III subsistence strategies have come to light.

As with other areas in southern Nevada, some major changes in subsistence strategies and material culture occurred Post A.D. 500. During Basketmaker III, we see the intensification of ceramic production, allowing for above-ground storage of food resources; the use of below-ground storage continues, however, to a lesser extent. Ceramics associated with this period include olivine tempered Moap Gray Ware, sand tempered Tusayan Gray Ware and Tusayan White Ware and limestone tempered Logandale Gray Ware. Bow-and-arrow technology replaces the previous atlatl

technology, precipitating a reduction in projectile point size, and other developments include the use of use of the two-handed manos and trough metates.

Pueblo I, A.D. 800-1000

Pit structures continued to serve as habitations in Pueblo I times. They often have benches, sometimes ventilators; none seem to have antechambers. The arrangements for storage change as cists become more oval and are arranged end-to-end in arcs or curves. The pit structure may be situated off one end of the alignment at some distance, or, more occasionally, the alignment of storage cists is attached to the pit structure. Either way, the relationship between pithouse and alignment of storage rooms begins to define outdoor space for co-residential group activities, anticipating the courtyards of Pueblo II times (Lyneis 1995). Cliff's Edge (Jenkins 1981) and Bovine Bluff (Myhrer and Lyneis 1985) are examples of Pueblo I sites in southern Nevada. Other classic Pueblo I sites are 42WS268 and 42WS388 at Quail Creek(Walling *et al.* 1986) and Little Man 3 (Dalley and McFadden 1988) in the St. George Basin.

Pueblo I cultural traits tend to be difficult to distinguish from the preceding Basketmaker III period. Many ceramic and projectile point types are common in both periods. Rosegate Series projectile points are typically found in Basketmaker III-Pueblo I assemblages, along with the ubiquitous Elko Series type. Ceramic assemblages continue to be dominated by plain gray pottery in the form of large, long-necked ollas and hemispherical bowls. Small quantities of pottery decorated with black paint on an unslipped gray background also occur (Altschul and Fairley 1989; Lyneis 1995). Wares types commonly assocated with this period include olivine tempered Moap Gray Ware, and sand tempered Tusayan Gray Ware, and Tusayan White Ware.

Early Pueblo II, A.D. 1000-1050

In Early Pueblo II times, pithouses continued to afford living space. Storage rooms, still laid out end-to-end, are set less deeply into the soil than earlier cists (Dalley and McFadden 1985). In addition to the sub-surface storage structures, above ground rectangular buildings of adobe and rock or waddle-and-daub were being built. These structures were situated both on terrace tops and within flood plains, forming semicircular patterns. As with the pit structures, the interior walls often were plastered. A few of the rooms contained doorways; previous structures had none, suggesting an entry from the roof. Slab-lined and prepared hearths in the above-ground features resembled those in below-ground structures (Shutler 1961; Lyneis 1995). This is a time of intense Anasazi occupation in southern Nevada (Ezzo 1996; Lyneis 1995). Increasing numbers of ceramic and groundstone implements suggest a greater reliance on agriculture (Myhrer 1986). In southern Nevada Adam 3 (Lyneis, Rusco, and Myhrer 1989) is considered an example of an Early Pueblo II site. Another classic Early Pueblo II site is Little Man 2 (Dalley and McFadden 1988) located in the St. George Basin.

Diagnostic ceramic types include North Creek Gray Ware and Black-on-Gray, Hurricane Black-on-Gray, Virgin Black-on-Gray, and Moapa Black-on-Gray. North Creek Corrugated makes its appearance during Middle Pueblo II, as does Red Ware (Lyneis *et al.* 1989; Lyneis 1995). Additionally, ceramics increased in variety and included a greater number of intrusives or trade wares from other parts of the Anasazi world.

Late Pueblo II, A.D. 1050-1150

By Late Pueblo II times, habitation rooms were usually incorporated into a curving alignment of storage rooms that defined and sheltered a courtyard shared by coresidential groups. These groups remained small in size, usually housing one or more families. Although pithouses never completely dropped out of use, habitation rooms increasingly were built essentially as surface structures. Main Ridge (Lyneis 1992), although having an unusual concentration of courtyard groupings, is an example of a regional Late Pueblo II site (Lyneis 1995)

Although not characteristic of the Virgin Anasazi, at least one cliff dwelling has been identified in the northeastern area the Virgin Anasazi territory. Cottonwood Canyon Cliff Dwelling (Judd 1926) which has been reinvestigated and stablized consists of 18 rooms mortared masonary rooms and a kiva. Well dated through tree ring dating, the site dates to roughly A.D. 1100 (Tipps 1989; McVickar 1989; Lyneis 1995).

Early Pueblo III, A.D. 1150-1225

Mesa House (Hayden 1929) is considered a type site for the Early Pueblo III period; the courtyard is almost completely enclosed by a curve of habitation and storage rooms. Although not typical of Early Pueblo III sites found in other Virgin Anasazi areas, the layout does appear to be consistent with Early Pueblo III sites in southern Nevada (Lyneis 1986). Another classic site for this period is Three Mile Ruin (Aikens 1965) located in Utah (Lyneis 1995).

During this period in the Muddy and Virgin River valleys of southern Nevada, occupation declines. Above-ground structures are thought to have been utilized exclusively, which, to Shutler (1961:168), suggested a need for easily defensible sites. Most of the material culture, however, was similar to the previous period with the exception of several newly introduced ceramic wares and types such as Virgin Black-on-White imported from up river locations. Another intrusive type for this period is Citadel Polychrome from the Kayenta area, while corrugated wares increased in percentage over plain wares from earlier times (Shutler 1961).

Virgin Branch Anasazi population numbers were at their greatest during the Early Pueblo II period, decreasing throughout Late Pueblo II, and ultimately dwindling toward final abandonment around A.D. 1200. Several theories have been proposed to explain this decline, including an increase in warfare (Shutler 1961), dramatic changes in weather patterns (Larson and Michaelsen 1990), and a general cultural collapse throughout the Southwest, resulting in the breakdown of trade networks (Rafferty 1984). Unfortunately there is not yet enough evidence to show that any one of these arguments is correct (Lyneis 1995). In fact, abandonment may have been caused by any combination of the above factors.

The Southern Paiute in Greater Detail

Many believe that before contact, Southern Paiute Culture included a subsistence regime based on foraging and hunting of seasonal rounds similar to cultures during the Archaic described above. There is some controversy, however, whether the Numic-speaking Paiute descended directly from the indigenous Archaic populations. Based on linguistic associations, Lamb (1958) for example, suggested that Southern Paiute spread

from the Death Valley area across the Great Basin prior to 1,000 years ago. In response to Lamb, several models have been proposed (Sutton and Rhode 1994:8-12). Some linguists suggest that the time necessary for this kind of linguistic diversity would be upwards of 3,000 years. Still others believe that the Numic group of languages was a result of *in situ* development, believing they were, in fact, descendants of the local Archaic populations (Lyneis 1982). There is no consensus as to how these Numic-speaking peoples came to inhabit the Great Basin, including the Las Vegas Valley. Despite the lack of agreement relating to origins, many believe that, with the addition of horticulture, the Southern Paiute embraced a lifeway which continued well into the historic period that can be compared to Late Archaic cultures of the past (Altschul and Fairley 1989).

Perhaps it was interaction with surrounding culture groups that influenced their subsistence routine most. One view suggests the Southern Paiute may have been introduced to agriculture by either the Anasazi or the Lower Colorado Cultural Groups (Altschul and Fairley 1989). Although they did not make an abrupt transition from mobility and foraging to agriculture and sedentism, they began to experiment with this technology on a limited basis. After planting small plots of corn, beans, and pumpkins, the Southern Paiute continued on their procurement rounds. They returned only when these crops were ready for harvest (Kelly 1934; Euler 1966). The Southern Paiute capitalized on the array of wild food resources available in the various environmental zones they inhabited. Wild plant foods included grass seeds, yucca, pine nuts, agave, prickly pear, acorns, wild grapes, and roots. Mesquite beans were also an important part of their diet (Stewart 1945; Warren 1981). Protein came from bighorn sheep, tortoise, deer, rabbits, ground squirrels, mice, lizards, insects and bird eggs. They used a bow and arrow, and snares and nets to catch small game.

Chronologic markers for the Paiute in southern Nevada include Brown Ware pottery (Bettinger and Baumhoff 1982; Madsen 1975:83; Thomas and Bettinger 1976), Desert Side-notched projectile points (Fowler and Madsen 1986:181-182; Warren and Crabtree 1986:191-192) and distinctive basketry. Other notable artifacts types typically found at Southern Paiute sites include well-made triangular knives, unshaped manos and milling stones, incised stones, slate pendants, occasional pestles and mortars, and shell beads.

While some think the Southern Paiute way of life changed little from time of contact through the duration of the historic period, others believe that the Southern Paiute suffered a general cultural breakdown from a more complex society based on horticulture to one of hunting and gathering. It was at this time that they were forced to occupy the few remaining springs not occupied by Euro-American settlers. Before contact, the Southern Paiute lived in small family units, the unmarried men lived by themselves (Inter-Tribal Council of Nevada 1976). Each of these groups lived by a spring or other water source they considered their own and continued to live in wickiups and rockshelters well into the 20th century. The first record of contact between the Spanish and the Southern Paiute comes from Velez de Escalante, who reported that the women were collecting seeds while the men were away hunting (Euler 1966). For additional information regarding the Southern Paiute the reader is referred to the *Handbook of North American Indians*, Vol. 11, Great Basin (D'Azevedo, ed., 1986), Euler, (1964, 1966, 1972); Euler and Fowler (1973); Fowler and Fowler (1981). For discussion of questions

relating to the arrival of the Paiute in the Great Basin, see Madsen and Rhode (1994). For the perspective of the Southern Paiute on the depth of their presence in the region, origin myths must be consulted (See for example Kelly 1934; unpublished field notes 1932-1933; Knack, unpublished field notes 1973-1982; Palmer 1933, 1946; Steward 1936, 1938; and Intertribal Council of Nevada publication on Southern Paiute Culture 1976).

The Historic Period in Southern Nevada

The Historic Period begins with the arrival of Euro-Americans to the region. For the purposes of the Historic era in southern Nevada, this will be defined as circa A.D. 1846 through 1955. Unlike the prehistoric discussion above, chronologic issues of the Historic Period are less crucial, as specific dates for many events are well documented. HRC has divided the regional Historic Period into six historic themes for discussion. Beginning with early explorers, trails and automobile roads, other historic themes to be discussed include: settlement, agriculture and ranching, railroads, ranching and homesteading, and mining.

Introduction

The most significant influx of Euro-American populations into southern Nevada began in the 1840s. In their headlong rush to the Pacific Coast, early California- and Oregon-bound Euro-American emigrants passed over much of the inter-mountain West. Lands situated between the Wasatch Range of Utah and the Sierra Nevada Range of California, including Nevada, were envisioned as vast expanses of hostile desert to be avoided or traversed as quickly as possible. As the California goldfields became exhausted, miners and entrepreneurs turned back towards those wilderness landscapes that had been initially overlooked. At the same time, the Church of Jesus Christ of Latter-day Saints (Mormons) sought to establish isolated, self-sufficient colonies in the region. Slowly, Nevada began to fill in with mining camps, railroad towns, farms and ranches.

Early Explorers, Trails, and Automobile Roads

The Old Spanish Trail

Before the United States of America formally took control of all lands between the east and west coasts, other governments had controlling interests within the North American continent. Specifically, British, Spanish and French authorities were trying to maintain a presence in America and control the distribution of natural resources (Crawford, et al. 1999). In an attempt to solidify their position in the American Southwest, Spain wanted to link its colonies of California and New Mexico; as a result they attempted to find a route that would go from Santa Fe, New Mexico to Monterey, California. Early efforts to find such a path included trail blazing mission priests (i.e. Fathers Dominguez, Escalante and Garces) who found routes through portions of the desert but never quite made it to Monterey. Dominguez and Escalante ended up looping back to Santa Fe by way of Colorado and Utah, while Garces made his way from Sonora to Los Angeles (Rowe and McBride 2002; Warren 1974).

By 1821 Mexico won its independence from Spain; however, the desire to establish a trade route between Santa Fe and California carried over to the new

government. Thus in 1829, New Mexican Gobernador Chavez dispatched Antonio Armijo to complete the trail blazing work started by the Spanish priests in 1776. With a group of 60 men, Armijo began his journey from Abiquiu, New Mexico on November 8, 1829 and arrived in the mission of San Gabriel, California on February 3, 1831. The route established by Armijo was an important one because it was the first commercial route through the Southwest, used not only by legitimate commercial interests but also by emigrants, horse thieves, slave traders, and mail carriers. However, major trading activities dwindled after the Treaty of Guadalupe Hidalgo was signed in 1848 (Warren 1974), ceding large portions of Mexican land to the United States (Crawford, *et al.* 1999).

Fremont's Expedition

A strong desire to explore the Southwest did not end with Armijo's journey, instead American explorer Captain John C. Fremont launched two expeditions into the western frontier, one in 1843-1844 that took him through the central portion of Nevada and one in 1844 that took him through southern Nevada (Jackson and Spence 1970). Sponsored by the U.S. Topographic Engineers, Fremont's explorations were an important step in understanding the makeup of the Southwestern landscape, as Fremont was more interested in science than trade routes. During his journeys, Fremont was the first to realize that the land between the Sierra Nevada and Wasatch Mountains was a drainage; as such the name "Great Basin" was born (Warren 1974). He also was the first to scientifically record plant names and land formations. Fremont's trips fascinated a national audience with tens of thousands of his reports and maps being published by the federal government (Jackson and Spence 1970).

Fremont's 1844 expedition developed a trail between Utah and California by way of southern Nevada. Before his travels Fremont collected a large volume of information from guides and travelers. From that information, Captain Fremont had a fairly clear picture of the landscape he would be traversing, including the inhospitable desert he had to cross. Part of the trail established in 1844 covered ground and overlapped routes others created previously; in fact, Fremont thought he was close to, if not on, part of the trail established by Spanish/Mexican interests before him. Thus it was Fremont who coined the phrase the "Old Spanish Trail" and established its boundaries for posterity (Warren 1974).

Fremont's route was 1,200 miles long, began in Santa Fe and:

...proceeded northwest into Utah, traversed the Green River near the present day town of Moab, turned east briefly and then south, following the eastern slope of the Wasatch Range. The trail paralleled the Sevier River in Central Utah until it reached to present day town of Cedar City and Littlefield, Arizona. It then followed the Virgin River near Mesquite, Nevada (near the Arizona border). The route continued to the springs of the Muddy River from the Virgin River corridor, near the town of Moapa. The route then stretched 50 miles across a vast, waterless expanse between the springs at the Muddy to Las Vegas...and from Las Vegas...over Potosi Pass in the Spring Mountains, through Pahrump Valley, and into California over Emigrant Pass and Bitter Springs. The trail continued on

to the mission at San Bernardino, over Cajon Pass and into the former pueblo of Los Angeles. (McBride and Rolf 2001)

After Fremont's publication detailing his 1844 route, the trail eventually became quite popular with folks traveling the western states, particularly after the discovery of gold in California. News of finding gold at Sutter's Mill was rushed to Washington, D.C. by courier Kit Carson using the Spanish Trail through southern Nevada. Carson and his companion reached the east coast too late in the season to immediately turn back and risk crossing the cold Rocky and Sierra Nevada mountains that year; however, early the next season, thousands of people flocked to California intent on finding their own fortune. The phenomenon known as the "49ers-emigrants" to California occurred the first year after news of the find reached "the States" (Brewerton 1930).

The Mormon Road

Mormons first began using the Old Spanish Trail in 1848 when their leader, Brigham Young, ordered a party to California to purchase seeds. expedition traveled to Los Angeles via Las Vegas on a route selected by Miles Goodyear, a fur trapper and horse trader from Ogden, Utah. Goodyear knew the route thanks to earlier commercial interests. In 1846, using directions he obtained from his old friends and neighbors, mountain men Bill Williams and Joe Walker, Goodyear packed hides to California over the Spanish Trail and sold them to Fremont for army clothing. Using his knowledge of the trail, Goodyear was able to show the Mormons a safe route to California; thus the Mormon party made it to California, acquired the needed supplies, and returned home (Warren 1974). Picking up the Old Spanish Trail near the Sevier River in Utah, Mormon missionaries realized the route would be invaluable in getting from Salt Lake City to southern California (NPS 2001). After the first journey across the trail, the route, with minor modifications to allow wagon travel, became so popular with Mormons carrying supplies between Utah and California and establishing missions along the way that the "Old Spanish Trail" was re-dubbed the "Mormon Road" (Warren 1974; NPS 2001). In fact, travel between Salt Lake City and Los Angeles became so heavy that eventually the railroad came to Las Vegas, an in-between point on the route.

The Arrowhead Trail and Early Automobile Roads

In the early days of southern Nevada, transportation to other cities was at best difficult due to the paucity of roads in the state, while roads that did exist were usually circuitous and in poor condition. While railroads were being built, trains did not go everywhere Nevadans wanted to travel. The situation was improved when, in1905, a group of enterprising individuals met specifically to discuss ways of using automobiles to get supplies to mining districts in the state. If the plan to use automobiles was to be successful, roadways needed vast improvements as traveling from one point to another took an absurdly long time. For instance, despite the fact that Beatty and Las Vegas are separated by a mere 110 miles, in 1905 the drive took 20 hours each way. By 1913, Las Vegas city leaders had a meeting in Salt Lake City, Utah with other western state leaders to rally folks to the idea of creating an "all weather road" that would run from Salt Lake to Los Angeles via Las Vegas; thus in 1914 the Arrowhead Trail was created (Lyman 1999).

Construction of the road was enthusiastically embraced by locals, being lobbied for by many leaders and having volunteers do a large portion of the actual construction. Nonetheless, news headlines were made by Californian, Charles H. Bigelow, who drove the length of the trail in his Twin-Six Packard nicknamed "Catus Kate," coining the name "Arrowhead Trail" in the process (James 2003; Lyman 1999). However, as traffic increased and cars improved, the need to upgrade the Arrowhead Trail became apparent. By 1923 Assemblyman A.S. Henderson introduced a bill authorizing Las Vegas to issue a \$50,000 bond to pave a portion of the trail, a move approved of by the *Las Vegas Age* newspaper which stated that, "Las Vegas is more often criticized because of her poor streets than on any other count" (*Las Vegas Age [LVA] 2/10/1923: p1*). As a result, the first large scale effort to improve the Arrowhead Trail and make it into the Arrowhead Trail Highway came from Clark County (*LVA 12/15/1923: p1*). The County's plans for road improvements were ambitious and included paving existing portions of the Arrowhead Trail from Indian Springs to Las Vegas and expanding the road by adding a segment from Mormon Mesa to the Arizona state line (*LVA 2/10/1923: p4*).

Despite the favorable community response to the paving project and the desire to see construction completed quickly, there were last minute disagreements over the exact route the new highway should take through the Moapa Valley. In the words of the Las Vegas Age, "After having for a time that satisfied feeling which comes of having proper[I]y settled a perplexing question, we are again being confronted with new ideas and new suggestions for the location of the Arrowhead Trail Highway where it crosses the Moapa Valley" (LVA 2/17/1923: p1). Citizens on one side argued that the road should go through Overton and reach Las Vegas by the easiest, from an engineering standpoint, route possible. Engineers from the Federal government had assessed the land and had outlined what they thought to be the best path. As the Federal government was financing 80% of the construction, many believed the engineers should have the final say. Others disagreed, feeling that Nevada should take full advantage of the government's generosity and route the new highway through the Valley of Fire. Arguments for the Valley of Fire path included the natural beauty of the park; the belief that Valley of Fire was about to become a National park thus the federal government would want a road built there anyway; and the belief that soon a dam would be built and the ensuing water would flood the location engineers had chosen for the road (LVA 2/17/1923: p1).

After much discussion the Board of County Commissioners voted to have the highway go through the Moapa Valley by way of the east side of the California Wash, crossing the Muddy River below the junction of Meadow Valley Wash and continue around the west slope of Mormon Mesa. As a result, the road missed the main population center of Overton, a point of contention to many, but nonetheless the route given final approval by the state of Nevada (LVA 3/3/1923: p1; LVA 4/14/1923: p1).

Once the route was approved and construction was underway, enthusiasm began to build in other states. The governor of Utah visited the project area and decided to tour the new road in December 1923; after getting through the badly rutted and washed out portions of the old unpaved section of the Arrowhead Trail linking St. George, Utah to Crystal, Nevada, the governor's driver became a little too excited about the newly paved road through Moapa:

...their driver found the new speed road of Clark County from Crystal to Las Vegas so refreshing he nearly accomplished the impossible, namely, "Can you drive a Lincoln car into the concrete culvert at Apex Crossing and drive a number of Fords out?" The new road is so good he stepped on the gas, but he also stepped on the brake and she came up suddenly, just in time to save the party from a terrible mishap (LVA 12/8/1923: p1).

Utah leaders were not the only ones to see the potential of the Arrowhead Highway. Representatives from Utah, California and Colorado decided they too would like to link paved roadways to Nevada's highway because they knew it would increase tourist volumes for everyone. Western state leaders became advocates for the "all-the-year route" which would be accessible even during the harsh winters of the mountainous regions (LVA 12/15/1923).

Finally on August 21, 1925, the Mormon Mesa section of the Arrowhead Highway was completed (*LVA 8/22/1925: p1*). Other states completed and linked their roads together, creating a paved road that went from Denver to Los Angeles. The official name of the Nevada portion of the Arrowhead Highway was State Route 6, later replaced by US 91/US 93. Work, however, did not stop thanks to a realignment project that stretched from Byron to Glendale. The realignment took from 1925 to 1955 but by then Interstate 15 was being built. US91/US93 largely fell out of use with the advent of I-15, an interstate that partially covered the old road (Knight & Leavitt 1993).

Settlement

Mormons of the Muddy Mission

Mormon settlement of the Virgin Valley and the Muddy River area comprised the earliest Euro-American colonies in the region. Soon after the Mormons settled in Salt Lake City in 1847, pioneers and scouts ventured westward to explore the region (Hunter 1939). A northern route and a southern route to the Pacific Ocean were scouted. The southern route was ascertained to be preferable as Native Americans in the south were perceived to be less hostile than those along the northern route (Hunter 1939). In addition, due to the milder climate, the southern route was never blocked by snow being passable at all times of the year. A good wagon road, established along the southern route, remained a major transportation corridor to Los Angeles for freighters and emigrants for the next 20 years. Brigham Young planned a continuous string of Mormon settlements along the 700 mile stretch from Salt Lake to San Bernardino to provide supply stations and way stops for the Church members (Hunter 1939). By 1857 the Mormons had established 30 communities along the southern road.

In 1855, Young began to explore the possibility of utilizing the Colorado river as a transportation corridor in order to reduce the overland mileage and cut transportation costs of bringing immigrants into the area (Hunter 1939). Toward this end he sent a contingent of five men to explore the river to see if it was navigable by boat. In June of that year, the small party traveled to Las Vegas with the Bringhurst party which was to settle at the Las Vegas spring. From Las Vegas, the company headed for the Colorado River. After five days, the party turned back due to the summer heat which made further exploration unendurable. They returned without answering Young's questions about the

navigability of the River and two years elapsed without further exploration by the Mormons (Hunter 1939).

In 1858, Young's attention was again drawn to the Colorado River. Lieutenant Joseph Ives had been sent by the US Department of War to explore the possibility of using the river for transportation of troops and munitions into the Great Basin (Hunter 1939). In a small steamship, the Ives party entered the mouth of the Colorado in the Gulf of California. Ives managed to navigate 275 miles upriver from Fort Yuma, and reported the mouth of Black Canyon was the practical head of navigation (Ives page 87 in Hunter 1939). Ives further concluded:

A reconnaissance, made from the foot of the Black Canyon towards the nearest point on the emigrant road to Utah, showed that a wagon-road might be opened between the trail and the head of navigation. For sixteen miles, while passing through the gravel hills and ravines that cover the eastern slope of the intervening range of mountains, the country is somewhat rough, and a little work would be required to make a good roadway, but, after reaching the summit, there would be no further difficulty. The distance from the river to the emigrant road is about 40 miles. (Ives 1859:42)

This expedition was brought to the attention of Brigham Young by Jacob Hamblin. In the aftermath of the 'Utah War' in which the United States Government sent military forces to enforce Federal authority over the Mormons (Blair et al. 1996), Young was highly suspicious of the motives of the U.S. Government. Thales Haskell was sent to gather information on the Ives expedition (McClellan et al. 1980; McClintock 1921). Haskell reported that the steamer company was hostile to the Mormons and the ultimate goal of the expedition was to learn if the route could be used by a military force to enter southern Utah and subjugate the Mormons (McClintock 1921). Fearing that the Ives expedition posed a threat, Young quickly sent another contingent of 20 men, headed by George Smith, to explore the Colorado River ostensibly for suitable locations for settlements. The group followed the Santa Clara and Virgin Rivers to the Colorado River. Smith's report that there was no area suitable for settlement temporarily postponed further plans to develop shipping on the Colorado until the fall of 1864 (Hunter 1939).

In 1864, Anson Call was dispatched to the Colorado River to establish a boat landing and colony. Young hoped that the Mormons would be able to enter Deseret by sailing up the river from the Gulf of California to the mouth of Black Canyon, described by Ives as marking the end of the navigable part of the river. Call established a church warehouse and landing on the north bank of the river approximately 15 miles up river from the present location of Hoover Dam (Hunter 1939, Sterner and Ezzo 1996:94). Call, instructed to found a community near the landing, chose a site at the lower end of the Muddy River. The Muddy Mission was founded in the fall of 1864 to provide support for Call's Landing (or Callville), and was part of Brigham Young's plan to establish a continuous string of Mormon settlements along the emigrant route (Hunter 1939). The Moapa Valley was a strategic location from which the Mormons could regulate extractive industries and provide a 'jumping off point' for exploitation and

exploration of the little known western edge of 'Deseret' (Blair et al. 1996). Young wanted to expand his empire westward in an attempt to discourage Gentile settlement of the area he envisioned as a 'State of Deseret' which included most of the Great Basin and extended to the coast of southern California. The mission was also to provide support for navigation of the Colorado River and be part of Young's planned cotton growing empire (Gratton 1998).

In January of 1865 the first colonists arrived, led by Thomas Smith, and within days the colony of St. Thomas was home to 45 families. Between 1865 and 1870, seven settlements were established along the Lower Virgin and the Muddy Rivers: Beaver Dams, St. Thomas, Overton, St. Joseph, West Point, Mill Point, and Simonsville. (McClintock 1921). St. Joseph (now Logandale, Nevada) was established in 1866 (12 miles upstream from St. Thomas) and the next year had 151 acres under cultivation. The primary crop was cotton but subsistence crops such as wheat, corn, orchards and vinyards were planted (Ezzo 1996). Simonsville was established in December of 1865 south of St. Joseph. By the spring of 1866 a grist mill used to grind wheat, corn and salt had been constructed at Simonsville (Fleming 1967). Steamers made regular runs from the mouth of the Colorado to Callville hauling freight bound for the Mormon settlements until at least December of 1866. The landing at Callville ceased to exist by 1869 because navigation of the river was not possible during periods of low flow. In addition, the combination of the cost of building a road from Callville to St. George, and news of the transcontinental railroad made the landing obsolete (Ezzo 1996).

West Point was the only settlement to be established in the upper part of the Muddy River Valley. In 1867, an abortive attempt at settling the upper valley was mounted by immigrants from the Beaver Dams area to the north. A town site was selected in the upper valley and 15 families moved from the fort. Later that December, it was determined that the settlers were susceptible to Indian attack as the Native Americans already living and farming in that part of the valley, were openly hostile about the new settlement. The small colony was ordered by Brigham Young to return to the fort at New St. Joseph. All but five families complied and either relocated at New St. Joseph or to went to their former homes in the north (White 1990).

In the fall of 1868 a second town site, also to be known as West Point, was selected and surveyed in the upper valley and by June 1869, 20 families resided there with wheat and cotton under cultivation. The 1870 census enumerated 138 people at West Point (US Census 1870). The colony was short lived, lasting approximately two years as a flood occurring in 1870 destroyed many of the crops, forcing some settlers to abandon the site. There were, however, a few people still residing at West Point when the Muddy Mission was finally dissolved in 1871 (White 1990).

Missionaries camping at the New St. Joseph Fort were instructed to build a city on the sandy bench above the river and adjacent to the fort (Its construction would be the first planned city in southern Nevada). After considerable hesitation, they began to dig seven miles of canal to provide water to St. Joseph City. Terrible hardship was endured by all as seasonal winds destroyed each attempt to tame the shifting sands and provide water to the city plots. Temperatures were unrelenting and when there was water in the ditch for use, it caused great illness and sores to occur on all residents within the community. Hauling water from the Muddy River most of the time, residents built their

small houses on the bench as they continued to farm the bottom lands (Blair and White 1999).

By 1870, the Muddy Mission as a whole was approaching destitution. In the fall of that year, Brigham Young made a long anticipated appearance to the distressed mission (Blair et al. 1996, 1997); Blair (2004). Upon observing the impossible living conditions, Young released the settlers from their mission and in December 1870, the people of the Muddy decided to abandon the location. The only dissenting voice was that of Daniel Bonelli who remained in the area with his family. In 1871 over 600 colonists returned to Utah leaving behind 150 homes, irrigation canals and farms (Fleming 1967; McClintock 1921). For a more detailed account of Mormon expansion and the Muddy Mission see Blair et al (1996, 1997); Blair (2004); Gratton (1982); McCarty (1981); and White (1990).

European-American Resettlement

The Virgin and Muddy River valleys were abandoned by Euro-American settlers for less than a decade. Shortly after the mission was vacated, non-Church members moved into the area to lay claim to the abandoned farms and homes and late in the 1870s, a number of the original settlers returned to the area. Without the constraints imposed by the Church leadership, the area had become much less isolated in a few intervening years; therefore, the resettlement was more successful than the first. Mining boom camps at Eldorado Canyon and Pioche provided nearby markets for farmers on the Muddy. While the Union Pacific railroad did not reach Moapa until 1904, in 1880 the Utah Central Railroad from Salt Lake had reached Milford, Utah, just 70 miles from the Muddy (Myrick 1992). In 1880, the widowed Elizabeth Whitmore moved into the area with her young son Brigham. She purchased what is now the Overton townsite for \$4,000. The same year, Ute Warren Perkins and his family moved to the area from St. George, Utah. Perkins was hired by Elizabeth Whitmore to clear her ranch, construct irrigation ditches and handle livestock. The extensive Perkins family went on to become one of the most influential families in the area (Hopins and Evans 2000).

Agriculture and Open Range Ranching in the Moapa Valley

For the first 35 years after the return of settlers, the valley remained dependant on regional markets. The opening of the San Pedro, Los Angeles and Salt Lake railroad to Moapa in 1904 created more distant distribution for Moapa Valley farms producing a booming agriculture industry (LVA 6/17/1905: p1). At the turn of the 20th century orchards, vineyards and a variety of row crops were cultivated in the valley (Olson 1984). More than 2,000 head of cattle were being raised and approximately 3,500 acres were under cultivation in the Muddy River and Virgin River Valleys by 1905 (Sterner and Ezzo 1996). In April 1905, the Moapa Improvement Company purchased a 600 acre ranch at St. Thomas and was planning to grow early vegetables, melons and grapes for the northern market (LVA 4/7/1905: p1). By August, the Company was shipping between 75 and 100 crates of cantaloupes per day. By the end of the season they had cleared \$2,000 on cantaloupes alone. Other produce shipped by the company to Salt Lake included watermelons, onions and tomatoes. It was reported that of the 15,000 acres of good agricultural land in the Muddy and Virgin Valleys, only a quarter was under cultivation (LVA 8/5/1905: p1; LVA 8/19/1905: p1). A wide variety of vegetables and fruits grew very well in the valley which was capable of producing five crops of alfalfa during the summer in addition to wheat and a good late season crop of corn (LVA 2/19/1906: p1).

Despite the valley's richness, Moapa's agricultural economy was dependent on the railroad which was not always reliable. Storms repeatedly washed away tracks preventing produce from reaching markets. These events were extremely costly to area farmers. The *Age* urged the Railroad Commission to require the railroad to build their tracks above high water and 'maintain a decent service' (*LVA 3/16/1907: p1*). The reliance on the railroad and the general isolation of the area was demonstrated in 1907 when a storm demolished the rails and made the roads impassable. The crisis was reported in the *Los Angeles Times [LAT]*:

Famine confronts the inhabitants of the Muddy River Valley and adjacent mining camps...as a result of long continued wash-outs on the Salt Lake Railroad. Moapa...has been gutted of all foodstuffs and grain. Warehouses are empty and the railroad is unable to rush long overdue cars of merchandise to relieve a situation that has become serious. Down the valley of the Muddy the towns of Overton, St. Joe and St. Thomas are practically isolated, cut from the world. Three hundred people have been compelled to go on rations, and all stock has been turned into the hills. Inhabitants at those points are unable to reach Moapa or haul supplies between the respective towns. Bridges have been swept away and all roads are impassable. Families are pooling their larders and restricting consumption to a bare sustenance in order to tide over the famine.... Thousands of acres of land have been flooded that was never flooded before. The damage to crops will exceed anything in any memory of this locality.... Acres of garden truck are rotting because the farmers are unable to convey their crops to the railroad (LAT 3/31/1907: p1).

Although the crisis was a result of natural forces, the county was held in part responsible for the consequences of the flood. After the advent of the railroad, freight teams that had previously hauled produce and supplies in and out of the valley were abandoned. Roads once utilized by the freighters were no longer maintained (*LAT 3/31/1907: p1*). Almost impassable before the flood, the roads were no longer useful and the railroad had become the sole means of transportation in the Valley. Another disastrous flood on January 1, 1910, destroyed railroad transportation for nearly six months. The possibility of not being able to ship their crops discouraged farmers from planting that season (*LVA 7/23/1910: p1*).

Another obstacle to farming in the Moapa Valley was the difficulty of transporting produce from the lower parts of the valley to the rail stop at Moapa. Approximately 80 percent of the arable land in the valley lay to the southeast of Logan (LVA 4/29/1911: p1) and much of the produce had to be hauled by wagon to the Moapa rail head over treacherous roads. In 1911, it was predicted that the shipment of cantaloupes from the lower part of the valley would exceed 200 cars, while the upper Valley would produce only 150 (LVA 4/29/1911: p1). The citizens of the valley lobbied for the construction of a branch railroad to connect Logan, and preferably to as far as St.

Thomas, 26 miles from Moapa (LVA 3/25/1911: p8). After many missed deadlines, the branch was completed in 1912 (see St. Thomas Branch discussion below).

Industries expanded in the Moapa Valley to support agricultural successes such as the replacement of a small canning plant operating in Overton. The new plant, built in 1917, had the capacity to process 30 to 40 tons of tomatoes per day (LVA 6/23/1917: p1). In 1929 Harry Anderson opened a creamery on Fremont Street in Las Vegas. At first, the milk was purchased from Moapa Valley dairies and shipped it in refrigerated trucks to Las Vegas (LVA 7/16/1929: p1). Later, Anderson purchased an alfalfa ranch near Mesquite and converted it into a dairy farm. Eventually Anderson's Dairy supplied milk to Boulder City for the workers constructing Hoover Dam and their families (Las Vegas Evening Review Journal [LVERJ] 11/24/1931: p3).

Regional subsistence farming took on added importance during the Great Depression (1929 to 1939) as displaced farmers, workers, and their families migrated west from the Dust Bowl in search of arable land to homestead. The Boulder Canyon Act of 1929 set in motion the construction of Hoover Dam which promised job opportunities for many of the nation's unemployed. These factors contributed to population growth in southern Nevada while the nation was sinking into depression (Jones and Cahlan 1975; Dunar and McBride 1993). With the construction of the dam just beginning, farmers in the Moapa and Virgin Valleys were encouraged to relocate before the waters inundated their land. The federal government was appraising land to be flooded and was looking at farmland in the Pahranagat Valley for relocation of the Moapa farms. Landowners were given cash payments by the government but were given the opportunity to lease the land back until inundation of their lands which was not projected to occur for over five years (*LAT 4/26/1931: pJ4*)

From the 1950's through the 1970's, large numbers of migrant workers came to work in the Moapa Valley. Due to a labor shortage in the United States during World War II, the government entered into an agreement with the government of Mexico known as the 'Bracero Program' (Miranda 1997). Under this agreement labor for farms and railroads in the United States was provided by Mexican nationals. The first major wave of Mexican migrant laborers into the Moapa Valley occurred in the mid 1950s and by the end of that decade the seasonal migrant worker population was between 1,500 and 2,000. During this same period the permanent population of the area was approximately 500 people (Miranda 1997).

In early 1959, a crisis loomed in the valley when the cotton crop in Arizona was destroyed by weevil. The migrant workers who normally worked the Arizona cotton fields moved on to Moapa before there was work available. In normal years, Moapa provided employment and housing for between 300 to 350 migrant workers, however the approximately 1,000 jobless workers made their way to Moapa and, with their families, were stranded, camping near Logandale (*LAT 2/26/1959: p2*). News of the plight of the workers and fears of a typhoid epidemic prompted the Nevada Governor to declare a state of emergency for the camp. Tents were flown in from Carson City and food and clothing were provided by St. Viators Catholic Church. Along with private donations, more than enough supplies were available for the needs of the workers. Excesses were then routed to the Indian reservation at Moapa (*LA Times 2/27/1959: p2*).

The sympathetic tone of the *Los Angeles Times* reporting of this crisis, and the outpouring of generosity, contrasts markedly with the report of the incident in the New York Times:

The migrant labor problem that has plagued the tolerant Mormon farmers of the Moapa Valley for the last several years has become the subject of study by Federal and state agencies. Harvesting of the onion crop has begun. This is the first of four annual crops raised in the agricultural valley at the junction of the Muddy and Virgin Rivers, fifty miles north of Las Vegas. There is work for those who wish it. One of the larger operators, who provides well built air cooled furnished barracks for his workers, asked for 100 workers recently to harvest onions. About 40 answered the call. Some worked only a few hours, collected their wages and headed for the nearest bar. Onion pulling is on a piece-work basis. One farmer said he paid one man \$8.10 for two hours work.

Annually, weeks before the crops are ready, hundreds of Mexican workers arrive in the valley, many in late model autos or trucks, despite warnings that there is no work yet available. The valley of fewer than 400 residences then finds itself besieged by demands for food and lodging. The generous religious folk have done what they could to alleviate the situation, donating considerable quantities of food to the unwanted migrants. This advance guard, for the most part, is composed of a horde that makes the rounds of Far Western harvest fields ahead of the contracted labor groups demanding handouts - but apparently having money to buy wine and gasoline.

A story was spread this year of a threatened typhus epidemic and starvation. None of this proved to be true. The typhus story resulted when one customer of a private water company, which serves a small number of the residences through meter, refused to allow the migrants to use - and waste - his high priced water. Actually, the majority of the citizens use water from natural sources, and no epidemics of any sort have resulted (New York Times 3/1/1959).

After 1970, the importance of farming declined significantly in the Moapa Valley. As the Valley's agricultural and ranching pursuits began to dwindle, recreational and tourist developments tied to Lake Mead have expanded.

The State Experiment Farm

In 1904, the 22nd session of the Nevada legislature passed an act establishing an experiment farm in the southeastern part of the state contingent upon suitable land to be provided by the people of Lincoln County. Ten thousand dollars was appropriated for its maintenance for the years 1905 and 1906 (*LVA 8/13/1910: p1*). The purpose of the farm was to expand and diffuse knowledge about agriculture and horticulture in a semi-tropical

climate. The Moapa Valley was selected as the location for the farm. As reported in the Los Angeles Times:

The products of the valley, fostered by the climate and rich soil, are truly wonderful, as demonstrated by the present tillers of the earth. Into what state of perfection they may be brought after careful experimentation has shown just what the soil is best adapted to raising, and in what manner the crops shall be cared for and irrigated, can only be conjectured (*LAT* 12/24/1905).

In addition to the agricultural richness of the area, Moapa was deemed a desirable location because the proposed experimental farm received widespread support from the local residents and a number of properties were offered (*LAT 12/24/1905*). Governor Sparks appointed a special commission to oversee the development and operation of the farm. This commission consisted of Col. H. B. Maxon, Prof. Gordon H. True of Reno, and Phil. S. Triplett of Wells. The commission chose eighty acres near Logan (now Logandale) which was donated to the state by Charles Cobb, H. B. Mills, and H. H. Church (*LVA 8/13/1910: p1; LVA 1/6/1906: p1*). The condition of the land at the time was described in the *Las Vegas Age* as "...mostly covered with mesquite and screw bushes and a thick tough sod called 'siccatone'". This sod is so tough that one can hardly cut through the top with an axe" (*LVA 1/6/1906: p1*). In November, 1905, the farm was turned over to the Nevada Agricultural Experiment Station.

The first two years were occupied with preliminary preparations including clearing and leveling land, and ditch construction; little in the way of experimentation was accomplished (LVA 8/13/1910: p1). In 1906, the only 'experiment' being undertaken on the farm was a dubious venture; "Foreman Gooding is experimenting on the length of time it takes to starve a sidewinder to death, having had one in a stove boiler over a month" (LVA 5/5/1906: p6). The outcome of this experiment is unknown. Early in 1906, the farm had been cleared and leveled (LVA 1/27/1906: p6; LVA 2/10/1906: p5) and Sam Wells had been awarded the contract for fencing the property (LVA 2/19/1906: p1)

The 23rd session of the legislature appropriated another ten thousand dollars for 1907 and 1908. Between \$4,000 and \$5,000 went for the construction of a residence and the purchase of a team. Ten more acres of land were leveled, two orchards and a vineyard planted. Several permanent experiments were begun (*LVA 8/13/1910: p1*). Despite these accomplishments, there was apparently some difficulty disbursing the funds to the farm in a timely manner. In February of 1908, H. H. Church published the following letter:

Replying to yours of the 20th last, in regard to Lincoln County Experiment Farm. I do not know that any of the Farm's money is tied up in a suspended bank, or in what bank the money is. However, we have been obliged to suspend all building operations, and expense bills including October, are yet unpaid. Our men working on the farm have not had pay since that date. The only reason given us is 'money stringency'.

We have no blooded stock on the farm yet, except a span of three quarters Norman work horses, more attention is given to agriculture and horticulture than to animal husbandry.

We are arranging to put out five acres of orchard and vineyard this season which will include one half acre of raisin grapes, fifteen varieties of table grapes, one half acre each of Bartlett pears, Early Crawford peaches and Calimyrna figs, besides several varieties each of peaches, pears, plums, apricots, apples, pomegranates, oranges, walnuts, almonds, pecans, shade and ornamental trees for experimental purposes.

We are also testing at present some thing over 50 varieties of alfalfa, including a dry land alfalfa introduced from the arid portions of western Asia. We also have one fourth acre of lettuce nearly ready for the market and one fourth acre of radishes, and one half acre of tomatoes under way, and about 35 acres of barley, oats, wheat and alfalfa for experimental and feeding purposes.

Very Truly, H.H. Church, Sec'y Board of Control (*LVA 2/1/1908: p1*)

The legislature continued funding the Farm, appropriating \$12,000 for 1909 and 1910. The residence was completed, more acreage was cleared and leveled and the planting of orchards while experiments with trees, vegetables, forage crops, green manures and cereals continued. As of August 1910, 60 acres of the farm were under cultivation. (LVA 8/13/1910: p1). In 1912, the Farm expanded from planting to husbandry with the purchase of 'blooded stock' which was expected to upgrade the dairy cattle of the valley. The purchase included one mature cow, costing \$300 and four yearling heifers for \$150 each (LVA 5/18/1912: p1). By 1921 the State Experiment Farm had become county property. The county was making arrangements to lease the property for a term of two to three years, (LVA 6/11/1921: p1) however, in 1925 the property and all attachments, including 80 shares of Muddy Valley Irrigation stock, was sold at public auction (LVA 7/18/1925: p6).

Ranching

The historic period theme of ranching is physically manifest in the Logandale Trails project area in the form of previously documented corrals and range fences (White and Blair 2001; Winslow and Wedding 2004). However, the historical record of ranching in Logandale and the greater Moapa Valley is sparse. Ezzo's (1996) in-depth cultural context for the Moapa Valley includes a section titled Ranching and Farming. The discussion of *specific* ranching activity is limited to a statement acknowledging that "By the middle of the 1870s, ranchers had appropriated most of the land accessible to water using national land laws"; and that "In 1880, Lincoln County [portions now Clark County] listed 96 farms maintaining horses, cattle, dairy cows, and swine" (Ezzo 1996:117). The mention of "96 farms" maintaining livestock is the core of the problem within the historical record; range ranching was integrated with agricultural farming

practices. "Southern Nevada ranchers, like most frontier farmers, generally operated a combination livestock, grain and crop operation" (Weber 1995). This was a marked contrast to northern Nevada where livestock ranching involved dedicated enterprises, more closely resembling the large cattle operations of Texas.

In the 1860s, the average farm size in southern Nevada was approximately 617 acres encompassing sufficient range land for grazing livestock (Weber 1995). By 1870 the average farm size had declined to 201 acres as agricultural pursuit of crop raising began to displace larger livestock herds (Weber 1995). The valley's farmers made a living growing what their families required, plus a small surplus to sell to area miners for a meager profit. This marginally better than subsistence production approach included livestock as well as grain and crop harvests. Farming and ranching were both hindered by two factors: water and transportation. Although crop lands were networked by irrigation canals to the Muddy River, the Moapa Valley did not have the additional water resources to support large herds of livestock. Valley ranching growth was further restricted by the lack of a rail system until well after the turn of the Twentieth Century, limiting access to market outlets in southern Utah or southern California

In 1910, the United States Federal Census documented 17 households in the town of Logandale. Of the residents, only William Ganes listed his occupation as a range stockman. Nearby Overton tallied 57 households, again with a single ranch stockman - Bryant Whitmore. The 1920 Census catches a glimpse of a growth in livestock populations in the valley following the construction of the St. Thomas Branch of the Union Pacific Railroad which opened market access to Las Vegas. Of 16 households enumerated in Logandale, five men list the occupation of Livestock farmer: Samuel Mills, Hyram Mills, William Perkins, Mads Jorgensen, and a man named Whipple. Of the 70 households in Overton 10 include men with livestock-related occupations. Rexford Perkins lists an occupation of cowboy and cattleman, while Lionel Lewis and Bryant Whitmore are cattlemen for ranches. Ephriam Snyder has developed a dairy operation in the valley. Ute Perkins, Smauel Conger, Willard Jones, Joe Perkins, George Roseberry and Edwin Marshall are list there occupations as farmer with general livestock.

Olson (1986:33) suggests that drought and overgrazing by the 1930s curtailed ranching activity and gradually phased out ranging of cattle. The flux of livestock is again noted in the Census listings for 1930. Logandale doubles in size to 36 households but occupations show only one cattle stockman - Joseph Adams. Overton's population also increased; but of 84 households enumerated, only three cattle stockman (Frank Perkins, Ethen Swapp, and Joseph Perkins) appear among the Census listings. Although some of the cowboys and cattlemen found secondary employment during the Hollywood era of the valley's history, most farming and livestock families in the valley continued a trend towards smaller acreage and crop specialization efforts throughout the remainder of the Twentieth Century. Even after the demise of the State Experiment Farm, for most Moapa Valley operations "scientific farming" techniques, diversification, and experiments were the norm (Weber 1995).

Development of Irrigation

The richness of agricultural production in the Moapa Valley could not have been accomplished without irrigation. The importance of the westward Mormon expansion in

the development of dry-land irrigation cannot be overstated. Although irrigation of dry land for agriculture purposes has ancient roots in both the new and the old worlds, the first known instance of dry land irrigation by European Americans in the western United States was not until 1847 when; "Mormon colonists of Utah first diverted the waters of City Creek, near Salt Lake City, for the purpose of irrigation in the summer of 1847" (Hess 1907:17). The success of irrigation farming in the arid west is evidenced by the enormous success of many Mormon colonies in the face of extreme hardship and isolation. The Mormons entered Utah in the summer of 1847 and within 30 years they had established more than 300 settlements based on irrigation agriculture. Irrigation agriculture facilitated the "largest planned immigration to cross the North America in the Nineteenth Century" (Taylor and Arrington 1958).

The occupation of unfamiliar climates in the arid west led directly to innovation of new methods of making the land productive. In turn, this development eventually led to a new system of laws regulating irrigation practices.

Of special significance, is an independent and scientific development of rights of user in inland waters, and, at the same time, and unconscious recognition of the fundamental principles of a social theory of property, in so far as property may be made to comprehend rights to the use of streams, lakes, submerged waters, and glacial snows for the purposes of agriculture and mining. In spite of more or less general recognition of the postulates of the common law of England, contemporary with early Anglo-Saxon sovereignty, the innovation was facilitated by virtue of the former prevalence of the civil law and the lapse of recognized precedent incident to the transfer of sovereignty from France, Spain, and Mexico (Hess 1907:17).

The typical Mormon agricultural pattern consisted of farm villages comprised of a townsite located in the center of 5,000 to 6,000 acres of farmland. Housing plots in town were distributed by the drawing of lots while farmland was allocated based on family size. The distribution of water was controlled by town authorities and a 'water master' was employed by the people. Water rights were allocated with the land and were inseparable from that land (Ganoe 1938). Community labor organized by the church was responsible for the development of irrigation in Utah until the 1890s when capitalistic development of irrigation began to take place (Walker 1899).

Irrigation agriculture was attempted by the earliest of the Muddy Mission settlers with mixed results. Irrigation techniques familiar to the Mormons were tailored for environmental conditions in the Great Basin and were not well suited for the area. Beginning in the fall of 1866, the residents of Sand Bench struggled to complete an irrigation ditch across miles of drift sand to Saint Joseph City. By the winter of 1869 the ditch was deemed a failure and the settlers had been moved off the bench, where they had been ordered to settle, relocated back onto the valley floor. Because conditions in the Virgin Valley made the construction of irrigation ditches difficult, towns were built near the river in the valley bottom, rather than on the benches above the floodplain (McCarty 1981).

By 1905, farmland in the Moapa Valley was watered by a complex system of private and community constructed irrigation ditches. Three ditches at St. Thomas totaling six miles, irrigated about 500 acres of land. Six ditches in Overton, with eleven aggregate miles in length, watered 776 acres. Five ditches consisting of five miles of ditch, irrigated 421 acres in Logan (LVA 10/7/1905: p1). In accordance with the Mormon model, shares of water were typically attached to the land (LVA 2/19/1906: p1). The Muddy Valley Irrigation Board controlled and maintained the ditch system (LVA 12/10/1910: p8). In 1908, a Mr. Angel was the water master and the water company was expanding and improving on the ditch system (LVA 3/21/1908: p6).

Some water rights were also managed by the Nevada Land and Livestock Company. In 1911 that company had subdivided 1,000 acres of land into 10 acre plots to be sold for \$100 per acre. Five shares of primary water rights and 10 of secondary were attached to each plot. The water rights had been secured by the company from the State Engineer (LVA 9/30/1911: p1). In 1913, the Nevada Land and Livestock Company assigned all its water rights to the Muddy Valley Irrigation Company which then became the sole distributor of water from the Moapa River at Overton and all points below (LVA 7/13/1913: p1).

Mining

Mining in the Virgin and Moapa Valleys area included both metallic and nonmetallic minerals. The extraction of, and exploration for, precious metals such as gold, silver and copper, attracted prospectors to nearby mining districts in the early part of the 20th Century. The lure of riches led to a cycle of small booms that were fueled by 'gold fever' and attracted waves of prospectors. However, it was the nonmetallic minerals (industrial minerals) that played a substantive role in the economic development of the region (Sterner and Ezzo 1996).

Non Metallic Resources Salt

Salt mining has been an important enterprise in the area since well before the appearance of European-Americans. The natural salt deposits of Salt Mountain on the west side of the Virgin River between St. Thomas and Bonelli's Ferry, were mined by the Native American groups that inhabited the area prehistorically; and by the Mormons who settled in the mid 19th century (Sterner and Ezzo 1996). Evidence that the prehistoric inhabitants of the area were regularly mining the salt was found at the Salt Cove Salt Mine as well as at Pueblo Grande de Nevada. Throughout the 1920s, archaeologist Mark Raymond Harrington recorded a series of salt caves in the vicinity of Salt Cove Salt Mine that provided extensive evidence of aboriginal exploitation. Many of the salt caves recorded by Harrington are now submerged under the waters of Lake Mead (Seymour and Simpson 1982).

This deposit was also exploited by the Mormon colonists who occupied the area in the latter half of the 19th century. Diaries reveal that the settlers traded salt to mining camps in the Pahranagat Valley (Ezzo 1996). It is also suggested that salt was traded by the Indians to the settlers. *The Los Angeles Times* stated:

In the old days Salt Mountain was the principal saline supply point of Southern Utah and Nevada, and the article was conveyed to the settlements for a long time by the Indians, who carried the crude deposit in sacks upon their backs to the whites, to whom they traded it for such articles of food and wearing apparel that they did not themselves possess. The whites, in turn, would "boil it down" and refine it for domestic use. For years it was hauled into St. George by freighters who quarried it from the mountains and retailed it at ten cents per pound (*LAT 4/14/1901: p4*).

After the abandonment of the Muddy Mission in 1871, Daniel Bonelli mined deposits in the area and supplied salt and agricultural produce to mining camps. He established a ferry service near the confluence of the Virgin and Colorado Rivers (Ezzo 1996). Bonelli formed the Virgin River Salt Company and operated the mine and mill for many years (*LVERJ 6/24/1937: p1*). Salt mining continued well into the 20th century. In 1901 it was reported by the *Los Angeles Times* that capitalists from Utah and Nevada located a large section of Salt Mountain near St. Thomas. The principal locators, including Nevada congressman Cleveland and R. C. Lund of St. George, Utah, reportedly intended to build a large refinery and ship the product (salt) to southern California (*LAT 4/14/1901: p4*).

In 1905 valley residents thought that salt mining would eventually be one of the most important industries in the county (LVA 8-19-1905: p1). In 1912 W.T. Neel and M.J. Rogers of Ventura Cal, and E. F. McGonigle of Los Angeles made application for a mineral patent on the Lucky Boy and Last Chance salt placer mining claims in the St. Thomas Mining District.(LVA 8/24/1912: p5). In 1926 the Union Salt Company, operating near St. Thomas, had excavated a tunnel for 200 feet and was developing an 80- foot thick bed of salt. A mill was constructed on the property in 1926 that employed 20 men. The salt produced by Union Salt was marketed in Los Angeles (LVA 7/31/1926: p; LVA 10/9/1926: p4). In the late 1920s, the Virgin River Salt Company was leasing a salt mine four miles south of St. Thomas, and in 1929 was making plans to restart the mine after a year of idleness (LVA 1/29/1929: p3). The Virgin River Salt Company was in operation and held annual stockholders meetings until at least 1931 (LVERJ 8/27/1930; LVERJ 9/7/1931: p5). The company shipped a small amount of rock salt to Los Angeles in 1932 and for a number of years about 200 tons was mined per year for use by local stockmen (Vanderberg 1937). When the Virgin River Salt Company went out of business, local residents continued to exploit the mine sporadically. Salt mining in the valley came to a halt in 1937 with the inundation of the salt deposits by the rising waters of Lake Mead. By June 1937, although the salt mine was not covered, the road was under water and the only way to access the mine was by boat (LVERJ 6/24/1937: p1). Today, remnants of the salt mine reappear when Lake Mead water levels are low at a place called Salt Cove.

Gypsum Mining

Discovery of non-metalic deposits in the vicinity of the project area resulted in the formation of the Moapa Mining District. The district is generally situated in the northern segment of the Muddy Range, southeast of Moapa, Clark County. Also known as the North Muddy Mountains, Big Muddy, and Riley, the Moapa District includes the North

Muddy Mountains (Tingly, 1992). Gypsum was the prime mineral being mined in the district, although to a lesser degree borax, magnesite, silica and uranium were also mined. The first gypsum deposits were discovered in 1919, and were extensively mined. The White Star Plaster mine was the largest and most productive mine in the area and led to the formation of the Hupton mining area. The mining of gypsum also contributed to the development of the town of Logandale (Ezzo 1996:11-112).

Hupton existed near present day Glendale, about three miles southeast of Moapa, and was named for A.C. Hupp, a White Star company official. This company owned and operated mining community was founded in the early 1920's by the White Star Plaster Company of Los Angeles (Hafner 1967). Gypsum was mined and processed at Hupton for the production of plaster. The Hupton community itself was considerably small, consisting of the plaster mill, a company owned boarding house, pool hall, general school, a post office and a small amount of employee housing located in a narrow canyon. Early on, the mined gypsum was hauled by wagon team to the processing plant, but later a short spur line was added to the St. Thomas Branch rail alignment connecting Also, a narrow gauge railroad was the Arrowhead Siding directly with Hupton. constructed, circa 1922-1923, extending north from Weiser Valley and connecting with the same branch line at the Jackman Siding, thereby providing additional sources of gypsum to the plant at Hupton (Olsen 1986). This short-lived mining operation began to bounce checks in 1925, and the operation closed down within two years after financial difficulties began. Further discussion of the mining operations of the White Star Plaster Company can be found below.

Although gold and copper deposits were still the main focus of mining in the Moapa Valley, gypsum was attracting attention as early as 1905 when large deposits were located just south of the town of Moapa (LVA 8/19/1905: p1). The gypsum deposits in the Moapa Valley are in the Moapa District situated in the north part of the Muddy range. They occur near the St. Thomas branch of the Union Pacific Railroad; and the product was shipped on that branch. Although gypsum deposits are common in Nevada, statewide only four plants were in operation in 1923, and only one was located in the Moapa Valley (Lincoln 1923:273).

In 1910, the Moapa Gypsum Company was organized by Mr. J. Bouse. Bouse purchased 640 acres from James Logan, J. A. Enger, Charles Feldt and J. T. Sprague, all of Moapa (LVA 7/23/1910: p1). The property contained large deposits of gypsum with no over-burden which made extraction easy and profitable. The deposit was located two miles from the railroad at Moapa Station contributing to the profitability of the deposit. The company was contracted to ship 4,000 tons per month to cement manufacturers in California, and a screening and crushing plant with a capacity of 100 tons per day was in operation. The anticipated benefit to the community was the \$3000 to \$4000 in payroll to local workers per month (LVA 7/23/1910: p1). By October of 1910 the company was shipping three carloads daily from the mine to the railroad station using 8 four-horse teams (LVA 10/15/1910: p4) and the Salt Lake and San Pedro railroad was surveying a branch line to the gypsum mines (LVA 10/15/1910: p1):

The engineers on the 'gyp' mine survey are progressing with the work to the mines two miles from Moapa. A force of 14 men are working and they expect to get through in about three weeks, when about 100 men will be employed grading and laying track. The revenue from this source should also improve the business of local merchants to some extent (LVA 10/22/1910: p1).

The Moapa Gypsum Company constructed a mill near Logan that was predicted to employ 75 men and produce 100 tons per day of high grade gypsum-plaster (LVA 8/2/1913: p1). The deposits worked by White Star Plaster Company were located on the St. Thomas Branch 3.5 mile east of Moapa. A mill was located about 1.5 miles from the deposit. In 1922 White Star Plaster shipped an average of 3,000 tons per month to Los Angeles (Lincoln 1923:22, Vanderberg 1937). White Star operated two major gypsum deposits in the Moapa Valley. White Star 1 is located in Sections 2 and 11, in Township 15S, Range 66E, at the north end of the North Muddy Mountains. White Star Plaster produced plaster from 1919 to 1923 at a mill located in the NW 1/4 of Section 11. For the first two years, gypsite from White Star 1 was processed at the mill. White Star 2 is located in the NW 1/4 of section 18 in Township 15S, Range 67E, on the west flank of Weiser Ridge. Surface workings include 3 shallow open pits covering most of the 1,500 foot exposed strike length of gypsum and about 50% of the production from this deposit was from underground recovery. The deposit produced a total of approximately 100,000 tons. White Star 2 was the source of gypsum for White Star Plaster mill from 1921 to 1923 when the plant closed (Papke 1987). By 1923 the White Star Plaster Company was the only mining company still operating in the Moapa District (Lincoln 1982).

The third major gypsum deposit in Moapa Valley is the Anderson (or January) gypsum deposit located about five miles south of Moapa in the SW 1/4 of Section 31 in Township 15S, Range 67E in the North Muddy Mountains (Papke 1987). In November of 1911, Harrison Anderson and others filed a notice of forfeiture against W. A. Crawford, laying claim to the New Chance placer claim, January Gypsum placer claim, January No. 2 Gypsum placer claim and Best Gypsum placer claim (LVA 11/2/1912: p2):

Notice of Forfeiture: To W. A. Crawford..notified we the undersigned have expended during the years of 1909, 1910, and 1911, 100 dollars each year on each of the following mining claims: New Chance Placer Claim, January Gypsum Placer claim, January No. 2 Gyp. placer claim, Best Gypsum Placer claim...that such expenditure was made for the purpose of holding said claims under the provisions of Section 2324 of the revised statues of the US..concerning annual labor on mining claims...that of such expenditure you have furnished no part or portion in labor, material of money. You are hereby notified that if within 90 days after the publication thereof, you fail or refuse to contribute your portion of said expenditure as co-owner which amounts to \$12.50 for each of said claims for each of the years 1909, 1910,1911,....your interest being 1/8 interest in each of said claims will become the property of the undersigned, your co-owners who have made the expenditure required....signed by John M. Thomas, W. R. Anderson, Harrison Anderson (LVA 11/2/1912: p2).

In 1913 Anderson and his associates sold the gypsum property to Los Angeles contractors Tracy, Calder and Johnson. It was reported that the new owners planned to

put a crushing plant on the property and ship the raw material to their mill in Los Angeles (LVA 11/22/1913: p1). This area was explored by a few shallow prospect pits and one adit but no production emerged from this deposit (Papke 1987). The nearest siding on the St. Thomas branch was Jackson Siding, four miles east of the deposit. In 1939 Pacific Portland Cement applied for a patent application in the St. Thomas mining district, in Sections 30 & 31, T 15S, R67E (LVERJ 1/29/1940: p7). A land patent for the property was issued to the Pacific Portland Cement Company in 1944 (BLM GLO records accessed electronically on December 2004). A deposit "occurs in the Muddy Mountains about 2.5 miles southwest of Comstock, Nevada. The deposit is 3.5 miles from the Union Pacific RR. C. C. McDonald of Overton and associates own 320 acres, and the Pacific Portland Cement Co. owns 640 acres, the latter purchased from McDonald in 1922"(Vanderberg 1937:53).

In 1914, the Rex Plaster Co. took a lease on the Etna Cement and Plaster Co. deposit, five miles west of Logan. They constructed a road from the deposit to the railroad and built bunkers seven miles from Moapa on the St. Thomas Branch. Three four-horse teams hauled sixteen tons of gypsum per trip. The gypsum was transported to the company's mill at Fillmore, California (*LVA 2/14/1914: p4*). Rex Plaster shipped a small amount of gypsum from this deposit circa 1917, but by 1923 the deposit was not active (Lincoln 1923, Vanderberg 1937). This property encompassed an area two miles long by one-half mile wide running north/south through the middle of T16S, R66E (Jones 1920).

In 1920, Rex Plaster Co. owned a large gypsum deposit in the Muddy Range south of Moapa. This deposit was about five miles from the nearest shipping point on the St. Thomas Branch. The deposit was two miles long and one-half mile wide running north/south through the middle of T16S, R66E (Jones 1920 in Stone *et al.* 1920).

Silica Sand Mining

Silica sand mining in the Moapa Valley began in the latter half of the 1920s. This development grew of the congruence of a number of factors: the presence of a burgeoning glass industry on the west coast, a plentiful water supply, and huge deposits of high grade white sand and lower grades of pink sand. One of the requirements for the production of quality white glass sand is a steady supply of water for washing to remove impurities. While white sand deposits occur elsewhere in the county, the co-occurrence of large sand deposits and a reliable water supply; the Muddy and Virgin Rivers made the production of high quality white sand viable in the Moapa Valley (Vanderberg 1939). The existence of the St. Thomas branch of the railroad was crucial to the development of this industry. The branch line was highly anticipated by both silica and gypsum concerns as well as the agricultural industry in the Valley. Large deposits of high-quality silica sand in the Moapa Valley were mostly unexploited until the development of a market on the Pacific coast. In the late 1920s the Pacific coast had an established glass manufacturing industry however, it relied on Belgian sand. The huge silica deposits in Moapa and their relative proximity by rail to Los Angeles, stimulated interest in developing this new source of silica sand to provide for the glass industry (LAT 7/23/1928). In October of 1928 the Southern Glass Company of Los Angeles contracted for delivery of 5,000 tons of sand for bottle and jar manufacture from the St. Thomas deposit (LAT 10/7/1928: pE3).

In 1930, the American silica industry was given a boost by the implementation of a tariff on foreign silica. This \$2.00 per ton silica tax effectively removed any Belgian competition. Prior to this tariff, in 1930, the Spartan Company shipped approximately 20,000 tons of sand a year out of their Moapa Valley plant to the Los Angeles Market (LVERJ 3/11/1930: p1; LVERJ 4/17/1930: p1). By 1937, total production from the St. Thomas district deposits topped 200,000 tons. The average monthly production in 1937 was 2,500 tons of washed white sand and 1,000 tons of untreated pink sand (Vanderberg 1939).

Spartan Silica Co.

The Spartan Silica Co., later Morledge and Veitch, produced the bulk of the white sand in the valley (Vanderberg 1939). The Spartan Silica Company based in California, gained control of large silica deposits and a mill site in the Moapa valley near St. Thomas. In 1928 the company filed a trust deed for \$47,000 with the Clark County recorder. The funds were earmarked for securing more claims and increasing production in the Moapa Valley (*LAT 4/30/1928: p15*).

By 1934 Fred Morledge and Lloyd Veitch began operating the 'old' Spartan silica plant (LVERJ 3/5/1936: p4). Morledge and Veitch operated a washing plant five miles south of Overton on the St. Thomas branch. The company controlled the right to appropriate water from the Muddy River to supply the washing plant (LVERJ 8/11/1936: p4). Their white silica sand deposits were located 3.8 miles southwest of the plant. In 1937 the plant was producing 2,500 tons of white sand per month and employed 25 men (Vanderberg 1939). In July 1937 Spartan Silica shipped approximately 5,000 tons of sand, while their main competition, Nevada Silica Sand, shipped about 1,500 tons. At the same time, another silica operation, the Nun brothers Company, had completed the third silica treatment plant in the valley (LVERJ 8/17/1937: p2). In August 1937, the Morledge and Vietch plant was burned to the ground throwing 40 men out of work (LVERJ 8/21/1937: p2). The company made arrangements with the Nun brothers to process and ship the sand from their deposits (LVERJ 8/24/1937: p2, LVERJ 9/2/1937: p2). Less than three months after the Spartan mill was destroyed by fire, the Morledge residence located on the property, also burned to the ground (LVERJ 11/6/1937: p1). The Moapa Minerals Company, owned by Morledge and Veitch began rebuilding the silica plant on the same site in December 1937 and the new plant was in operation in early 1938 (LVERJ 12/18/1937: p3; LVERJ 2/7/1938: p2).

Nevada Silica Sand Co.

The second major silica producer in Moapa Valley was the Nevada Silica Sand Co., controlled by Harold J. Stocker and his mother Mayme Stocker beginning in 1934. This deposit was located north of Overton, about four miles west of Tokio Siding on the St. Thomas Branch. The 160-acre deposit was leased from the owner, Fay Perkins of Overton. A washing plant was located 5 ½ miles from the deposit, 1 ½ miles south of Tokio Siding (SW1/4, SE 1/4, Section 22, T20S, R61E)(Vanderberg 1939). In 1937 Nevada Silica Sand shipped an average of 40 carloads of 50-60 tons each, per month, to glass manufacturers in Los Angeles and San Francisco (LVA 12/21/1937: p8).

Smaller producers of silica included W. R. Cozart who owned 800 acres of white silica sand southwest of Overton. In 1927-1928 this deposit shipped 112 carloads of

sand. The Nun brothers leased the property in 1937. Paul and Greg Nun constructed a washing plant on the St. Thomas branch several miles south of Overton. U. V. Perkins of Overton held unpatented claims on a deposit of pink sand 3.5 miles west of Logandale which was leased to Morledge and Veitch who were shipping about 500 tons per month. This material was hand shoveled into trucks and hauled 3.5 miles to a railroad spur (possibly referring to Amber siding) for shipment (Vanderberg 1939).

Two of the major silica producers in the Valley went on to be important figures in the southern Nevada. After moving to Las Vegas in the 1950s, Fred Morledge became a partner in the El Cortez Hotel and was involved in the construction and operation of the Showboat Hotel. He was a member of the Hualapai club in Las Vegas, whose members included important political figures in the state including Pat McCarran, Alan Bible and Howard Cannon. Moreledge's daughter Carolyn, later Carolyn Sparks, was a university regent (LVRJ 11/23/1991: p1).

In addition to being an important figure in the silica-sand industry in Moapa Valley, Harold Stocker and members of his family were early Las Vegas pioneers in the gaming industry which has come to dominate the state of Nevada. Stocker served one term on the Clark County Board of Commissioners as a Democrat and later went on to be the chairman of the Republican Party in the 1950s.

Borates

Two borate deposits occur in the southern part of the Muddy Mountain mining district: one in White Basin in the southeast Muddy Mountains, and the other 12 miles away near Callville Wash. These deposits are a borate called colemanite which was commercially profitable for a very short period of time. In the 1870's borates were chiefly obtained from playa deposits. The 1887 discovery of colemanite in Death Valley, supplanted the exploitation of playa deposits (Vanderberg 1937). In 1920, John Perkins of St. Thomas located colemanite deposits in White Basin, 20 miles south of Crystal. Perkins' group of 12 claims were purchased by the Pacific Coast Borax Company which owned the United States Borax Company. The American Borax Company also had holdings in the White Basin area and developed an inclined shaft and hundreds of feet of lateral workings. The American Borax Company, owned by the Standard Sanitary Company, was contracted to supply raw borates to the Union Borax Company of Los Angeles (LAT 7/3/1921: pV4). The relationship of the borax industry in Los Angeles with the St. Thomas mining enterprise was described in the Los Angeles Times:

Plans are going forward for the erection...of a borax mill for the Union Borax Co....The real backing for the borax mill comes from the officers of the American Borax Company all of whom are also officers of the Standard Sanitary Company, largest manufacturers in the world of sanitary porcelain wares and pottery...borax is a necessary part of the enamels of which the Sanitary Company is the heaviest user...As these are the interest that control and would annex to Los Angeles the great borate deposits of Southeastern Nevada, about which much has been published recently in the technical press, they become of special interest to LA present industrial progress.... Mines discovered by Hoyt S. Gale, formerly geologist of the U.S. Govt. and August Vogt, chemist formerly with

Stauffer Chemical co. during the month of October 1920 discovered an enormous deposit of borate of lime, which no doubt will be the largest deposit of its kind in America...

Several shafts were sunk about 12 miles north of the famous Borax Smith property...The Smith property, standing up like a mountain of ore, has no doubt a better surface showing, because more ore is exposed, while the American Borax mine, lying flat like coal veins, had to be developed by shafts and levels. The nearest town to the American Borax mine is St. Thomas which was settled a good many years ago by the Mormons, whose progeny are tilling the soil, raising wheat, sorghum and like cereals, while the amounting hills furnish food for cattle and sheep... The borax field is about one and a half miles wide and several miles long. Its longitudinal extension is probably much greater than appears, for apparently to the eastward across the Muddy Range a well displayed sedimentary formation of great thickness is cut by the valley of the Virgin Rivers; and it would not be surprising if these borax-bearing beds extend in a far easterly direction, even if they do not come to the surface, for it is proven that they run in a westerly direction for a good many miles as the Smith mine is on this westerly strike of the vein... The mine will be connected up by railroad as soon as possible.

Officials of the Union Pacific and Salt Lake lines were in St. Thomas several weeks ago with their engineers looking over the possibility of extending the railroad from St. Thomas to Boulder Canyon, and with this object in view also figuring on connecting a branch line from the borax mine to come into their main line just north of Bitter Springs... At present the ore is being hauled by mule-team twenty miles to St. Thomas where it is loaded on the cars for shipment. The first 100 tons of ore hauled to St. Thomas averaged 40 per cent boric acid content. This is one of the richest shipments of crude borax ore ever shipped from any borax mine in America without any special treatment...The principal ore of the St. Thomas district is like that of Death Valley, Lang, Dagget and Ventura, lime borate or colemanite (*LAT 8/14/1921: V1*).

The American Borax Company ceased operations in 1924 as a result of litigation with the Pacific Coast Borax Company, parent company of United States Borax (Vanderberg 1937). The dispute centered on the filing of two different types of claims on the same deposits. Lode claims apply to mineral deposits that occur as veins or lodes with well defined boundaries. Lode type claims are described as parallelograms with the long axis parallel to the vein or lode. Placer claims, on the other hand, are usually applied to unconsolidated deposits such as sand and gravel, although historically, non-metallic bedded or layered deposits such as gypsum and limestone were also considered to be placer deposits (http://www.mine-engineer.com/mining/claim.htm). There was some confusion whether the colemanite deposits in White Basin were lode or placer deposits. United States Borax filed lode claims on the deposits they purchased from

Perkins in 1921. At a later date, other parties filed placer claims over the previously recorded lode claims. The American Borax Company was formed around these placer claims and operated them profitably for two years (LVA 8/22/1925: p1). In 1923 United States Borax filed an injunction against American Borax disputing their right to mine the claims (LVA 9/15/1923: p2; LVA 8/22/1925: p1). The case was decided in favor of United States Borax on the basis that the deposits were in vein or lode form, invalidating the placer claims (LVA 8/29/1925: p1).

The Callville Wash colemanite deposits, discovered in 1921, were purchased by F. M. "Borax" Smith for the West End chemical company. In 1922, West End established a camp and was actively producing colmanite. By 1923 the company was operating a mill capable of producing 30 tons per day (Lincoln 1982, Vanderberg 1937). The Muddy District colemanite deposits were exploited until 1928 when the discovery of a better quality borate (kernite) near Kramer, California led to the abandonment of colemanite mining in the area (Vanderberg 1937).

Precious Metals

Exploration for Oil, Copper, Gold and Silver

In the first half of the 20th century, the Moapa Valley was the focus of exploration for a variety of minerals including copper, silver, gold and oil, each meeting with varying degrees of success. In 1905, the *Las Vegas Age* reported that strong indicators of oil were to be found on the Muddy River between Overton and Moapa and 6,000 acres of land had been leased by an Ohio company for the purpose of oil exploration (*LVA 8/19/1905: p1*). Oil speculation on the Virgin River continued until at least 1907 when preparations for oil drilling were underway at Virgin City 30 miles east of St. George, Utah. It was asserted that the same oil bearing rocks were found on the Virgin River in Lincoln County (*LVA 4/13/1907: p4*). In 1908 the *Las Vegas Age* reported that Standard Oil was preparing to drill for oil in the Muddy River Valley and speculated that Lincoln County was poised to be an important oil field (*LVA 2/1/1908: p1*). Despite these efforts, oil has never been produced in Clark County (Longwell *et al.* 1965).

A brief flurry of excitement surrounding silver occurred in 1906 when a 25 foot silver ledge was reported to have been discovered within five miles of Moapa (LVA 10/20/1906: p6). Six years later rich silver discoveries were reported by Crayton Johnson and James McQuaid who claimed to have discovered a formation comparable to the Silver Reef area in Utah. In fact, the envisioned camp was to be called 'Nevada Silver Reef.' Among the first locators were Crayton Johnson, James McQuaid, Tom J. Main, Joe F. Perkins, Wilford Cox and Col. Gregory. Not all citizens of the valley were caught up in silver fever, however. One "well informed resident of Moapa" described the high ore assays as "considerable buncombe" and complained that the "whole county is being located" (LVA 12/28/1912: p1, p4). Despite this skepticism, the strike was still making front page news in January 1913 when two separate stories were printed on the front page of the same issue of the paper. The Age reported that most of the ground around the new camp was covered by locations and urged caution to those contemplating making claims until further information about the find was made available (LVA 1/4/1913: p1). By January 25 the rush in Silver Basin was virtually over and assays were coming back with only small traces of silver (LVA 1/25/1913: p1).

Railroad Service in the Valley

During the early part of the 20th century, the Moapa Valley was a center of railroad activity. The development and growth of the valley was closely tied to the construction of the San Pedro, Los Angeles and Salt Lake Railroad (or SP, LA & SL, later part of the Union Pacific Railroad system) which traversed across the northern end of the valley at Moapa, then up the Meadow Valley wash from the Muddy River to Caliente on its way northward from Las Vegas to Salt Lake City (Myrick 1992). The history of the construction of the railroad has been thoroughly reported on several occasions (Myrick 1992, Signor 1988, White 2001, Lyman 1991) and is outlined below from these sources.

The SP, LA & SL was organized in 1901 to acquire sections of road in Nevada that had already been partially graded by other lines (San Bernardino Sun Telegram 8/23/1953). The SP, LA & SL was in competition for this route with the Union Pacific Railroad (UP), whose president, E.H. Harriman, was also planning the construction and operation of a railroad connecting Los Angeles and Salt Lake City. Construction on the SP, LA & SL began in the San Pedro and Los Angeles areas in 1901 but was soon halted due to legal complications involving the competing project by the UP. Clark's railroad route paralleled the UP's previously established rights-of way in the Meadow Valley Wash/Clover Valley area in southeastern Nevada (Lyman 1991). Eventually an agreement was reached between Clark and Harriman in the fall of 1902 and by July of 1903 the route was established (White 2001).

In 1903, a call for bids for the construction of the first 100 miles of roadbed for the Salt Lake Route was issued. This stretch between Caliente, Nevada to a point 15 miles west of Daggett was divided into two divisions (*LAT 7/15/1903: p6*). The first 85 miles from Caliente to the Moapa River was awarded to the Utah Construction Company (UCC) (Myrick 1992, Signor 1988). Construction began in Caliente on August 31, 1903, and the stretch was due to be completed by July 1, 1904 (Signor 1988). The first 85-miles were completed ahead of schedule and the UCC was awarded a contract for the next section between Moapa and the Nevada/California border. By May 1904 most of the grading had been completed from Moapa to the Las Vegas Valley (*Lincoln County Record [LCR] 5/6/1904: p4*).

By May of 1904 rail was laid all the way down the Meadow Valley Wash from Caliente to Moapa (*LCR 7/8/1904: p4*) and to Las Vegas Ranch by mid October 1904 (Signor 1988, Myrick 1992). In February 1905, the first train traveled the route from Salt Lake to the Pacific Coast and regular passenger service established in May 1905 (White 2001).

The completion of the SP, LA & SL Railroad was critical to the economic development of southern Nevada. The Salt Lake Route brought development, expansion, and increased services to southern Nevada. In the Moapa Valley, railroad access stimulated the development of numerous mining efforts and provided an avenue for exportation of agricultural products. In turn, the development of mining and agriculture in the Valley resulted in the organization of small independent connecting railroad spurs and branches (Myrick 1992).

St. Thomas Branch

As early as 1908, ranchers in St. Thomas were expressing a desire to see the railroad extended from Moapa south through the valley (LVA 5/23/1908: p6). A branch line running through the Moapa Valley would provide easy transport of valley agricultural goods and livestock to outside markets. As with the farmers in the valley, the mining industry was totally reliant on the railroad as the sole means of distributing their product. The construction of a branch as far as Logan was assured by March 1911 (LVA 3/25/1911: p8), however the people of the valley were lobbying to have the line extended to St. Thomas. Engineers were in the valley in April 1911 to secure the right of way for that stretch of the line.

Construction of the St. Thomas branch began in the summer of 1911 from the main line at Moapa through Logan and Overton and terminating at St. Thomas. The hope that the line would be completed as far as Logan in time to handle the season's cantaloupe shipment that year proved futile (LVA 4/1/1911: p1). Construction was so far behind schedule that, in June, local farmers were expressing fears that the track would not be completed in time to ship the ripe cantaloupes (LVA 6/24/1911: p4). Construction was slowed by unforeseen difficulty of rock work in the Narrows, and in July, the railroad gave orders to construct a shoo-fly through the Narrows in an attempt to make the deadline to Logan. When this plan failed, the railroad company built a loading station at the Narrows to accommodate the farmers, about halfway between Moapa and Logan. This measure was greeted with mixed feelings; it saved 12 miles of hauling produce over rough wagon roads, however, the branch was not the boon to agriculture that the farmers had hoped for that season (LVA 7/15/1911: p1; LVA 7/22/1911: p1). By August, the line was still not completed to Logan and the mood in the valley was not optimistic. The Las Vegas Age reported:

After delays and disappointments which have caused the loss of probably 200 cars of cantaloupes now lying in the fields because of the difficulty of reaching rail transportation, the new Moapa Valley Railroad is now nearing the final stages of construction....The rock work in the Narrows, which has been the means of delaying construction for over a month, is now so far completed that the contractors expect to be through there early in September. The steel gang will then be brought to complete the work of laying the rails, and the grade having already been completed, the whole should be so far along as to permit running through to St. Thomas by October first (LVA 8/19/1911: p1).

Even this prediction proved to be overly optimistic. The railroad company's priority was the construction of the high line through Meadow Valley Wash. Work on the branch line to Logan was postponed until the high line was completed which was not expected until the first of November 1911 (*LVA 9/30/1911: p8*). Construction on the St. Thomas branch did not resume until February of 1912 and the branch was not completed until the middle of March (*LVA 4/27/1912: p1*).

The completion of the line apparently did not insure all services would be immediately forthcoming. Seven months after the line was completed to St. Thomas, the *Age* reported:

After months of weary delay the Moapa Valley railroad is at last being operated regularly, a motor car making the round trip each day. The car leaves St. Thomas daily at 7:00 am, arriving at Moapa at 9:30. The return trip leaves Moapa at 3:30, arriving at St. Thomas at 6:00 pm (LVA 12/21/1912: p1).

As late as March, 1913, a year after the completion of the line, full services were still not in place.

We are expecting a daily mail service in the near future to be taken over by the railroad company, which with a first class car, would improve conditions materially. We need a light, quick, freight service between this place and Moapa very badly (LVA 3/18/1913: p1).

By August "the daily train on the branch line which the people of the valley hoped might be maintained has been taken off again (LVA 8/16/1913: p1).

Spurs were added to the line as needed to accommodate mining operations. In 1913 a spur to a gypsum plant was constructed south of the Narrows (LVA 7/19/1913: p1). In 1921, a two-mile long spur track was constructed to the gypsum deposit five miles southeast of Moapa (LVA 4/30/1921: p1). When magnesite was discovered in the Muddy River Valley a few miles above St. Thomas, a sidetrack was already available for use about 3 miles northeast of the new claims (LAT 7/17/1922). In 1919 a spur from Arrowhead siding eastward to the White Star Plaster Mill was added to the line (Myrick 1992). The burgeoning silica sand industry also required spur tracks to transport product to the branch line. In 1936 a spur track was laid to a newly exploited sand deposit which was shipped to the Stocker Sand Mill at Tokio siding north of Overton (LVERJ 8/5/1936: p2). An extension loading track at Amber Siding was requested by Fred Morledge to facilitate the shipping of sand from a new deposit to the Overton Silica Sand Mill (LVERJ 8/8/1936: p2). In 1938-39, six miles of the branch between Overton and St. Thomas was threatened by the rising waters of Lake Mead, and the track was abandoned and removed (LVERJ 6/13/1938: p3). In 1937 a new "Y" for the branch line was constructed a mile and a half below Overton to replace the old "Y" at St. Thomas (LVERJ 6/24/1937: p2).

Civilian Conservation Corp Activities in the Moapa Valley

The Civilian Conservation Corp (CCC) was created during the Great Depression to put unemployed men to work on conservation projects throughout the country. With an unemployment rate of 25%, many young men faced a bleak future coming of age in 1933. The CCC provided a lifeline to many of these young men. It was a federally sponsored social and environmental program born out of the economic disaster that faced the nation (Sterner and Ezzo 1996, McBride 1995, White 2003). Numerous federal agencies played a part in the supervision, planning, and administration of CCC camps. The army provided reserve officers to supervise work at the camps, and the USDA Forest Service and USDI National Park service were often responsible for planning and supervising projects (White 2003).

Several CCC camps served in the Moapa Valley until the early 1940s, when nationally the CCC was gradually being phased out. Improving economic conditions and the onset of World War II rendered the CCC obsolete and funding was discontinued (White 2003). In their brief occupation of the Moapa Valley, the CCC completed an ambitious flood control system which saved countless farms and homes along the river. They built the infrastructure for the Valley of Fire State Park and constructed roads to access the area. They participated in significant archaeological projects that could not have otherwise been funded. While providing a livelihood for thousands of unemployed men, the contribution of the CCC to the economy of the Moapa Valley cannot be overestimated. For a more complete discussion of the CCC in Nevada see McBride (1995) and White (2003).

Because there was no State Park Commission in Nevada at the time, CCC camps in the state were placed under the jurisdiction of the State Highway Department (*LVERJ* 10/12/1933: p1). Between May 1933 and June 1942, nine primary camps and several small spike camps (temporary camp locations for specific work details) operated in Clark County. Workers were organized into companies which often traveled from place to place, occupying the different camps at different times. Four of the primary camps in Clark County were located in Moapa Valley: Moapa Camp near Warm Springs, Wells Siding Camp at Logandale, Overton in the vicinity of Moapa, and the Muddy River camp also in the vicinity of Moapa (White 2003). The Moapa Valley camps were originally intended to be occupied during the winter months (*LVERJ* 10/12/1933: p1) and were usually abandoned during the hottest parts of the summer (White 2003: Table 1). In 1934, on April 1, the Overton Camp was moved into the mountains near Bunkerville, the Moapa camp was removed to Mt. Charleston and the camp at Alamo returned to Lamoille Canyon in Elko County (*LVERJ* 3/29/1934: p1).

Moapa Camp PE-202 (Public Entity) and SCS-1 (Soil Conservation Service) was constructed near Warm Springs on the "Plumber Place" (SHPO 2003). The camp, whose primary tasks involved flood control projects in the Meadow Valley Wash and upper Muddy River Valley, was first occupied sometime after October 12, 1933. By November of 1934, the Moapa Camp was constructing a 35-foot dam of ruffle masonry construction 15 miles west of Moapa in Arrowhead Canyon, primarily for flood control with water storage a secondary consideration. During the same period, the Moapa camp made improvements to the flood control project in Meadow Valley Wash. The improvements took approximately three months to complete and about 25 head of horses were used to assist the crew with the heavy work (*LVERJ 11/20/1934: p3*).

The Muddy River Camp (DG-22-Department of Grazing), established in 1935 under the command of Lt. Stanley Caford, was a flood control and conservation service camp (LVERJ 7/2/1935: p3). The camp was located just east of the current Nevada Power Co. (NPC) Reid Gardner power plant. A concrete silo or shed now stands on the location of the camp. Enrollees at the Muddy River camp worked on flood control projects such as construction of earth and masonry reservoirs. Seven different companies occupied the camp between June 1935 and August 1941 (White 2003).

Overton Camp designated SP-1 (State Park) was established near Kaolin in October 1933. As with all CCC camps SP-1 was occupied by more than one company over the life of the camp. The Overton camp was dedicated to the construction of a new highway from Overton to the Valley of Fire and the development of tourist facilities,

flood control and soil erosion projects. The new highway, as originally planned, was a one-way route from Overton consisting of a gravel-surfaced highway (LVERJ 10/12/1933: p1; LVERJ 11/7/1933: p1). By 1934 the highway had been redesigned as a loop or circle to allow visitors to travel through the Valley of Fire without retracing their path. The road left the Arrowhead Trail (Highway 91) at Crystal, went through Overton and up the Moapa Valley to Glendale, a distance of 41 miles. Two cut-offs of approximately 6,800 feet each, were planned to provide access to Mouse's Tank and Atlatl Rock. The road was described as a good country dirt road, but not a high speed one. The Overton CCC camp also constructed campgrounds, water developments, and erected signs along the route (LVERJ 1/16/1934: p1; LVERJ 1/26/1934: p6). The Valley of Fire Highway was dedicated on April 1, 1934, providing easy access to the Valley of Fire for the sight-seeing public (LVERJ 3/19/1934: p1, LVA 4/6/1934: p2). completion of the road and development of tourist facilities by the CCC in the Moapa Valley was undertaken at the urging of Congressman Scrugham, and was instrumental in the movement to make the Valley of Fire the first state park in Nevada.

In the autumn of 1933, Nevada congressman Scrugham, initiated an Emergency Conservation Work (ECW) project to salvage the remains of Pueblo Grande de Nevada, popularly known as the Lost City, which was threatened with inundation by the waters of Boulder Lake (LVERJ 4/22/1936: p1). In 1934 and 1935, under the direction of M. R Harrington, the Overton CCC Camp participated in the archaeological investigation of the Lost City. During the 1933-34 season the work was done by the 974th company and the following season it was done by the 573rd (LVERJ 4/22/1936: p1) during their respective tenures at the Overton Camp. This camp also built the Lost City Museum to house the artifacts recovered from Lost City. The museum was completed in June 1935 and was initially cared for by Colonel Tom Miller, superintendent of Camp SP-1, along with enrollees from the camp. The camp was soon to be moved, however, leaving the future of the museum uncertain (LVERJ 4/22/1936: p1).

The camp located at Wells Siding (P-206) near Overton, was established in the autumn of 1934 and was involved in flood control projects such as construction of the Wells Siding dam (White 2003). In 1934 a tent camp was established along with fixed buildings including a mess hall, recreation hall, administration building, latrine and showers. In 1938 the camp included portable barracks and an infirmary (CCC 1942). The Wells Siding camp was located east of the railroad tracks at the Tai Arabica Road on Isola Ranch about 1.5 miles north of Logandale. The land is currently under cultivation.

Among the flood control projects constructed by CCC camps in the Moapa Valley were an earth and clay dam at Bowman, a series of low dams and levees northeast of Moapa, a rock and earth dam at Wells siding (LVERJ 7/23/1936: p1). The diversion dam near Wells Siding was the first dam on the lower part of the Muddy River. This structure was constructed of gravel and clay, 100 feet thick at the base, 25 feet high and 300 feet across the channel. This structure diverted water into adjacent washes away from the downstream farms and ranches. The dam constructed near the Bowman ranch was 200 feet thick at the base, 36 feet high and 620 feet across (LVERJ 11/6/1937: p6). The work described above was under the supervision of the U.S. Forest Service or the Soil Conservation Service (Shamberger 1940).

The daily life of a young man in a CCC camp was described by an unknown author in a report on the Muddy River Camp (DG-22) in 1937. This was one of two CCC

camps dedicated to rangeland and grazing improvement projects in Clark County (White 2003:28). The camp was constructed near the Searles Ranch, south of Moapa, in the summer of 1935 and operated between the fall and winter of 1935 and 1936 and was closed during the summer of 1936. In November 1936 the technical staff and equipment from Camp DG-7 in northwestern Nevada was moved to DG-22. The camp was in operation for six months and worked on water development projects and range improvement projects in coordination with the local stockmen. Men at the camp also mined approximately 1,000 tons of salt to be distributed on the range for livestock (Anonymous 1937).

One of the objectives of the camp was the rehabilitation and re-employment of the men through job training and the eradication of illiteracy. The enrollees were offered academic classes including Arithmetic, English, History and Citizenship and vocational training in skills such as auto mechanics, forestry, surveying, and business law. Recreation was an important part of the camps routine. The company participated in field trips to Boulder Dam, Valley of Fire and the Lost City Museum. They had basketball and baseball teams which played against the teams from the CCC camp at Bunkerville, Wells Siding, the Overton spike camp and Boulder City. The men also played volley ball, badminton and swam in the Muddy River. The camp was operated under the supervision of Superintendent Pine and Foreman Young. A photograph included in the report depicts two enrollees identified as Enrollee Fletcher, age 65 and Enrollee Lynch, age 17 illustrating that the CCC was not only for the young (Anonymous 1937).

The Movie Industry

The dramatic landscapes in Moapa Valley and the Valley of Fire have provided backdrops for a number of Hollywood motion pictures. Proximity to Hollywood, spectacular scenery and excellent weather made southern Nevada attractive to movie producers. In the silent era of episodic serials, southern Nevada provided locations for several of these series. Several episodes of the *Hazards of Helen* silent serial (1915-1918) were shot in the Las Vegas Valley, Goodsprings and Bard (*LVA 1/30/1915: p1; LVA 2/20/1915: p1; LVA 1/15/1916: p1*). The western serial *The Painted Stallion* (1937) was filmed in the Las Vegas area, and three chapters of *Rex*, *King of the Wild Horses* were filmed in the Moapa Valley (see below).

During the 1920s, two Hollywood movie studios took up residence on ranches in the Moapa Valley. In 1926 the Big Horn Ranch became the permanent location camp of the Francis McDonald Company to produce western films released by MGM. Francis McDonald was a prolific actor appearing in over 280 films and 86 guest appearances on television between 1913 and 1965 (http://www.imdb.com/name/nm0567756/). The ranch, as described in the Los Angeles Times (7/4/1926: pC13) "...is located in the midst of majestic mountain ranges and is noted for the picturesqueness of its vistas." McDonald had ambitious plans for the ranch, including the construction of a western town to function as a set and housing for cast and crew. He intended to call his company "The Big Horn Ranch Riders" (LAT 7/4/1926: pC13). It is unclear how many movies were filmed at the ranch or whether the western town was built. The Nevada Filmography (Du Val 2000) lists only one film starring McDonald in the Moapa area, The Valley of Hell released in 1927. During the same time period Hal Roach, famous for

his Our Gang series, began filming western serials in the Moapa Valley. In 1924, Roach was looking for a location where his pictures could be shot without the delays due to inclement weather. He found what he was looking for in southern Nevada (Du Val 2000). Three episodes of Rex, King of the Wild Horses were filmed at the Home Ranch in Moapa Valley: King of the Wild Horses (1924), Black Cyclone (1925), and The Devil Horse (1926). The daily life of filming on the ranch was described in a story which appeared in the Los Angeles Times in 1924. After the day's new shooting, the film's director viewed the quickly developed film (known as "rushes") from several days before, then cut and edited in a wooden shack in the camp.

The world's strangest motion picture cutting-room is barred against the entrance of the star of the picture.

In a lonely spot in the hills of Nevada, seven miles from Moapa on the Union Pacific Railroad, there is a camp of seven tents and some three or four flimsy temporary structures of wood. By day it is deserted; its inhabitants are out on the sky line, perhaps, or wandering in the bottom of a painted valley. At night, from dusk to a late hour, one of the wooden shacks shows lights, regardless of the hour at which others are darkened.

Occasionally there comes from this cabin the whir of a revolving reel interspersed with bits of conversation, but for the most part the activities inside are accomplished in silence.

If the star should come to the door and ask for admission he would be sent back to his quarters and rather rudely too; for the director realizes that his star, while the possessor of a princely disposition, could wreck the cuttingroom and destroy several weeks of labor in twenty seconds.

Fred Jackman is doing a unique thing while directing Rex, the King of Wild Horses, for Hal Roach in a new feature. When Rex and his director and the leading human players, Guinn (Big Boy) Williams and Kathleen Collins, left for the Nevada hills ten weeks ago, they took with them a portable projection machine, a small gasoline-plant generator, a cutting table out of the Hal Roach editorial department, and plenty of razor blades and film glue for patching.

During the past ten weeks all the film shot has been shipped to the Hal Roach studios in Culver City, developed and printed - and a print sent immediately back to the Rex Company. Jackman himself has been assembling the film in rough cut as he followed his shooting schedule, playing the cutter's role at nighttime and during bad weather. ...

From the mass of rough film previewed at the studio as 'rushes' Hal Roach and his executive committee ... believe that the new Rex

picture will far outclass the 'King of the Wild Horses' in spectacular beauty (LAT 12/28/1924: pC21).

Moapa Valley was chosen for the film's location because it was "...one of the few remaining spots as yet un-invaded by settler's and some wonderful scenic effects have been obtained." Fred Wood Jackman, the director, was so fortunate as to find a herd of wild horses and the utilization of this herd makes for some excellent shots of the animals in their native habitat" (LAT 4/29/1925: pC9). The human actors in the film were Guinn (Big Boy) Williams, Kathleen Collins and Christian Frank (LAT 4/29/1925: pC9). In 1926 Hal Roach attempted to buy the Home Ranch outright, however, the sale was never finalized (LV Age 8/7/1926: p1). The Home Ranch, located six miles northwest of Moapa, later became the Warm Springs Resort.

In 1929, a local production company cast local socialite, Alta Ham, in *The Pot of Gold* which was alternately known as *Water* or *Water and Sand*. Other cast members included Emil Wickman, Harley Harmon, and the Whitney family. The story mirrored impending events in St. Thomas, however with a happier result than that which ultimately prevailed. The film told how "A struggling desert community learns that the newly approved Boulder Dam Project will provide irrigation water that will transform the arid soil into fertile farm land"(DuVal 2000:140). Little is known about the film; however, photographs from the Betty Ham Doktor collection housed in the UNLV library special collections show scenes shot in the reconstructed Lost City at St. Thomas which was eventually flooded by Lake Mead. The film no longer exists and it's producer is unknown. The film was used by "real estate broker, T. J. Lawrence who offered free performances of the film which were followed by a sales presentation for home lots in the Las Vegas Estates" (Du Val 2000:140).

The filming of western features continued into the 1930s when Republic Pictures scouted the Moapa Valley and the Paiute reservation for a location to film their *Painted Stallion* serial which starred Ray "Crash" Corrigan (*LVERJ 1/9/1937: p1*). Some chapters of this 12-part series were filmed around Las Vegas however there is no documentation that the Valley of Fire or Moapa area was utilized. It was during the making of this serial that legendary stuntman Yakima Canutt developed his trademark stagecoach stunt in which he was drug between the team of horses holding onto the rigging between the team. Finally releasing the rigging, the team and the stagecoach passed over his body. This stunt was later recreated by Steven Spielberg in his 1981 film *Raiders of the Lost Ark* (DuVal 2000).

In 1939 Hal Roach returned to the Moapa Valley to film his prehistoric epic *One Million B. C.*, in the Valley of Fire (*LVERJ 9/22/1939: p1*). The film, starring Victor Mature, Lon Chaney Jr., and Carole Landis, was the story of two warring tribes of cave men and featured anachronistic prehistoric creatures such as mastodons and dinosaurs. A crew of up to 200 persons was on location in the Valley of Fire for two weeks housed in temporary quarters. A camp consisting of about 20 tent houses and a mess hall was constructed on the Neils Tobiasson property (*LVERJ 11/4/1939: p6*). Meals were provided by Anderson's Board and Supply Company (*LVERJ 9/27/1939: p5, LVERJ 10/20/1939: p1*). Filming was completed in mid November 1939 (*LVERJ 11/17/1939: p7*).

In subsequent years, a number of feature films and television projects have been set in the desert landscapes of the Moapa Valley and Valley of Fire. One of the more important films shot here was, *They Came to Cordura* in 1958-59. The cast, led by Rita Hayworth, Gary Cooper and Van Heflin, resided at the Sands Hotel in Las Vegas and traveled by train to the set each day (*LAT 11/28/1958: pC13*). *The Professionals*, starring Burt Lancaster, Lee Marvin and Claudia Cardinale was filmed in the Valley of Fire in 1966. The film was nominated for three academy awards in the categories of Direction, Screenplay Based on Material from Another Medium, and Cinematography. In 1994, the Valley of Fire doubled for a distant planet in *Star Trek: Generations*. In all, a minimum of 39 feature films and television shows have been filmed in the Moapa Valley area from the 1920s to the present (Du Val 2000).

Development of Valley of Fire State Park

In 1922, Nevada State Senator E. W. Griffith went to the National Park-to-Park Highway Convention in Sacramento to promote Valley of Fire as a National Monument while promoting the Arrowhead Trail as a link in the Park-to-Park Highway (*LVA 6/3/1922: p1*). The Park-to-Park highway was a 5,590 mile-long circuit of 12 major national parks located in nine western states. The route included Mesa Verde Park, Rocky Mountain Park, Yellowstone, Glacier, Mt. Ranier, Crater Park, Sequoia and Yosemite. The circuit back to its origin in Denver was completed by winding through northern Arizona. The route was dedicated in 1920 (*LA Times 12/5/1920: pV7*). As a result of Griffith's efforts, the convention recommended that the Valley of Fire should be established as a National Monument (*LVA 6/24/1922: p8*).

Efforts to set the Valley aside for recreational use were further advanced by James G. Scrugham who was inaugurated as Governor of Nevada in 1923. Scrugham was familiar with the scenic and historic locations in the state and was dedicated to developing these areas for tourism. Among his areas of concern was the "Lost City" Pueblo Grande de Nevada. In 1923 he had the Lost City declared a state reservation and was instrumental in bringing the site to the attention of archaeologist Mark Raymond Harrington of the Museum of the Southwest (Miller 1971). The forward-looking Scrugham enacted statutes to protect prehistoric sites and artifacts. He stated, "It is my intention to issue a proclamation declaring the various prehistoric relics on the public domain to be the property of the state and forbid their removal except for deposit in State museums unless by permission of the museum authority" (Cox 1993). In 1923 Scrugham proposed that some public land be set aside as State Recreational Grounds and Game Refuges and in March of 1925, 15 areas had been designated as such and placed under the administration of the State Fish and Game Commission (Cox 1993, Weaver 1994).

During Scrugham's one-term governorship, his efforts to set aside scenic areas, archaeological sites and game preserves, provided a foundation on which to build a state park system. In 1925 the State legislature authorized the governor to exchange state lands for federally owned lands to be used as state owned recreational areas (Weaver 1994). Ironically, Scrugham's interest in conservation in general and Lost City specifically, contributed to the failure of his re-election bid in 1926. His republican opponent, Fred B. Balzar, capitalizing on a general lack of interest in conservation and historic preservation on the part of the electorate, used the slogan "Live cities instead of

dead ones". Balzar won the election and the incipient state park program quickly was shelved (Cox 1993).

In 1929 President Herbert Hoover signed an executive order temporarily withdrawing 144,000 acres to be evaluated by the Department of Interior as to its suitability as a National Monument. The withdrawn land included the Pueblo Grande de Nevada (LVA 5/14/1929: p4). In 1931, 27,003 acres of federal land, including the Lost City and the Valley of Fire and other scenic areas, were transferred back to the state of Nevada for recreation and game refuge. Equal amounts of state lands were exchanged for these federally owned properties (LVERJ 7/29/1931: p2).

In 1933 former governor Scrugham was elected to the United States Congress from where he renewed his efforts to create a park system for Nevada. At first, these efforts were stalled due to lack of funding (LVERJ 4/16/1933: pD2). However, the formation of the Civilian Conservation Corps in 1933 provided labor and funding for conservation projects throughout the country. Scrugham used his influence to arrange for CCC crews to be stationed in the State, including four camps in the Moapa Valley (Cox 1993). In 1933 the CCC camp at Overton was assigned to construct a 'highway' from Overton into the Valley of Fire (LVERJ 10/12/1933: p1). The original plan was a oneway gravel-surfaced highway into the valley from Overton. Later this plan was modified becoming a circular route which allowed visitors to traverse the area and return to the main highway without backtracking. The road was to leave the Arrowhead Trail/Salt Lake Highway at Crystal, wind through the entire Valley of Fire, intersecting with the Moapa Valley road near St. Thomas and return to highway 91 at Glendale. tracks were planned providing access to Mouse's Tank and Atlatl Rock. The circuit added an approximate 30-mile side trip along the Salt Lake Route (LVERJ 1/16/1934: The Valley of Fire highway was opened to public travel on April 1, 1934 with a formal dedication ceremony, and caravan of vehicles on the road. The ceremony was hosted by Colonel Tom Miller and the Overton CCC men who had worked on the road. Those invited to the celebration gathered at the Crystal turnoff and were escorted by Miller on the inaugural journey on the new highway (LVA 4/6/1934: p2).

The Overton CCC camp was also assigned to establish a camp ground, sanitary facilities and water developments and generally police the valley (LVERJ 11/7/1933: p1). The camp ground was said to be "the last word in comfort and convenience for the motoring public" (LVERJ 1/26/1934: p6). Amenities included stone cabins, stoves, tables, ramadas, and a dam around a natural tank to provide a water supply (LVERJ 1/26/1934: p6; LVA 4/6/1934: p2). These new improvements combined with the scenic beauty of the Valley of Fire, caused some to begin promoting the area as a national park. Review Journal editor, A. E. Cahlan was convinced that the Valley of Fire "has all the elements necessary for a national park" (LVERJ 1/26/1934: p6).

In 1935 Col. Thomas W. Miller, senior superintendent of National Park service camps in Nevada, proposed that 143,000 acres, including the Valley of Fire, be incorporated into the state reserve created in 1926 and designated Boulder Dam State Park (*LVERJ 2/20/1935: p1, LAT 7/5/1936: pF1*). In May 1935, Governor Richard Kirman approved a bill passed by both houses of the state assembly that established the first state parks in Nevada. These parks were: Cathedral Gorge State Park, Beaver Dam State Park and Kershaw Canyon-Ryan State Park in Lincoln County; the Ft. Churchill project in Lyon County; and the Boulder Dam-Valley of Fire State Park in Clark County.

With the demise of the CCC program in the early 1940s, Nevada's state parks were again under-funded and falling into disrepair. State legislature appropriations for the parks fell well below what was required to employ personnel to care for and maintain the designated parks (Cox 1993, Miller 1971). During the war years, park funding ceased altogether and the areas were effectually abandoned (Miller 1971). The state park system in Nevada did not resume until the 1950s (Cox 1993).

The disintegration of Nevada's parks was described in1943 by S. M. Wheeler. He inspected the parks and reported on the conditions he observed to Nevada State Highway Engineer Robert Allen (Wheeler 1943). His report describes a park system in a state of disrepair. He noted that the road into the Valley of Fire, while somewhat washed out over the winter, was passable. The camp grounds were in various states of disrepair. The road to Atlatl rock had been closed because it had become impassable, however the barricade had been removed and vehicles had been getting stuck in the sand. Signs in the park had been removed by vandals. Wheeler made 14 recommendations for repair and cleanup of the area (Wheeler 1943).

The situation at the Lost City Museum was even worse. The grounds were reported to be generally run down, the reconstructed pueblo and pit house needed cleaning out. The main building was not inspected because, although the ranger was in the building, he did not answer the door to the inspector. Among Wheeler's recommendation for the Museum:

That the State of Nevada take back control even if funds do not permit of keeping it open. As far as the public is concerned, it is closed now. The present occupant has not the interest to take proper care of the exhibits and materials in storage. If the building is closed for the duration, all State property should be placed in proper storage where it can be taken care of. Loan collections should be returned to owners or properly stored (Wheeler 1943).

After the original outlay of \$5,900 had been allocated from CCC funds for the erection of the Lost City Museum (*LVERJ 12/8/1933: p1*), funding for its upkeep was not forthcoming. The Nevada Legislature appropriated about \$500 per year for two years for the park commission's use. Tom Miller and the CCC men acted as custodians while they were stationed in the valley, however, upon their leaving, the museum was kept open by citizens of Overton (*LVERJ 11/29/1938: p3*).

Because of the State's inability to fund and maintain the parks, in 1939 Congressman Scrugham spearheaded a campaign to have the Valley of Fire taken over by the Federal government for development as a National Park or to be incorporated into the Boulder Dam Recreational area (*LVERJ 11/14/1939: p1*). Addressing the Moapa Valley Chamber of Commerce, Scrugham stated:

The state is without facilities to develop the attraction. It is far more extensive than is generally believed. Perhaps the most beautiful portions of the valley are those not accessible by any present roadway or trail.

The land belongs to the state, now, and is a state park. It will be necessary to secure transfer for the area to the park service by legislative enactment, and I believe this can be done without much difficulty.

Then we can proceed with the construction of first class highways, with side roads to everything of interest, including the Buried City. The cost will be about \$1,000,000 and I am sure the Nevada Congressional delegation can be successful in securing the necessary appropriation. If you want a national park here, I believe it can be secured (*LVERJ* 11/14/1939: p1).

This transfer was supported by the Moapa Valley Chamber of Commerce (Morledge 1940) and by the State Park Commission itself. Commission chairman, C. W. West wrote to Robert Allen supporting the transfer and requesting that he state the necessary steps to introduce a bill to the assembly to transfer the land. He noted that Congressman Scrugham was looking at the Federally controlled Forty-Mile Canyon area of Nye County, and would like to see it removed from the military bombing range (West 1940). While it was not overtly suggested that this area should be acquired by the state should a land exchange be brokered with the Federal government, the implication is clear. Robert Allen was, however, more cautious about the divestiture of the Valley of Fire in his reply to West:

I have talked this matter over with the Governor and it appears best that we study the matter of the transfer quite thoroughly. You know we acquired that land by a trade of other lands to the Federal Government in exchanges and now we should work out some method of another change or 'swap' in lands if we are going to turn over the Valley of Fire to the Federal Government. I am sure we would all be very much criticized if we made an outright grant to the Government of this land. There are too many acres involved and it will be too valuable for our people in future years to let it go for a mere song at this time (Allen 1941).

Discussion of the issue was temporarily stalled when it was discovered, according to NPS maps, that the most scenic areas of the valley, including Atlatl rock and the Petrified Forest, appeared to already be located on federal lands withdrawn by the Federal government in 1929, and may not have been returned to State control in 1931 as believed. This was disputed by John Perkins who, with Don Lou Shellbach, had surveyed the state park on the ground. The park service contended that their maps had been carefully prepared based on the 1935 Nevada Statute creating the park. A joint committee from the Moapa Valley and Las Vegas Chambers of Commerce were appointed to investigate the situation and arrange for a new survey. John Perkins, Fred Morledge and U. V. Perkins were appointed as the Moapa Valley Chamber's committee (LVERJ 1/9/1940: p1).

Subsequently, the National Park Service presented a bill to Congress to establish a national park in the Boulder Dam area. Under the proposed bill the park area would include Boulder Dam recreation area and extend north in the vicinity of Dry Lake, Crystal and Glendale, specifically to include the Valley of Fire (LVERJ 3/1/1940 p1). In

1941, the Baker Act was passed by the Nevada state legislature. This Act stipulated that state owned Valley of Fire lands could be transferred to the Federal government in exchange for land elsewhere in the state because the land was remote and was adjacent to Lake Mead. This action was shelved due to the outbreak of World War II; however, eventually 2,000 acres of the original 8760 acres was lost through trade (*LVERJ 5/23/1948: p8*, Weaver 1994). In 1948 the transfer of Valley of Fire State Park to Federal control was still being considered. The National Park Service proposed a cooperative agreement with the state to add 34,000 acres including the scenic parts of the Valley of Fire to the Lake Mead National Recreation Area (*LVERJ 5/23/1948: p8*). Opposition to this policy, lead by Gov. Charles Russell, Colonel Tom Miller, and the Perkins family of Overton, was effective in stopping further land exchanges and led to the rebirth of the Nevada State Park System (Miller 1971, Weaver 1994).

In 1952, Governor Charles H. Russell reactivated the park commission. The new commissioners were Max R. Wainwright, S. M. Wheeler, R. F. Perkins, W.C. Miller and Thomas W. Miller (who was elected chairman). No funds for state parks were appropriated by the legislature in 1953. In 1955, the State Park System was revitalized when the commission was granted a biennium appropriation of around \$40,000. These funds enabled the hiring of a director, a ranger and an office stenographer. These monies also funded the planning and implementation of a "two-year program to clean up and reconstruct the facilities in the existing State Parks, and to sign areas throughout the state" (Miller 1971). The same year the State Park Commission unanimously voted to retain the Valley of Fire in the state park system and the director filed a protest to cancel all pending applications for land exchange. The director also applied for return of the lands designated in the original Valley of Fire deed which had been returned or traded back to the United States government between 1948 and 1951 under the Baker Act (Miller 1971). In 1969, a visitor center was completed and an interpreter was hired. By 1971 the Valley of Fire State Park exceeded 35,000 acres (Miller 1971). Today, the park continues to be a recreational resource for camping, hiking, photography, nature study and history for over 250,000 visitors annually.

EXISTING DATA REVIEW

Environmental Data

A search of the Nevada Natural Heritage Program¹ database reveals specific records of fifteen "at risk taxa" (seven plant, two invertebrate, one fish and five bird species) within the general project area (Table 3). Another three species of note (desert tortoise, Gila monster and the Las Vegas bearpoppy (*Arctomecon californica*), are considered possible residents here.

¹ 901 S. Stewart St., Carson City 89701-5245.

	Table 3. At risk taxa known or considered likely to reside with the general project area
I	of the proposed Moapa Valley Trail, Clark County, Nevada (NNHP 2009).

Common Name		Status	
	Scientific Name	State	Federal
Plants			
Threecorner Milkvetch	Astragalus geyeri triquetrus	CE	SoC
Littlefield Milkvetch	Astragalus preussii laxiflorus	S1	
Virgin River Thistle	Cirsium virginense	S1	SoC
Silverleaf Sunray	Enceliopsis argophylla	S1(?)	N
Dune Sunflower	Helianthus deserticola	S2	
Beaver Dam Breadroot	Pediomelum castoreum	S3	SoC
Rosy Twotone Beardtongue	Pènstemon bicolor roseus	S3	SoC
Las Vegas Bearpoppy	Arctomecon californica	S1	
Invertebrates			
MacNeil Sooty Wing Skipper	Hesperopsis gracielae	S1	SoC
Red-Tailed Blazing Star Bee	Megandrena mentzeliae	S2	
Fish			
Virgin River Chub	Gila seminuda	SP	N
Reptiles			
Desert Tortoise	Gopherus agassizii	SP	T
Banded Gila Monster	Heloderma suspectum cinctum	SP	N
Birds			
Western Yellow-Billed Cuckoo	Coccyzus americanus occidentalis	SP	С
Southwestern Willow Flycatcher	Empidonax traillii extimus	SP	Е
Western Least Bittern	Ixobrychus exilis hesperis	SP	SoC
Phainopepla	Phainopepla nitens	SP	N
Yuma Clapper Rail	Rallus longirostris yumanensis	SP	Е

CE: Critically endangered; SoC: Species of concern; S: Critically imperiled; S2: Imperiled;

Cultural Resource Data

An existing archaeological data review and literature search was conducted from records on file at the Southern Nevada Archaeological Archive located at the HRC. In addition, Government Land Owner (GLO) maps and other historic period information relevant to the project area were consulted from the library Special Collections at the University of Nevada, Las Vegas. As a result, it was revealed that 201 cultural resource sites have been previously reported within the defined Moapa Valley Trails Study area (Table 4). One hundred and 61 of those sites are classified as prehistoric, 37 are historic period, and 3 are unknown. Archaeological site information, particularly locations, is privileged and released only under specific circumstances to qualified professional archaeologists and cultural resource managers. In accordance with State and Federal law, further specifics cannot be released, and only generalities will be discussed. However,

S3: Vulnerable; SP: State protected; N: Nevada special status species; T: Threatened;

C: Candidate for listing as either threatened or endangered; E: Endangered

Map 2 presents zones of cultural resource sensitivity based on HRC's review of the existing data and literature.

	and Types of Previous	sly Reported Cultural	Resources Identified		
Within the Moapa Valley Trails Study Area.					
Number of	Number of Historic	Number of	Total Number of		
Prehistoric Sites	Period Sites	Unknown Type	Sites		
		Sites			
161	37	3	201		

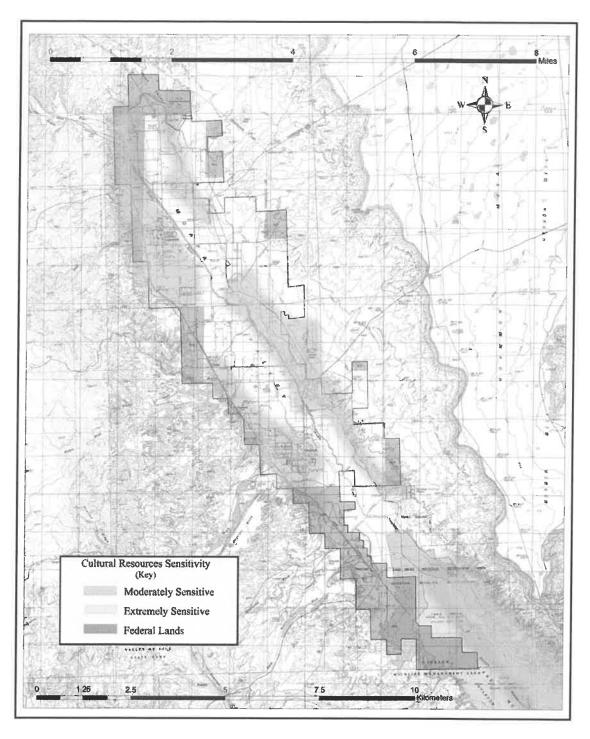
Prehistoric site types are dominated by those once occupied by Ancestral Puebloan (Virgin Branch Anasazi) which include the ruins of pit structure and pueblo communities. Pit structures or pithouses are the earliest form of architecture constructed by Ancestral Puebloan people. Pithouses or pit structures are essentially semi-subterranean single room dwellings. The structures are constructed by excavating a hole or depression into the ground, which is then covered by an aboveground superstructure made from various sized timbers, reed, brush, and mud. Entry was through either an opening in the wall or through a hatchway in the roof. Pueblos on the other hand are rectangular buildings of adobe and rock or waddle-and-daub surface structures. Pueblos are generally built forming semi-circular arcs of conjoined rooms that encircle defined courtyard areas were Virgin Branch Anasazi would have performed everyday tasks such as food preparing, tool manufacture, etc. Other prehistoric site types include isolated artifacts, scatters of ceramics, stone tools, and/or stone tool manufacturing waste material, quarries, and campsites which are attributed to Archaic period occupations, Virgin Branch Anasazi or Southern Paiute people.

Historic Period sites include a number of structures associated with pioneering families and the Euro-American development of the Moapa Valley. Civilian Conservation Corps campsites, the Boulder Dam/Lost City Museum, the Leland Whitmore House/Mead Lake Post Office, Perkins House, Sandy Town, Mormon Headquarters/St. Joseph (Mills Ranch) and the St. Thomas Branch of the Union Pacific Railroad are just of the few of the notable sites. Other types of historic sites include can scatters, glass scatters, and/or trash scatters.

PERCEIVED POSSIBLE IMPACTS AND SUMMARY RECOMMENDATIONS

Pre-Project Assessment of Possible Impacts to Local Biological Communities

Until an actual trail route is under consideration, it will not be possible to other than generally assess potential project impacts. But because several of the locally occurring "at risk" species might reasonably be regarded as "habitat specialists," incorporating up-front avoidance of special habitats during project planning phases will go a long way toward reducing potential adverse impacts to some of the local, sensitive taxa.



Map 2. Cultural Resources Sensitivity Map.

For example, at least four of the five "at risk" bird species here are typically associated with riparian corridors. Thus, minimizing the extent to which the trail enters riparian areas, or lessening disturbance factors associated with trail use, will simultaneously reduce the likelihood of project-related disturbance to these birds. Similarly, judicious trail placement that avoids specialized soil types, e.g., gypsum-rich soils necessary for propagation and support of the Las Vegas bearpoppy, could reduce potential impacts to this species.

The value of controlling potential adverse impacts may conflict to some degree with the opportunity to educate trail-users about the Valley's bio-resources. While strict avoidance of biologically sensitive areas has its benefits, promoting some contact with these locales and their inhabitants can also provide benefits by increasing public awareness about these same resources.

Although the scope of anticipated trail uses (i.e., foot traffic, cycling, off-road vehicles) is not clear at this point, consideration should be given to limiting certain activities at certain times. Bird nesting, for example, can be disrupted by excessive noise, thus care should be taken to avoid inadvertently promoting use-patterns that might foster such disturbance.

Pre-Project Environmental Recommendations

At this phase of the planning process, few specifics can be offered. As a result, it might be best to offer some general recommendations that promote flexibility and allow adjustment as the process moves ahead:

- 1) Incorporate into trail route-planning recognition that various sensitive species may exist along any proposed route;
- 2) Be prepared to alter a proposed route if necessary to avoid critical habitats;
- 3) Consider the possibility of instituting limits, both physically and temporally, on the extent to which a given trail segment might be available for use;
- 4) Recognize the educational potential of trail placement and integrate an educational component (e.g., signage at various points) into trail design.

Pre-Project Assessment of Possible Impacts to Cultural Resources

Archaeological sites, historic buildings and structures, cultural landscapes, and physical objects are the fabric of our national heritage. Collectively known as cultural resources (or sometimes heritage assets), they are our tangible links with the past. Archaeologists are responsible for, and committed to, protecting and managing these irreplaceable resources in a spirit of stewardship for future generations to understand and enjoy. An assortment of legislative mandates requires archaeologists (particularly on Federal lands or in conjunction with Federal undertakings) to:

- 1) Identify, evaluate, and encourage preservation of cultural resources;
- 2) Manage museum property collections;
- 3) Consult with a broad array of interested parties;
- 4) And promote heritage education.

As such, as the trails project proceeds, appropriate cultural resource surveys should be included. Furthermore, a Cultural Resources Management Plan (CRMP) should be developed in cooperation with the appropriate land owners or respective Federal agencies to manage the potentially rich array of cultural resources present within the bounds of the Moapa Valley Trails study area. Both courses of action would help to further identify cultural resources within the project area, and minimize potential impacts.

With that said, impacts to cultural resources could relate to the project footprint (e.g., site disruption due to land disturbance, increased erosion) and project emissions (e.g., dust and water releases during construction), in addition to impacts from introducing a trails system to the valley (e.g. increased public access resulting in looting or vandalism). Many impacts can be reduced or avoided when considered during the siting and design phase.

Pre-Project Cultural Resources Recommendations

Like the environmental recommendations, few specifics can be offered at this stage of pre-planning. Again, some general recommendations can be provided.

- 1) Incorporate into trail route-planning recognition that various cultural resources may exist along any proposed route;
- 2) Be prepared to alter a proposed route if necessary to avoid critically significant archaeological sites or other historic properties;
- 3) Consider the possibility of instituting limits, both physically and temporally, on the extent to which a given trail segment might be available for use and how much access is granted to cultural resources;
- 4) Recognize the educational potential of trail placement and integrate an educational component (e.g., signage or kiosks at various points) into trail design.

The following are examples of measures that could be applied to reduce cultural resource impacts of a trails project depending upon site- and project-specific conditions. A final set of mitigation measures for the project should be developed in consultation with the appropriate Federal resource management agencies, private landowners and other stakeholders. Conduct these consultations early in the project development process and preferably prior to final project siting and design.

Siting and design considerations that can mitigate impacts include:

- 1) Conduct a records search to determine the presence of known archaeological sites and historic structures within the area of potential effect (a step partially fulfilled by this document). Identify the need for an archaeological and/or architectural survey, which would be required if the project involves Federal lands or funding. Conduct surveys, if needed.
- 2) Determine whether sites and structures within the area of potential effect meet the significance criteria for listing as eligible sites on the *National Register of Historic Places* (NRHP).
- 3) Consult with Native American governments early in the planning process to identify traditional cultural properties, sacred landscapes, and other issues and

- concerns regarding the proposed trails project. Native American consultations are required if the project involves Federal lands or funding, and would be conducted by the Federal agencies.
- 4) Evaluate the visual impacts to archaeological sites or other historic properties. If the project is located within the viewshed of a National Register Site, or includes or is within the viewshed of a property eligible for listing on the NRHP, include mitigation measures for visual impacts as stipulations in the Plan of Development.
- 5) Prepare a cultural resources management plan (CRMP), if cultural resources are present in the area of potential effect or if areas with a high potential to contain cultural material have been identified.
- 6) Use existing roads and trails to the maximum extent feasible to avoid additional surface disturbance.

General mitigation practices and principles that could apply to any or all phases of any development project include:

- 1) Develop guidelines in a CRMP. For example:
 - a) If resources eligible for listing on the NRHP are present, modify the Plan of Development to avoid significant cultural resources. If avoidance is not possible, conduct appropriate cultural resource recovery operations or alternate mitigations as determined in consultation with the State Historic Preservation Office (SHPO) and appropriate Native American tribes, as required under the National Historic Preservation Act.
 - b) Periodic monitoring of significant cultural resources in the vicinity of the development (including areas where new trail access has been provided) may be required to reduce the potential for looting and vandalism. Should loss or damage be detected, consult with the appropriate State Historic Preservation Offices (SHPOs) and Native American tribes immediately to determine additional protective measures or further action to mitigate the impact.
 - c) An unexpected discovery of cultural resources during any phase of the project shall result in a work stoppage in the vicinity of the find until the resources can be evaluated by a professional archaeologist.
- 2) Educate workers and the public on the consequences of unauthorized collection of artifacts.
- 3) During all phases of the project, keep equipment and vehicles within the limits of the initially disturbed areas.

REFERENCES

Adovasio, James M.

- 1980 Fremont: A Postscript. *Antiquities Section Selected Papers* 7(16):73-74. Utah State Historical Society, Salt Lake City.
- 1986 Prehistoric Basketry. In *Great Basin*, edited by W. L. D' Azevedo. Handbook of North American Indians, Vol. 11, Pp. 194-205. W. C. Strutevant, general editor. Smithsonian Institution, Washington D.C.

Aikens, Melvin C.

- 1965 Excavations in Southwest Utah. *University of Utah Anthropological Papers* 76. Salt Lake City.
- 1966 Virgin-Kayenta Cultural Relationships. *University of Utah Anthropological Papers* 79. Salt Lake City.

Aikens, Melvin C., and Y. T. Witherspoon

1986 Great Basin Numic Prehistory: Linguistics, Archaeology and Environment. In Anthropology of the Desert West: Essays in Honor of Jesse D. Jennings, edited by C. J. Condie and D. D. Fowler, pp.7-20. University of Utah Anthropology Papers 110, Salt Lake City.

Allen, Robert

1941 Letter to Dr. C. W. Park, Chairman State park Commission dated 1/17/1941. Document archived at the University of Nevada, Las Vegas Library Special Collections, Nevada State Parks Collections.

Altschul, Jeffery, and Helen Farley

Man, Models and Management: An Overview of the Archaeology of the Arizona Strip and the Management of Its Cultural Resources. Submitted to the USDA Forest Service and the USDI Bureau of Land Management. Statistical Research, Plateau Archaeology and Dames & Moore Inc.

Amsden, Charles, Avery

1937 The Lake Mohave Artifacts. In *The Archaeology of Pleistocene Lake Mohave*, by E. W. Campbell et al. Southwest Museum Papers 11:51-95. Los Angeles.

Anonymous

1937 A Narrative Report on Camp DG-22, Moapa Valley, Nevada 1937. U. S. National Archives Website Accessed February 2005. http://arcweb.archives.gov. ARC identifier 292858.

Bedwell, S. F.

1970 Prehistory and Environment of the Pluvial Fort Rock Lake Area of South Central Oregon. Ph.D. dissertation, Department of Anthropology, University of Oregon, Eugene.

1973 Fort Rock Basin: Prehistory and Environment. University of Oregon Books, Eugene.

Berry, M.S.

1974 The Evans Mound: Cultural Adaption in Southwestern Utah. Unpublished Master's thesis. Department of Anthropology, University of Utah, Salt Lake City.

Bettinger, Robert L., and Martin A. Baumhoff

1982 The Numic Spread: Great Basin Cultures in Competition. *American Antiquity* 46(3):485-503.

Bettinger, Robert L., and R. E. Taylor

1974 Suggested Revisions in Archaeological Sequences of Great Basin in Interior Southern California. *Nevada Archaeological Survey Research Papers* 5:1-26, Reno.

Blair, Lynda M.

1985 Virgin Anasazi Turquoise Extraction and Trade. Paper presented at the 1985 Arizona Nevada Academy of Sciences, Las Vegas, Nevada.

Blair, Lynda M., Jeffrey R. Wedding, and Diane L. Winslow

1999 Apex Industrial Park, Inc. Cultural Resource Investigations of 8480 Acres (Below 30% Slope), Northern Las Vegas Valley. Prepared for NECI, Inc., and Bureau of Land Management, Las Vegas District Office. Harry Reid Center for Environmental Studies, University of Nevada-Las Vegas. HRC Report No. 5-164-5, BLM Report 5-2352(P).

Blair, Lynda M. and William White

Waiting for the Prophet: A Treatment of Four Mormon Homes at St. Joseph City, Nevada. Paper presented at the 28th Annual Conference of the Nevada Archaeological Association. Reno, Nevada.

Blair, Lynda M., and Diane L. Winslow

2004 Prehistoric Turquoise Mining in the Mojave Desert Data from the Dr. Albert Mohr Collection. Prepared by Harry Reid Center for Environmental Studies, Division of Cultural Resources, University of Nevada, Las Vegas. Report submitted to the Federal Energy Regulatory Commission, Washington D.C. FERC Docket No. CP01-422-000, HRC Report No. 5-150-14(27).

Blair, Lynda M., and Megan Fuller-Murillo

1997 Rock Circles of Southern Nevada and Adjacent Portions of the Mojave Desert. Submitted to the Nevada Department of Transportation. Harry Reid Center for Environmental Studies, University of Nevada, Las Vegas. HRC Report No. 2-1-29.

Blair, Lynda M. Robinson, W. White, and K. L. R. Stoddard

1996 Mitigation at Perkins Field St. Joseph City - 26CK3672: Structures GPS 24 and GPS 25 Overton, Nevada. Submitted to the Federal Aviation Authority and Clark County Department of Aviation. Harry Reid Center for Environmental Studies, University of Nevada, Las Vegas. HRC Report No. 3-2-5.

1997 St. Joseph City: Houses GPS 15 and GPS 16 Perkins Field, Overton Nevada. Submitted to the Federal Aviation Authority and Clark County Department of Aviation. Harry Reid Center for Environmental Studies, University of Nevada, Las Vegas. HRC Report No. 3-2-5.

Brewerton, Douglas

1930 Overland with Kit Carson: An Overview of the Old Spanish Trail in '48. Coward-McCann Inc. New York, NY.

Civilian Conservation Corps

1942 Nevada camp inspection reports, 1934-1942/Civilian Conservation Corps. Microfilm on file at the University of Nevada, Las Vegas Library Special Collections.

Colton, Harold

1945 The Patayan Problem in the Colorado River Valley. *Southwestern Journal of Anthropology* 1:114-121.

Cordell, Linda S.

1984 Prehistory of the Southwest. Harcourt Brace Jovanovich, New York.

1997 Archaeology of the Southwest. Academic Press, Inc., New York.

Cox, Thomas R.

Before the Casino: James G. Scrugham, State Parks and Nevada's Quest for Tourism. *The Western Historical Quarterly*, Vol. 24(3).

Crawford, Mark, David S. Heidler, and Jeanne T. Heidler, Consulting Editors
1999 Building Hoover Dam: An Oral History of the Great Depression.
Maxwell Macmillian. Canada; New York.

D'Azevedo, Warren L. (editor)

1986 Great Basin, Handbook of North American Indians, Vol. 11. W. C. Strutevant, general editor. Smithsonian Institution, Washington D.C.

- Dalley, G. F., and D. A. McFadden
 - 1985 The Archaeology of the Red Cliffs Site. *Cultural Resource Series* 17. Bureau of Land Management, Utah.
 - 1988 The Little Man Sites: Excavations on the Virgin River Near Hurricane, Utah. Cultural Resource Series 23. Bureau of Land Management, Utah.
- Davis, E. L.
 - 1965 An Ethnography of the Kuzedika Paiute of Mono Lake, Mono County, California. *University of Utah Anthropological Papers* 75, pp. 1-55. Salt Lake City.
- Davis, Jonathon, O.
 - 1978 Quaternary Tephrochronology of the Lake Lahontan Area, Nevada and California. *Nevada Archeological Survey Research Paper* 7, Reno.
- Donnan, Christopher B.
 - A Suggested Culture Sequence for the Providence Mountains (Eastern Mojave Desert). Annual Reports of the University of California Archaeological Survey for 1963 to 1964:1-23. Los Angeles.
- Dunar, Andrew, and Dennis McBride
 - 1993 Building Hoover Dam: An Oral History of the Great Depression. Twayne Publishing, New York.
- Duval, Gary
 - 2000 The Nevada Fimography: Nearly 600 Works Made in the State, 1897 Through 2000. McFarland and Co., Inc. Jefferson, N.C.
- Elston, Robert G.
 - 1986 Prehistory of the Western Area. In *Great Basin*, edited by W. L. D'Azevedo. Handbook of North American Indians, Vol. 11, W. C. Sturevant, general editor. Smithsonian Institution, Washington, D.C.
- Euler, Robert
 - 1964 Southern Paiute Archaeology. American Antiquity 29(3):379-381.
 - 1966 Southern Paiute Ethnohistory. Glen Canyon Series 28, University of Utah Anthropological Papers 78. Salt Lake City.
 - 1972 The Paiute People. Phoenix, Arizona: Indian Tribal Series.
- Euler, Robert, and Catherine S. Fowler
 - 1973 Southern Paiute Ethnohistory. *University of Utah Anthropological Papers* 78, Salt Lake City.

Ezzo, Joseph A.

1996 A Class I Cultural Resource Survey of the Moapa and Virgin Valleys, Clark County, Nevada. *Statistical Research Technical Series* 8. Tucson.

Fleming, L. A.

1967 The Settlements on the Muddy, 1865 to 1871: "A God forsaken place". Utah Historical Society. Rockville, Utah.

Fowler, Catherine S., and Don D. Fowler

1971 Anthropology of the Numa: John Wesley Powell's Manuscripts on the Numic Peoples of Western North America, 1868-1880. Smithsonian Contributions to Archaeology 41.

Fowler, Don D., and David Madsen

1986 Prehistory of the Southeastern Area. In *Handbook of North American Indians, Great Basin,* Vol. 11. Warren d'Azevedo, editor. Smithsonian Institution, Washington, D.C.

Ganoe, John T.

1938 The Beginnings of Irrigation in the United States. *The Mississippi Valley Historical Review*. Vol. 25(1).

Geib, Phil, Helen Fairley, and Peter Bungart

1986 Archaeological Survey in the Glen Canyon National Recreation Area: Year 1 Descriptive Report, 1984-1985. National Park Service.

Gratton, Carolyn

1982 New St. Joseph, Nevada: A Re-examination of the Mormon Experience on the Muddy River. Unpublished Masters Thesis, University of Nevada, Las Vegas - Department of Anthropology.

Gratton-Aiello, Carolyn

1985 New St. Joseph, Nevada: The Muddy Mission Experience Revisited. Nevada Historical Society Quarterly. Vol. XXIX, No. 1.

Grayson, Donald K.

1993 *The Desert's Past: A Natural Prehistory of the Great Basin.* Smithsonian Institution Press, Washington, D.C.

Gross, J.A.

1977 Linguistic Tools for the Great Basin. *Publications in the Social Sciences* 12:49-70, Desert Research Institute, Reno.

Hafner, Arabell (compiler)

1967 100 Years on the Muddy. Art City Publishing Co., Springville, Utah.

Harrington, Mark Raymond

- 1927 Some Lake Bed Camp Sites in Nevada. Museum of the American Indian, Heye Foundation, *Indian Notes* 4(1)L40-47. New York.
- 1942 Black Dog Cave. Masterkey 16(5). Southwest Museum, Los Angeles.

Hatzenbuehler, Lynn

1992 Examination of the Las Vegas Valley as Mojave/Patayan Territory. Ms. on file, Community College of Southern Nevada. North Las Vegas.

Heizer, Robert F., and A.E. Treganza

1944 Mines and Quarries of the Indians of California. *California Journal of Mines and Geology* 40:291-359.

Hess, Ralph

1907 An Illustration of Legal Development - The Passing of the Doctrine of Riparian Rights. *The American Political Science Review.* Vol. 2(1).

Hester, T. R.

1973 Chronological Ordering of Great Basin Prehistory. Contributions of the University of California Archaeological Research Facility 17:55-128.

Hopkins, A. D. and K. J. Evans

1999 The First 100: Portraits of the Men and Women Who Shaped Las Vegas. Huntington Press, Las Vegas.

Hughes, R.E., and J. A. Bennyhoff

1986 Early Trade. In *Great Basin*, edited by W. L. D'Azevedo. Handbook of North American Indians, Vol. 11, W. C. Sturtevant, general editor. Smithsonian Institution, Washington, D.C.

Hunter, Milton R.

1939 The Mormons and the Colorado River. *The American Historical Review*, Vol. 44(3): 549-555.

Inter-Tribal Council of Nevada

1976 Nuwuvi: A Southern Paiute History. Inter-Tribal Council of Nevada. University of Utah Printing Service, Salt Lake City.

Ives, Joseph C.

1861 Report upon the Colorado River of the West. Government Printing Office. Washington D.C.

Jackson, Donald and Mary Lee Spence

1970 The Expedition of John Charles Fremont: Volume I Travels from 1838 to 1844. University of Illinois Press. Chicago, IL.

- James, Ronald M.
 - 2003 A Guidebook to Nevada's Historical Markers. Nevada State Historic Preservation Office, Department of Cultural Affairs.
- James, S. R.
 - 1986 What Mean These Sherds? A Functional Approach to Fremont Ceramics in the Western Periphery. In *Pottery of the Great Basin and Adjacent Areas*, edited by S. Griset, pp. 107-118. Anthropological Papers 111. University of Utah, Salt Lake City.
- Jenkins, Denny L.
 - 1981 Cliff's Edge: A Pueblo I Site on the Lower Virgin River. Unpublished Master's thesis, Department of Anthropology, University of Nevada, Las Vegas.
- Jennings, J.D.
 - 1966 Glen Canyon: A Summary. Glen Canyon Series 31, *University of Utah Anthropological Papers* 81. Salt Lake City.
 - 1986 Prehistory: Introduction. In *Great Basin*, edited by W. L. D' Azevedo. Handbook of North American Indians, Vol. 11, Pp. 113-119. W. C. Strutevant, general editor. Smithsonian Institution, Washington D.C.
- Jones, J. C.
 - 1920 Part II. Gypsum Deposits: Nevada. In *Gypsum Deposits of the United States*. By R. W. Stone and Others. United States Geological Survey Bulletin 697. Government Printing Office. Washington, D.C.
- Jones, F. L. And J. F. Cahlan
 - 1975 Water: A History of Las Vegas, Volumes 1 & 2. Las Vegas Valley Water District, Las Vegas, Nevada.
- Judd, N.M.
 - 1926 Archaeological Observations North of the Rio Grande. *Bureau of American Ethnology Bulletin* 82. U.S. Government Printing Office, Washington, D.C.
- Kelly, Isabel
 - 1932-1933 Unpublished Field notes (Ethnographic) from the Southern Paiute and the Chemehuevi. Manuscript on file University Archives, Bancroft Library, University of California, Berkeley.
 - 1934 Southern Paiute Bands. American Anthropologist 36(4):548-560.

Knack, Martha C.

1973-1982

[Fieldnotes from Approximately 18 Months' Fieldwork among the Southern Paiute of Utah; 2 Months in the Las Vegas Urban Indian Community, Nevada; and 1 Month among the Death Valley Shoshones, California, and the Moapa Southern Paiute, Nevada] (Manuscripts in possession of author.)

Knight & Leavitt Associates, Inc.

1993 Cultural Resource Inventory of a 2200-Acre Parcel Near Apex, Clark County, Nevada. For Silver State Disposal Service, Inc. And Bureau of Land Management. BLM Report No. 5-2231-(P).

Kroeber, Alfred

1925 The Mohave. In *Handbook of the Indians of California*. Bureau of Ethnology Bulletin 78. Washington, D.C.

Lamb, S. M.

1958 Linguistic Prehistory in the Great Basin. *International Journal of American Linguistics* 24(2):95-100.

Larson, Daniel

- 1978 A Preliminary Report on the Excavations at Black Dog Mesa, Clark County, Nevada. Harry Reid Center for Environmental Studies, University of Nevada, Las Vegas.
- 1981 A Study of the Settlement Patterns of Southern Nevada as Reflected by the Archaeological Records. Western Anasazi Reports 3(1). Cedar City, Utah.

Larson, D., and J. Michaelsen

Impacts of Climatic Variability and Population Growth on the Virgin Branch Anasazi Cultural Developments. *American Antiquity* 55(2):227-249.

Las Vegas Age (Newspaper) [LVA]

1905-1924 Las Vegas, Nevada. Various newspaper articles from various issues as referenced. Microfilm and electronic archives on file at Lied Library, University of Nevada, Las Vegas.

Las Vegas Review Journal (Newspaper) [LVRJ]

1949-2005 Las Vegas, Nevada. Various newspaper articles from various issues as referenced. Microfilm and electronic archives on file at Lied Library, University of Nevada, Las Vegas.

Leonard, N.N. and C.E. Drover

1980 Prehistoric Turquoise Mining in the Holloran Springs District, San Bernardino County, California. *Journal of Great Basin Anthropology* 2(2):245-256.

Lincoln, Francis Church

1923 *Mining Districts and Mineral Resources of Nevada*. Nevada Newsletter Publishing Company, Reno.

Lincoln County Record (Newspaper) [LCR]

1900-1905 Pioche, Nevada. Various newspaper articles from various issues as referenced. Microfilm and electronic archives on file at Lied Library, University of Nevada, Las Vegas.

Lindsay, A.J., Richard Ambler, Mary Anne Stein, and Philip Hobler

Survey and Excavations North and East of the Navajo Mountain, Utah, 1959-1962. Glen Canyon Series 8, *Museum of Northern Arizona Bulletin* 45. Flagstaff.

Longwell, C. R., E. H. Pampeyan, B. Bowyer, and R. J. Roberts

1965 Geology and Mineral Deposits of Clark County, Nevada. *Nevada Bureau of Mines and Geology Bulletin* 62. University of Nevada, McKay School of Mines, Reno.

Los Angeles Times (Newspaper) [LAT]

1881-2005 Las Vegas, Nevada. Various newspaper articles from various issues as referenced. Microfilm and electronic archives on file at Lied Library, University of Nevada, Las Vegas.

Lyman, Edward Leo

- 1991 From the City of Angles to the City of Saints: The Struggle to Build a Railroad from Las Angeles to Salt Lake City. In *California History* Vol. LXX(1): Spring.
- 1999 The Arrowhead Trails Highway: Southern Nevada's First Automobile Link to the Outside World. *Nevada Historical Society Quarterly* 42(4):256-278. Reno.

Lyneis, Margaret

- 1982 Prehistory in the Southern Great Basin. In Man and the Environment in the Great Basin, edited by David B. Madsen and James F. O'Connell. Society for American Archaeology Papers 2:172-185.
- 1986 A Spatial Analysis of Anasazi Architecture, A.D. 950-1150, Moapa Valley, Nevada. *Kiva* 52:53-74.

- 1992 The Main Ridge Community at Lost City, Virgin Anasazi Architecture, Ceramics, and Burials. *University of Utah Anthropological Papers* 117. Salt Lake City.
- 1995 The Virgin Anasazi, Far Western Puebloans. *Journal of World Prehistory* 9:199-241.

Lyneis, Margaret M, J.C. McCarty, and T. Shepperson

1978 Archaeological Element, Historic Preservation Assessment and Planning Process, City of Las Vegas. Prepared for City of Las Vegas.

Lyneis. Margaret M., Mary K. Rusco, and Keith M. Myhrer

1989 Investigations at Adam 2 (26CK2059): A Mesa House Phase Site in Moapa Valley, Nevada. *Nevada State Museum Anthropological Papers* 22. Carson City.

Madsen, David

1975 Dating Paiute-Shoshone Expansion in the Great Basin. *American Antiquity* 40(1):82-85.

Madsen, David B., and David Rhode (editors)

1994 Across the West: Human Population Movement and the Expansion of the Numa. Salt Lake City: University of Utah Press.

McBride, Terri and Stanton Rolf

2001 National Register of Historic Places Nomination Form: Old Spanish Trail/Mormon Road Historic District 26CK3848. On file at the Southern Nevada Archaeological Archive, Harry Reid Center for Environmental Studies, University of Nevada, Las Vegas.

McCarty, Richard L.

1981 Sandy Town, A Mormon Confrontation with the Mojave Desert.
Unpublished Masters Thesis. University of Nevada, Las Vegas Department of Anthropology.

McClellan, Carole, David A. Phillips and Mike Belshaw

1980 The Archaeology of Lake Mead Recreation Area. Publications in Anthropology No. 9. Western Archaeological Center, USDI National Park Service, Tucson.

McClintock, James H.

1921 Mormon Settlement in Arizona; A Record of Peaceful Conquest of the Desert. Phoenix, Arizona.

McFadden, D.A.

1994 Virgin Anasazi Settlement on the Grand Staircase. Paper presented at the Western Anasazi Symposium, Utah Professional Archaeological Council, Cedar City, March 13, 1993 (revised).

McGuire, Thomas

1983 Walapai. In *Handbook of North American Indians, Southwest*, Vol. 10. Alfonso Ortiz, editor. Smithsonian Institution, Washington, D.C.

McGuire, K.R., A. P. Garfinkel, and Mark E. Basgall

Archaeological Investigations in the El Paso Mountains of the Western Mojave Desert: The Bickel and Last Chance Sites (CA-Ker-250 and 261).
 Report prepared by Far Western Anthropological Research Group, Inc., for U.S. Bureau of Land Management, Riverside, California.

McGuire, Randall H., and Michael B. Schiffer

1982 Hohokam and Patayan Prehistory of Southwestern Arizona. Academic Press, Inc., New York.

McVickar, J.L.

1989 Summary of Stabilization. In Tipps, B.L., Cultural Resource Investigations Near Kanab, Utah: Excavation and Structural Stabilization at Cottonwood Canyon Cliff Dwelling, Pp. 178-190. Cultural Resources Report 421-8821. Submitted to the Bureau of Land Management Kanab Resource Area Office by P-III Associates, Salt Lake City, Utah.

Miller, Thomas W.

1971 The Nevada State Parks System. *Nevada Historical Society Quarterly* 14 (Summer):61-69. Reno.

Miranda, M. L.

1997 A History of Hispanics in Southern Nevada. University of Nevada Press, Reno.

Morrissey, R. R.

1968 Turquoise Deposits of Nevada. Nevada Bureau of Mines and Geology, Report 17. Mackay School of Mines, University of Nevada, Reno.

Myhrer, Keith M.

1986 Evidence for an Increasing Dependence on Agriculture During Virgin Anasazi Occupation in the Moapa Valley. Unpublished Masters. Thesis, Department of Anthropology, University of Nevada, Las Vegas.

1989 Basketmaker and Puebloan Occupation at the Steve Perkins Site, Moapa Valley, Southern Nevada. Manuscript on file, United States Bureau of Land Management, Las Vegas District Office, Nevada.

Myhrer, Keith M., and Margaret M. Lyneis

1985 The Bovine Bluff Site: An Early Puebloan Site in the Upper Moapa Valley. Technical Report 15, Contributions to the Study of Cultural Resources, Bureau of Land Management, Nevada.

Myrick, David

1992 Railroads of Nevada and Eastern California. Volume II The Southern Roads. University of Nevada Press, Reno.

National Park Service

- 1983 Archaeology and Historic Preservation; Secretary of Interior's Standards and Guidelines. *Federal Register* 48(190):44716-44740.
- 1991 National Historic Trail Feasibility Study and Environmental Assessment. Old Spanish Trail, New Mexico, Colorado, Utah, Arizona, Nevada, California. Denver.

New York Times (Newspaper0 [NYT]

1851-2005 New York, New York. Various newspaper articles from various issues as referenced. Microfilm and electronic archives on file at Lied Library, University of Nevada, Las Vegas.

NNHP (Nevada Natural Heritage Program)

2009 17 March 2009 Nevada Natural Heritage Program report to Desert WalkAbouts, Inc. NV Nat Hert. Prog. Carson City.

Nusbaum, J.L.

1922 A Basket-Maker Cave in Kane County, Utah. *Indian Notes and Monographs* 29. Museum of the American Indian, Heye Foundation, New York.

Olson, Pat

- 1984 Moapa Valley Historic Properties Survey. Prepared for State of Nevada, Division of Historic Preservation and Archaeology. Lost City Museum of Archaeology, Moapa Valley Historical Association. HRC Report No. A-236.
- 1986 Historical Archaeology in a Rural Southern Nevada Community. Lost City Museum, Overton, Nevada.

Palmer, William R.

- 1933 Paiute Indian Homelands. *Utah Historical Society Quarterly* 6(3):88-102. Salt Lake City.
- 1946 Pahute Indian Legends. Salt Lake City: Deseret Book Company.

Papke, K. G.

1987 Gypsum Deposits in Nevada. Nevada Bureau of Mines and Geology Bulletin 103:26.

Pippin, Lonnie, C.

1986 Limited Test Excavations at Selected Archaeological Sites in the NNWSI Yucca Mountain Project Area, Southern Nye County, Nevada. Desert Research Institute, Quaternary Sciences Center, Technical Report No. 40, Reno.

Pogue, J.E.

1915 The Turquoise: A Study of Its History, Mineralogy, Geology, Ethnology, Archaeology, Mythology, Folklore, and Technology. Third Memoir Series 12(2):3-162. National Academy of Sciences, Washington, D.C. (Reprinted 1971, Rio Grande Press, Glorieta, New Mexico).

Powell, John Wesley

1983 Catalogue of Indian Collections Deposited in the Smithsonian Institution. Manuscript, Accession No. 2357, Department of Anthropology, Smithsonian Institution, Washington, D.C.

Rafferty, Kevin

1984 On Common Ground: Las Vegas as a Cultural Frontier in Prehistory.
Division of Environmental Assessment, Harry Reid Center for
Environmental Studies, University of Nevada, Las Vegas.

1989 Virgin Anasazi Sociopolitical Organization, A.D. 1 to 1150. In *The Sociopolitical Structure of Prehistoric Southwestern Societies*, Upham, S., Lightfoot, K., and Jewett, R. (editors) West View Press, Boulder, Colorado, pp. 557-580.

Rafferty, Kevin, and Lynda M. Blair

1984 Billy Goat Peak: An Investigation and Reinterpretaiton of Virgin Anasazi and Paiute Prehisotry and Ethnohistory. Division of Anthropological Studies, Environmental Research Center, University of Nevada, Las Vegas. HRC Report No. 2-5-9.

Rector, Carol H., James D. Swenson, and Philip I. Wilke

1979 Archaeological Studies at Oro Grande, Mojave Desert, California. Report submitted to Victor Valley Wastewater Reclamation Authority, Victorville, California.

Rogers, Malcolm

1929 Report of Archaeology and Archaeological Resources of the Amargosa-Mojave Basin Planning Units. In A Cultural Resources Overview for the Amargosa-Mojave Basin Planning Units. 1945 An Outline of Yuman Prehistory. *Southwestern Journal of Anthropology* 1:167-198.

Rowe, Susanne J. And Terri McBride

2002 Cultural Resources Overview: The Old Spanish Trail/Mormon Road
Through Southern Nevada. A document prepared by the Bureau of Land
Management and the Nevada State Historic Preservation Office.

Ruby, J.M.

1970 Culture Contact Between Aboriginal Southern California and the Southwest. Unpublished Ph.D. dissertation, Department of Anthropology, University of California, Los Angeles.

San Bernardino Sun Telegram (Newspaper) [SBST]

1953 History in the Making. Supplement to the daily edition for August 23, 1953.

Schroeder, A. H.

- 1955 Archaeology of Zion Park. *University of Utah Anthropological Papers* 22. Salt Lake City.
- 1975 The Hohokam, Sinagua, and the Hakataya. Occasional Paper No. 3. IVC. Museum Society Publication, El Centro.
- 1979 Prehistory: Hakataya. In *Southwest*, edited by A. Ortiz. Handbook of North American Indians, Vol. 9, Pp. 100-107. Smithsonian Institution, Washington D.C.

Self, William

1980 The Archaeology of Lowe Rockshelter: A Contribution to the Prehistory of the Western Great Basin. Unpublished Master's thesis. Department of Anthropology, University of Nevada, Reno.

Seymour, Deni and Kay Simpson

1982 National Register of Historic Places Nomination Form: Salt Cove Salt Mine 26CK6. On file at Southern Nevada Archaeological Archive, Harry Reid Center for Environmental Studies, University of Nevada, Las Vegas.

Seymour, Gregory R.

1997 A Reevaluation of Lower Colorado Buff Ware Ceramics: Redefining the Patayan in Southern Nevada. Unpublished MA Thesis, Department of Anthropology, University of Nevada, Las Vegas.

Shamberger, Hugh A.

1940 Report on the Muddy River. Deputy State Engineer, State of Nevada. Manuscript archived at the University of Nevada, Reno Library Special Collections.

Signor, John

1988 The Los Angeles and Salt Lake Railroad Company: Union Pacific's Historic Salt Lake Route. Golden West Books, San Marino, California.

Shutler, Richard

1961 Lost City, Pueblo Grande de Nevada. *Anthropological Papers* 5. Nevada State Museum, Carson City.

State Historic Preservation Office (SHPO)

2003 SHPO Review and Comments with Additional Comments by Renee Kolvet and Attachments. Letter dated April 10, 2003. Carson City, Nevada.

Sterner, Matthew A., and J. A. Ezzo

Religion, Ranching, and Railroads: The History of the Muddy and Virgin River Valleys. In A Class I Cultural Resources Survey of the Moapa and Virgin Valleys, Clark County, Nevada. By Joseph A. Ezzo. Statistical Research Technical Series 58. Statistical Research, Inc. Tucson.

Steward, Julian H.

- 1933 Ethnography of the Owens Valley Paiute. *University of California Publications in American Archaeology and Ethnology* 33(3):233-350.
- 1936 Myths of the Owens Valley Paiute. *University of California Publications in American Archaeology and Ethnology* 34(5):355-440. Berkeley.
- 1938 Basin-Plateau Aboriginal Sociopolitical Groups. *Bureau of American Ethnology Bulletin* 120. Washington.

Stewart, Omer C.

1945 Culture Element Distributions: XIV Northern Paiute. University of California Anthropological Records 4(3):361-446.

Stewart, Kenneth

1982 Mohave. In *Handbook of North American Indians, Southwest*, Vol. 10. Alfonso Ortiz, editor. Smithsonian Institution, Washington, D.C.

Stone, R. W., and Others

1920 Gypsum Deposits of the United States. United States Geological Survey Bulletin 697. Government Printing Office. Washington, D.C.

Susia, Margaret L.

1963 Tule Spring Archaeological Surface Survey. *Nevada State Museum Anthropological Papers* 12. Carson City.

Sutton, Mark Q.

1981 Archaeology of the Antelope Valley, Western Mojave Desert, California. Manuscript in author's possession.

Sutton Mark Q., and David Rhode

1994 Background to the Numic Problem. In Across the West, Human Population Movement and the Expansion of the Numa, edited by David B. Madsen and David Rhode, pp. 6-15. University of Utah Press, Salt Lake City.

Taylor, P. A. M., and L. J. Arrington

1958 Religion and Planning in the Far West: The First Generation of Mormons in Utah. *The Economic History Review, New Series*, 11(1).

Thomas, David H., and R.L. Bettinger

1976 Prehistoric Pinyon Ecotone Settlements of the Upper Reese River Valley, Central Nevada. *Anthropological Papers* 53d(3):236-366. American Museum of Natural History, New York.

Tingley, Joseph V.

1992 Mining Districts of Nevada. *Nevada Bureau of Mines and Geology, Report* 47. University of Nevada, Reno, Mackay School of Mines.

Tipps, B.L.

1989 Cultural Resource Investigations Near Kanab, Utah: Excavation and Structural Stabilization at Cottonwood Canyon Cliff Dwelling. P-III Associates, Salt Lake City, Report No. 421-1-8821.

Tuohy, Donald R.

1973 A Comparative Study of Late Paleo-Indina Manifestations in the Western Great Basin. In A Collection of papers on Great Basin Archaeology. Robert Elston, editor. *Nevada Archaeological Survey Research Papers* 5:90-116. Reno.

United States Census

1870 Compendium of the Ninth Census of the United States. U.S. Government Printing Office. Washington, D.C.

Vanderburg, William O.

1937 Reconnaissance of Mining Districts in Clark County, Nevada. U.S. Department of the Interior, Bureau of Mines, Washington D.C.

Walker, Francis

1899 Review of *Irrigation in Utah*. By Charles Hillman Burroughs. Baltimore, Johns Hopkins Press, 1898. *Political Science Quarterly*, 14(1).

Wallace, William J.

1958 Archaeological Investigations in Death Valley National Monument, 1952-1957. In *Current Views on Great Basin Archaeology*. University of California Archaeological Survey Reports 42:7-22. Berkeley.

- 1962 Prehistoric Cultural Development in the Southern California Deserts. American Antiquity 28(2):172-180.
- 1977 Death Valley National Monument's Prehistoric Past: An Archaeological Overview. (Report on file, Western Archaeological Center, National Park Service, Tucson).

Wallace, W.J. and E.S. Taylor

1959 A Preceramic Site at Saratoga Springs, Death Valley National Monument, California. *Contributions to California Archaeology* 3(2):1-13, Los Angeles.

Walling, B.A., R.A. Thompson, G.F. Dalley, and P. Weder

1986 Excavations at Quail Creek. *Cultural Resource Series* 20. Bureau of Land Management, Utah.

Warren, Claude, N

- 1967 The San Dieguito Complex: A Review and Hypothesis. *American Antiquity* 32:168-185.
- 1980 The Archaeology and Archaeological Resources of the Amargosa-Mojave Basin Planning Units. In *A Cultural Resources Overview for the Amargosa-Mojave Basin Planning Units*, edited by C. N. Warren, M. Knack, and E. T. Warren. Pp. 2-134. Unpublished report submitted to the Bureau of Land Management, Desert Planning Staff, Riverside, California.
- Mesquite and Subsistence in the Eastern Mojave Desert. Paper presented at the XLIth Annual Meeting of the Society for American Archaeology, San Diego, California.

Warren, Claude N., and Robert Crabtree

1986 Prehistory of the Southwestern Area. In *Handbook of North American Indians*, Vol. 11: Great Basin, edited by Warren D'Azevedo, pp. 183-193. Smithsonian Institution, Washington, D.C.

Warren, Claude, Kathleen Bergin, David Ferraro, and Kathryne Olsen

1978 Archaeological Excavations at the Valley of Fire. Archaeological Research Center, Museum of Natural History, University of Nevada, Las Vegas.

Warren, Elizabeth von-Till

1974 Armijo's Trace Revisited: A New Interpretation of the Impact of the Antonio Armijo Route of 1829-1830 n the Development off the Old Spanish Trail. Unpublished Masters Thesis, Department of Anthropology, University of Nevada-Las Vegas.

Waters, Michael

1981 The Lowland Patayan Ceramic Tradition. In *Hohokam and Patayan:*Prehistory of Southwestern Arizona. Randall H. McGuire and Michael B. Schiffer, editors. Academic Press, New York.

Weaver, Steve

1994 DRAFT *History of the Nevada State Park System*. Manuscript in possession of author.

Weber, Sherryl L.

1995 A Garden in the Desert?: A Regional Study of Ranching and Farming in Southern Nevada, 1870-1930. Unpublished Masters Thesis, Department of History, University of Nevada, Las Vegas.

West, C. W.

1940 Letter to Robert A. Allen, Ex Officio Superintendent of State Parks, dated 12/28/1940. Document archived at the University of Nevada, Las Vegas Library Special Collections, Nevada State Parks Collection.

Wheat, Margaret M.

1967 Survival Arts of the Primitive Paiutes. University of Nevada Press, Reno.

Wheeler, Sidney M.

1943 Letter to State Highway Engineer, Robert Allen dated July 2, 1943. Document archived at the University of Nevada, Las Vegas Library Special Collections, Nevada State Parks Collection.

White, William G.

- 1990 West Point: A Look at the Past Through Window Glass. Unpublished Masters Thesis, Department of Anthropology, University of Nevada, Las Vegas.
- 2001 Archaeological Investigations for the Apex Land Exchange, Clark County, Nevada, Volume II Historic Sites. Prepared for Bureau of Land Management Las Vegas District Office. Harry Reid Center for Environmental Studies, University of Nevada-Las Vegas, Nevada. BLM Report No. 5-2377(P), HRC Report No. 5-164-13.

2003 The Civilian Conservation Corps in Clark County, Nevada: An Historical Overview and Context. Harry Reid Center for Environmental Studies, University of Nevada, Las Vegas.

White, William G. and Lynda M. Blair

2001 A Cultural Resource Investigation for the Logandale ATV Excursion Trail, Clark County, Nevada. Prepared for Bureau of Land Management Las Vegas District Office. Harry Reid Center for Environmental Studies, University of Nevada-Las Vegas, Nevada. BLM Report No. 5-2405(P), HRC Report No. 1-1-42.

Winslow, Diane L.

2003 Mitigation Black Dog Mesa Archaeological Complex (26CK5686/BLM 53-7216) Volume I - History and Project Overview. Prepared for Bureau of Land Management Las Vegas District Office and Nevada Power Company. Harry Reid Center for Environmental Studies, Cultural Resources Program, University of Nevada-Las Vegas. BLM Report No. 5-2430(2), HRC Report No. 5-4-26(1).

2003a Mitigation Black Dog Mesa Archaeological Complex (26CK5686/BLM 53-7216) Volume II - Black Dog Cave. Prepared for Bureau of Land Management Las Vegas District Office and Nevada Power Company. Harry Reid Center for Environmental Studies, Cultural Resources Program, University of Nevada-Las Vegas. BLM Report No. 5-2430(2), HRC Report No. 5-4-26(2).

In Press

Mitigation Black Dog Mesa Archaeological Complex (26CK5686/BLM 53-7216) Volume III - Pithouse Excavations, Locus 4. Prepared for Bureau of Land Management Las Vegas District Office and Nevada Power Company. Harry Reid Center for Environmental Studies, Cultural Resources Program, University of Nevada-Las Vegas. BLM Report No. 5-2430(3), HRC Report No. 5-4-26(3).

Winslow, Diane L., and Jeffrey R. Wedding

A Class III Cultural Resource Inventory for the Las Vegas Four Wheelers
- Hump and Bump Off-Road Event Logandale Trails ATV System, Clark
County, Nevada. Prepared for Bureau of Land Management, Las Vegas
District Office. Harry Reid Center for Environmental Studies, University
of Nevada, Las Vegas. BLM Report No. 5-2504(P), HRC Report No. 1-145.

Young, D. A., and R. L. Bettinger

1992 The Numic Spread: A Computer Simulation. *American Antiquity* 57(1):85-98.